

Victoria Government Gazette

By Authority of Victorian Government Printer

No. G 35 Thursday 1 September 2016

www.gazette.vic.gov.au

TAB	LE OF F	PROVISIONS	
Private Advertisements		Sales by the Sheriff	
Estates of Deceased Persons		Steven Thomas Genders	2129
Arthur J. Dines & Co.	2124	Nicholas Telehus	2129
BJT Legal Pty Ltd	2124	Government and Outer Budget Sector	
Basile & Co. Pty Ltd	2124	Agencies Notices	2130
De Marco Lawyers	2124	Late Notices	2172
Dwyer Mahon & Robertson	2124	City of Greater Bendigo –	21/2
E. P. Johnson and Davies	2125	Amendment C224	
Estate Lawyers Melbourne	2125	Obtainables	2174
Fletcher Clarendon Pty Ltd	2125	Obtainables	21/4
Hartleys Lawyers	2125		
Hunt & Hunt	2125		
Leonard & Associates	2125		
McCluskys Lawyers	2126		
Madgwicks Lawyers	2126		
Moores	2126		
Ogge & Lee	2126		
Perpetual Legal Services Pty Ltd	2126		
Peter Gardiner	2127		
Pietrzak Solicitors	2127		
SLM Law	2127		
Sandhurst Trustees Limited	2127		
Septimus Jones & Lee	2128		
Riordans Lawyers	2128		
Taits Legal	2128		
Taylor & Whitty	2128		
Tragear & Harris Lawyers	2128		
Williams & Lay Lawyers	2129		

Advertisers Please Note

As from 1 September 2016

The last Special Gazette was No. 275 dated 31 August 2016. The last Periodical Gazette was No. 1 dated 18 May 2016.

How To Submit Copy

- See our webpage www.gazette.vic.gov.au
- or contact our office on 8523 4601 between 8.30 am and 5.30 pm Monday to Friday

2016 AFL GRAND FINAL PUBLIC HOLIDAY **Grand Final Friday**

The Friday before the Australian Football League (AFL) Grand Final was declared a public holiday and published in Special Gazette S229 dated 19 August 2015. The 2016 public holiday will fall on Friday 30 September 2016.

Please Note: this office will be closed on Friday 30 September 2016.

The Victoria Government Gazette (General) for GRAND FINAL FRIDAY week (G40/16) will be published on Thursday 6 October 2016.

Copy deadlines:

Private Advertisements 9.30 am on Monday 3 October 2016

Government and Outer

Budget Sector Agencies Notices 9.30 am on Tuesday 4 October 2016

Office Hours:

The Victoria Government Gazette Office is open normal office hours during that week, i.e. 8.30 am to 5.30 pm Monday to Thursday, excluding the public holiday.

Where urgent gazettal is required after hours, arrangements should be made with the Government Gazette Officer on 0419 327 321.

> JENNY NOAKES Government Gazette Officer

PRIVATE ADVERTISEMENTS

LENA STATOS, late of 7 Civic Drive, Epping, in the State of Victoria, pensioner, deceased.

Creditors, next-of-kin and others having claims in respect of the estate of the deceased, who died on 18 May 2016, are required by the executrix, Mary Statos, care of Arthur J. Dines & Co., solicitors, 2 Enterprise Drive, Bundoora, in the said State, to send particulars to her by 31 October 2016, after which date the executrix may convey or distribute the assets, having regards only to claims to which she has notice.

Dated 1 September 2016

ARTHUR J. DINES & CO., solicitors, 2 Enterprise Drive, Bundoora 3083.

RONALD AUSTIN MULKEARNS, late of 56 Banool Road, Fairhaven, Victoria, retired, deceased.

Creditors, next-of-kin and others having claims in respect of the estate of the deceased, who died on 4 April 2016, are required by the trustees, Adrian McInerney and Luke Austin Mulkearns, to send particulars to them, care of BJT Legal of 38 Lydiard Street South, Ballarat, Victoria 3350, by 1 November 2016, at which date the trustees may convey or distribute the assets, having regard only to the claims of which they then have notice.

BJT LEGAL PTY LTD, solicitors, 38 Lydiard Street South, Ballarat 3350.

MARGARET ARNOLDT, late of 72 Wyndham Street, Kerang, Victoria 3579, retired nurse, deceased.

Creditors, next-of-kin and others having claims in respect of the estate of the abovenamed deceased, who died on 17 April 2016, are required by the executor for Grant of Administration, Elizabeth English, to send particulars of such claims to her, in care of the undermentioned solicitors, by 31 October 2016, after which date they will distribute the estate, having regard only to the claims of which they then have notice.

Dated 22 August 2016

BASILE & CO. PTY LTD, legal practitioners, consultants and conveyancers (VIC and NSW), 46 Wellington Street, Kerang, Victoria 3579.

Re: JOHN WILLIAM COLLINS, late of 26 Stonehaven Drive, Thomastown, Victoria, cleaner, deceased.

Creditors, next-of-kin and others having claims in respect of the estate of the deceased, who died on 12 June 2016, are required by the trustee, Shawn John Collins, to send particulars to the trustee, care of the undermentioned solicitors, within 60 days from the publication hereof, after which date the trustee may convey or distribute the assets, having regard only to the claims of which the trustee has notice.

DE MARCO LAWYERS, 794A Pascoe Vale Road, Glenroy 3046.

Re: Estate of ALICE MARGARET ROBINS.

Creditors, next-of-kin and others having claims in respect of the estate of ALICE MARGARET ROBINS, late of Bupa Aged Care, 208 Holdsworth Road, Bendigo, in the State of Victoria, widow, deceased, who died on 16 June 2016, are to send particulars of their claim to the executor, care of the undermentioned legal practitioners, by 16 November 2016, after which the executor will distribute the assets, having regard only to the claims of which he then has notice.

DYWER MAHON & ROBERTSON, legal practitioners, Beveridge Dome, 194–208 Beveridge Street, Swan Hill 3585.

Re: Estate of ROY JAMES WEIR, deceased.

Creditors, next-of-kin or others having claims in respect of the estate of ROY JAMES WEIR, formerly of 1 Taverner Street, Berriwillock but late of 2 Anderson Avenue, Berriwillock in the State of Victoria, retired farmer, deceased, who died on 14 April 2016, are to send particulars of their claim to the executor, care of the undermentioned legal practitioners, by 1 November 2016, after which the executor will distribute the assets, having regard only to the claims of which they then have notice.

DWYER MAHON & ROBERTSON, legal practitioners, Beveridge Dome, 194–208 Beveridge Street, Swan Hill 3585.

Re: Estate of PATRICIA COSH, deceased.

Creditors, next-of-kin or others having claims in respect of the estate of PATRICIA COSH, late of Peninsula Aged Care, 2 Booker Avenue, Mornington, Victoria, physiotherapist, deceased, who died on 14 May 2016, are to send particulars of their claims to the executors, care of the undermentioned solicitors, by 7 November 2016, after which date the executors will distribute the assets, having regard only to the claims of which they then have notice.

E. P. JOHNSON AND DAVIES, 52 Collins Street, Melbourne 3000.

Re: SHEILAH MARIE HAMILTON, late of 28 Lambeth Avenue, Armadale, Victoria.

Creditors, next-of-kin and others having claims in respect of the estate of the deceased, who died on 10 May 2016, are required to send particulars of their claims to the executor, care of Ground Floor, 411 Collins Street, Melbourne, Victoria 3000, by 1 November 2016, after which date the executor may convey or distribute the assets, having regard only to the claims of which he may then have notice.

ESTATE LAWYERS MELBOURNE, Ground Floor, 411 Collins Street, Melbourne 3000.

Re: ANDREW JOHN CHURCHYARD, deceased.

Creditors, next-of-kin and others having claims in respect of the estate of the deceased, who died on 18 July 2016, are required by the executors, Linda Margaret Churchyard (in the Will called Linda Margaret Morgan) and Meredith Anne Churchyard (in the Will called Meredith Anne Wilks), to send particulars to them, care of the undermentioned solicitors, by a date not later than 60 days from the date of publication hereof, after which date the executors may convey or distribute the assets, having regard only to the claims of which they then have notice.

FLETCHER CLARENDON PTY LTD, Level 3, 1 Palmerston Crescent, South Melbourne 3205. Re: LOJZO TANKOVICH, also known as Lou Tankovich, late of 22 Lurg Avenue, Sunshine North, Victoria, landscaper, deceased.

Creditors, next-of-kin and all others having claims in respect of the estate of the said deceased, who died on 24 May 2015, are required by Sally Marija Vineeth, in the Will called Sally Marija Tankovich, the executor of the estate of the deceased, to send particulars of their claims to the said executor, care of the undermentioned legal practitioners, within two months from the date of publication of this notice, after which date the executor may convey or distribute the assets, having regard only to the claims of which she then has notice.

HARTLEYS LAWYERS, 461 Ballarat Road (PO Box 227), Sunshine, Victoria 3020.

Trustee Act 1958

SECTION 33 NOTICE

Notice to Claimants

JUDITH ANNE SHARMA, late of Monash Gardens Aged Care, 355 Wellington Road, Mulgrave, Victoria, deceased.

Creditors, next-of-kin and others having claims in respect of the estate of the deceased, who died on 8 January 2016, are required by Equity Trustees Limited of Level 2, 575 Bourke Street, Melbourne, Victoria, the executor of the estate of the deceased, to send particulars of their claims to it, care of the undermentioned solicitor, by 1 November 2016, after which date the executor may convey or distribute the assets, having regard only to the claims of which it then has notice.

HUNT & HUNT, Level 26, 385 Bourke Street, Melbourne, Victoria 3000. Ref.: 9611930

Re: MARIE JOAN FARVIS, late of 1 Emery Court, Altona, Victoria 3018, deceased.

Creditors, next-of-kin and others having claims in respect of the estate of the deceased, who died on 6 March 2016, are required to send particulars of their claim to the administrator,

care of the undersigned lawyers, by 1 November 2016, after which date the administrator may convey or distribute the assets, having regard only to the claims of which they then have notice.

LEONARD & ASSOCIATES, lawyers, Level 1, 82 Thompson Avenue, Cowes, Victoria 3922.

ARTHUR REGINALD PALFRAMAN, late of CaSPA Care of 203 Napier Street, South Melbourne, Victoria, retired, deceased.

Creditors, next-of-kin and others having claims in respect of the estate of the deceased, who died on 7 July 2016, are required by the executors to send particulars of their claims to the undermentioned lawyers by 31 October 2016, after which date the executors may convey or distribute the estate, having regard only to the claims of which they have notice.

McCLUSKYS LAWYERS, 111 Bay Street, Port Melbourne, Victoria 3207.

HENRY GRANT HAMMOND, late of Unit 48, 190 Albert Street, East Melbourne, Victoria, medical specialist, deceased.

Creditors, next-of-kin and others having claims in respect of the estate of the abovenamed deceased, who died on 5 April 2016, are required by the executors, Peter Grant Hammond and Timothy Grant Hammond, to send particulars to them, care of the undermentioned solicitors, within two months of the date of publication, after which date the executors may convey or distribute the assets, having regard only to the claims of which they then have notice.

MADGWICKS LAWYERS, Level 33, 140 William Street, Melbourne, Victoria 3000.

Re: EVELYN ISOBEL RUSSELL, deceased.

Creditors, next-of-kin and others having claims in respect of the estate of the deceased, who died on 31 May 2016, are required by the personal representative, Maree Frances Jones, care of 9 Prospect Street, Box Hill, Victoria, to send particulars to the personal representative, care of Moores, lawyers, 9 Prospect Street, Box

Hill, Victoria, by 3 November 2016, after which date the personal representative may convey or distribute the assets, having regard only to the claims of which the personal representative has notice.

MOORES, lawyers, 9 Prospect Street, Box Hill, Victoria 3128.

Re: JOHN CHRISTOPHER BROWN, deceased.

Creditors, next-of-kin and others having claims in respect of the estate of JOHN CHRISTOPHER BROWN, late of 57/49 Union Street, Windsor, Victoria, retired forklift driver and furniture removalist, deceased, who died on 28 September 2015, are required to send particulars of their claims to the executor, Jerry Chee Wee Lee, care of the undermentioned solicitors, by 15 November 2016, after which date he will convey or distribute the assets, having regard only to the claims of which he then has notice.

OGGE & LEE, solicitors, 403/34 Queens Road, Melbourne 3004.

Re: RONDA FLORENCE MONTGOMERY, deceased.

Creditors, next-of-kin and others having claims in respect of the estate of RONDA FLORENCE MONTGOMERY, late of Chomley House, 113 Chomley Street, Prahran, Victoria, home duties, deceased, who died on 18 November 2015, are required to send particulars of their claims to the executor, Jerry Chee Wee Lee, care of the undermentioned solicitors, by 15 November 2016, after which date he will convey or distribute the assets, having regard only to the claims of which he then has notice.

OGGE & LEE, solicitors, 403/34 Queens Road, Melbourne 3004.

ROBERT IAN JOHNSTON, late of 7 Abbot Court, Glen Waverley, Victoria, retired administrator, deceased.

Creditors, next-of-kin and others having claims in respect of the estate of the deceased, who died on 15 January 2016, are required by Perpetual Trustee Company Limited,

ACN 000 001 007, of 35/525 Collins Street, Melbourne, Victoria, the executor, to send particulars to it by 10 November 2016, after which date it may convey or distribute the assets, having regard only to the claims of which it then has notice.

PERPETUAL LEGAL SERVICES PTY LTD, 35/525 Collins Street, Melbourne, Victoria 3000.

BRUCE LADELL LAWRENCE, late of 1/61 Bealiba Road, Caulfield South, Victoria, retired doctor. deceased.

Creditors, next-of-kin and others having claims in respect of the estate of the deceased, who died on 26 March 2016, are required by Perpetual Trustee Company Limited, ACN 000 001 007, of 35/525 Collins Street, Melbourne, Victoria, the executor, to send particulars to it by 10 November 2016, after which date it may convey or distribute the assets, having regard only to the claims of which it then has notice.

PERPETUAL LEGAL SERVICES PTY LTD, 35/525 Collins Street, Melbourne, Victoria 3000.

ALAN JOHN THREADER, late of Faversham House, 27 Shierlaw Avenue, Canterbury, Victoria, retired forester, deceased.

Creditors, next-of-kin and others having claims in respect of the estate of the deceased, who died on 31 March 2016, are required to send particulars of their claims to the executors, care of Perpetual Trustee Company Limited, ACN 000 001 007, of GPO Box 5035, Melbourne, Victoria 3001, by 10 November 2016, after which date the executors may convey or distribute the assets, having regard only to the claims of which they then have notice.

PERPETUAL LEGAL SERVICES PTY LTD, 35/525 Collins Street, Melbourne, Victoria 3000.

Creditors, next-of-kin and others having claims against the estate of INGRID KARIN MUEGLITZ, late of Tabulam and Templer Home for the Aged, 31–41 Elizabeth Street, Bayswater, in the State of Victoria, retired, deceased, who died on 19 May 2016, are required to send particulars of the claims to the executors, Sharon Michelle Banner and Sean Larsen Mueglitz, care of the undermentioned solicitor, by 8 November

2016, after which date they will distribute the estate of the deceased, having regard only to the claims of which they then have notice.

PETER GARDINER, solicitor, Office 1, 2 Colin Avenue, Warrandyte 3113.

Creditors, next-of-kin and others having claims in respect to the estate of EUGENE LABUC (also known as Eugeniusz Labuc), late of Strathdon Community Aged Care, 17 Jolimont Road, Forest Hill, deceased, who died on 26 July 2016, are required to send particulars of such claims to the executors, care of the undermentioned solicitors, by 15 November 2016, after which date the executors will convey or distribute the assets, having regard only to the claims of which the executors then have notice.

PIETRZAK SOLICITORS,

222 La Trobe Street, Melbourne 3000.

Re: RUTH FLORENCE BUTTERFIELD, formerly of 10 Victoria Street, Cobden, Victoria 3266, but late of Lovely Banks Nursing Home, Cobden District Health Services, 5 Victoria Street, Cobden, Victoria, widow, deceased.

Creditors, next-of-kin and others having claims in respect of the estate of the deceased, who died on 15 February 2016, are required by the deceased's personal representatives, Gary Sydney Butterfield and Miriam Ruth Cavey, to send particulars to them, care of the undermentioned lawyers, by 1 November 2016, after which date the personal representatives may convey or distribute the assets, having regard only to the claims of which they then have notice.

SLM LAW, lawyers and advisors, 17 Pike Street, Camperdown 3260.

Re: CLIVE ADRIAN SKELCHY, late of 29 Matlock Avenue, Mulgrave, Victoria, librarian, deceased.

Creditors, next-of-kin and others having claims in respect of the estate of the deceased, who died on 28 April 2016, are required by the trustee, Sandhurst Trustees Limited, ACN 004 030 737, of 18 View Street, Bendigo, Victoria, to send particulars to the trustee by

16 November 2016, after which date the trustee may convey or distribute the assets, having regard only to the claims of which the trustee then has notice.

SANDHURST TRUSTEES LIMITED, 18 View Street, Bendigo 3550.

Re: ALBERT YAZBECK, late of 326 Rathmines Street, Thornbury, Victoria, widower, deceased.

Creditors, next-of-kin and others having claims in respect of the estate of the deceased, who died on 9 February 2016, are required to send particulars of their claims to the executor, Therese Georgette Hall (in the will called Therese Georgette Barbara Hall), care of the undermentioned solicitors, by 30 November 2016, after which date the executor will convey or distribute the assets, having regard only to the claims of which she then has notice.

SEPTIMUS JONES & LEE, solicitors, Level 5, 99 William Street, Melbourne 3000.

Re: JAMES BERNARD HAMMOND, late of 8/10 Bedford Street, Box Hill, Victoria, deceased.

Creditors, next-of-kin and others having claims in respect of the estate of the deceased, who died on 20 December 2015, are required by Joachim Laurence Dirks, the executor of the will of the deceased, to send particulars, in writing, of their claims to the below mentioned solicitors, by 6 December 2016, after which date the executor will convey or distribute the assets, having regard only to the claims of which he then has notice.

RIORDANS LAWYERS, Level 2, 501 La Trobe Street, Melbourne, Victoria 3000.

Re: LILIAN RUTH ASHNESS, late of 13 Conns Lane, Warrnambool, Victoria, deceased

Creditors, next-of-kin and others having claims in respect of the estate of the deceased, who died on 10 June 2016, are required by the executors, Leonard Andre Jacobs and Anne Marie Jacobs, to send particulars to them, care

of the undermentioned solicitors, by 31 October 2016, after which date they may convey or distribute the assets, having regard only to the claims of which they then have notice.

TAITS LEGAL, 121 Kepler Street, Warrnambool 3280.

Re: GRAEME MALCOLM McDOWALL, late of 14 Steeple Court, Warrnambool, Victoria, deceased.

Creditors, next-of-kin and others having claims in respect of the estate of the deceased, who died on 7 May 2016, are required by the personal representative, Nicole Lisa Thompson, to send particulars to her, care of the undermentioned solicitors, by 31 October 2016, after which date she may convey or distribute the assets, having regard only to the claims of which she then has notice.

TAITS LEGAL, 121 Kepler Street, Warrnambool 3280.

Re: ANDREW JOSEPH O'DEA, deceased.

Creditors, next-of-kin and others having claims in respect of the estate of the deceased, who died on 28 February 2015, are required by the trustees, William Thomas McGivern and Christine Lane, care of 16–18 Bank Street, Cobram, Victoria, to send particulars of their claims to the trustees by 31 October 2016, after which date the trustee may convey or distribute the assets, having regard only to the claims of which the trustee has notice.

TAYLOR & WHITTY, solicitors, 16–18 Bank Street, Cobram 3644.

Re: GORDON KENNEDY, late of Unit 4, 13 Steel Street, Healesville, Victoria 3777, retired bank manager, deceased.

Creditors, next-of-kin and others having claims in respect of the estate of the deceased, who died on 27 July 2016, are required by the executor, Lawrence John Kennedy, to send particulars to him, care of the undermentioned solicitors, by 4 November 2016, after which date the executor may convey and distribute the assets, having regard only to the claims of which he then has notice.

TRAGEAR & HARRIS LAWYERS, 1/23 Melrose Street, Sandringham 3191.

VALDA MURIEL COLEMAN, late of Croydon Nursing Home, 124 Maroondah Highway, Croydon, Victoria 3136, but formerly of 65 Britannia Creek Road, Wesburn, Victoria 3799, retired boot factory employee, deceased.

Creditors, next-of-kin and others having claims in respect of the Will/estate of the abovenamed deceased, who died on 3 October 2013, are required by the executor, Stephen Frederick Coleman, care of 13 Castella Street, Lilydale, Victoria 3140, to send particulars of their claims to him by 3 November 2016, after which date the executor may distribute the assets and distribute the estate, having regard only to the claims of which he then has notice. Probate was granted in Victoria on 7 April 2014.

Dated 22 August 2016

WILLIAMS & LAY LAWYERS,

13 Castella Street, Lilydale, Victoria 3140. PO Box 125, Lilydale, Victoria 3140.

DX 34048 Lilydale.

Ph: 03 9737 6100, Fax: 03 9737 6155.

EL:13/2968. Contact Evan Joseph Lay.

ADVERTISEMENT OF AUCTION BY THE SHERIFF

On Thursday 6 October 2016 at 1.30 pm in the afternoon, at the Sheriff's Office, 444 Swanston Street, Carlton (unless process be stayed or satisfied).

All the estate and interest (if any) of Steven Thomas Genders of 7 Rangeview Road, Diamond Creek, sole proprietor of an estate in fee simple in the land described on Certificate of Title Volume 08822 Folio 770, upon which is erected a house and known as 7 Rangeview Road, Diamond Creek, will be auctioned by the Sheriff.

Registered Mortgage (Dealing Number AG370172D), Registered Caveat (Dealing Number AL866719Y) and Registered Caveat (Dealing Number AM120123N) affect the said estate and interest. The Sheriff is unable to provide access to this property.

Terms: 10% deposit on the fall of the hammer. Balance within 14 days unless as stated in particulars of sale in contract of sale. Payment is by cheque only.

Please visit Sheriff's Office Real Estate Section website at www.justice.vic.gov.au/ sheriffrealestate for an information sheet on Sheriff's Auctions, a contract of sale and any other enquiries.

SHERIFF

ADVERTISEMENT OF AUCTION BY THE SHERIFF

On Thursday 6 October 2016 at 1.30 pm in the afternoon, at the Sheriff's Office, 444 Swanston Street, Carlton (unless process be stayed or satisfied).

All the estate and interest (if any) of Nicholas Telehus of 20 Leith Street, Newborough, sole proprietor of an estate in fee simple in the land described on Certificate of Title Volume 07762 Folio 037, upon which is erected a house and known as 20 Leith Street, Newborough, will be auctioned by the Sheriff.

Registered Mortgage (Dealing Number AC409433A) affects the said estate and interest. The Sheriff is unable to provide access to this property.

Terms: 10% deposit on the fall of the hammer. Balance within 14 days unless as stated in particulars of sale in contract of sale. Payment is by cheque only.

Please visit Sheriff's Office Real Estate Section website at www.justice.vic.gov.au/sheriffrealestate for an information sheet on Sheriff's Auctions, a contract of sale and any other enquiries.

SHERIFF

GOVERNMENT AND OUTER BUDGET SECTOR AGENCIES NOTICES

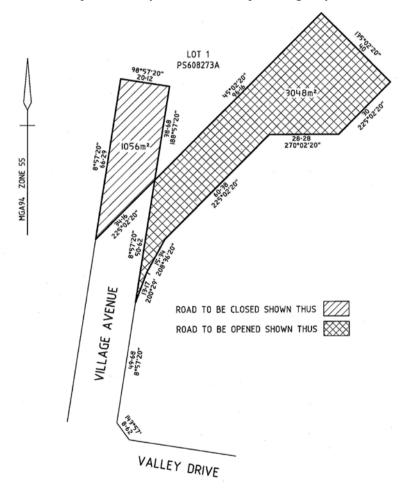


VILLAGE AVENUE, MORWELL ROAD DEVIATION/ROAD DECLARATION

The Latrobe City Council, at its meeting held on 22 August 2016, resolved to undertake a deviation and declare a public highway for the northern part of Village Avenue, Morwell, pursuant to sections 204(1) and 206 and Schedule 10, Clause 2 of the **Local Government Act 1989** (the Act).

The deviation is required so that the relevant road aligns with the physical location of the road.

Accordingly, the road shown hatched on the plan below is hereby discontinued and the land shown cross-hatched on the plan is hereby declared to be a public highway.



GARY VAN DRIEL Chief Executive Officer

MOORABOOL SHIRE COUNCIL

Discontinuance of Part Roadway Halletts Way, Darley

Schedule 10 Clause 3 Local Government Act 1989

Notice is hereby given that the Moorabool Shire Council resolved on 3 August 2016, to discontinue a portion of Halletts Way, Darley, being that portion no longer required to be a roadway due to the realignment of Halletts Way.

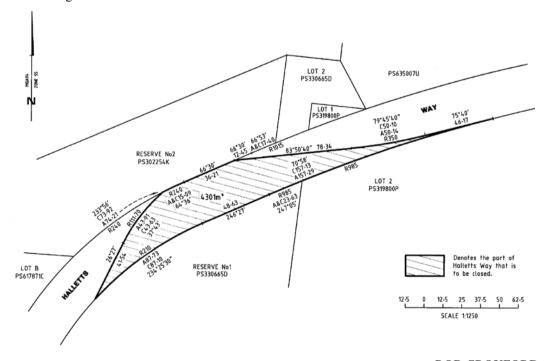
Further notice is given that if Council resolves to discontinue this portion of roadway then it will be incorporated into the Council reserve to which it abuts.

Under section 207A of the **Local Government Act 1989** any person may make a submission to Council in relation to the proposed part road discontinuance of a portion of Halletts Way. Submissions may be made in accordance with section 223 of the **Local Government Act 1989**.

Written submissions received and addressed to the Chief Executive Officer, Moorabool Shire Council, PO Box 18, Ballan 3342, within 28 days of the publication of this notice will be considered by the Council in accordance with section 223 of the Act.

Written submissions received by Council within 28 days of the publication of this notice will be considered by the Chief Executive Officer under section 223(3) of the Act, being the person the Council has authorised to carry out administrative procedures necessary to enable the Council to carry out its functions under this section.

Any person who wishes to be heard in support of a submission should indicate in the written submission that he or she wishes to be heard. Any person requesting that he or she be heard in support of a submission is entitled to appear before a meeting of the Council (or Committee) either personally or by a person acting on his or her behalf and will be notified of the time and date of the meeting.



ROB CROXFORD Chief Executive Officer

STONNINGTON CITY COUNCIL

Road Discontinuance

Stonnington City Council at its meeting on 17 May 2016, and acting under Clause 3 of Schedule 10 to the **Local Government Act 1989**, resolved to discontinue:

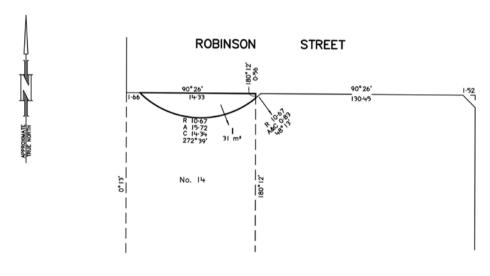
- 1. that part of the road contained in Certificate of Title Volume 4939 Folio 665 abutting 14 Robinson Street, Malvern, Victoria 3144, shown as Lot 1 on TP 954301B below; and
- 2. that part of the road contained in Certificate of Title Volume 9525 Folio 350 abutting 16 Robinson Street, Malvern, Victoria 3144, shown as Lot 1 on TP 954302Y below,

together referred to as the 'Road', and to sell the Road to the respective adjoining owners.

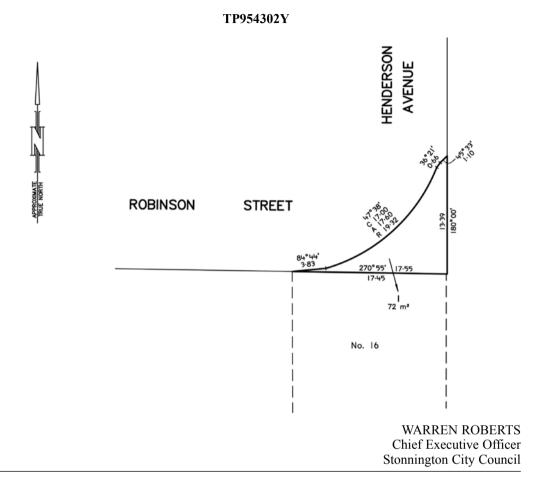
The Road is to be sold subject to any right, power or interest held by:

- 1. Yarra Valley Water in connection with any sewers, drains or pipes; and
- 2. United Energy in connection with any cables, under the control of that authority in the Road.

TP954301B



ZABEIH SIKEEI





NOTICE OF THE MAKING OF THE COMMUNITY AMENITY LOCAL LAW NO. 2 2016

Pursuant to section 119(3) of the **Local Government Act 1989** (the Act), Latrobe City Council at its Ordinary Council Meeting held on Monday 22 August 2016, resolved to make the Community Amenity Local Law No. 2 2016. This Local Law is effective from 5 September 2016.

The purpose of this Local Law is to:

- a) provide for the peace, order and good government of the municipality;
- b) prohibit, regulate and control activities, events, practices or behaviour on Council Land, public places and private property;
- c) protect Council's assets and regulate their use;
- d) enhance the quality of life for residents and visitors to the municipality;
- e) provide for matters which require a Local Law under the **Local Government Act 1989** and any other Acts; and
- f) provide for the administration of Council powers and functions.

The Community Amenity Local Law No. 2 2016 will replace the Local Law No. 2 2009.

Copies of the Community Amenity Local Law No. 2 2016 are available to be inspected at any of Latrobe City's Service Centres and may be viewed online at www.latrobe.vic.gov.au

> GARY VAN DRIEL Chief Executive Officer



RURAL CITY OF WANGARATTA

GOVERNANCE AND MEETING CONDUCT LOCAL LAW NO. 2 OF 2016

Notice is hereby given that Wangaratta Rural City Council resolved, at its Ordinary Council Meeting on 19 July 2016, to make the Governance and Meeting Conduct Local Law No. 2 of 2016 (the Local Law) in accordance with sections 111(1) and 119 of the Local Government Act 1989 (the Act).

Purpose of the Local Law

The Local Law will supersede the Meeting Procedure (Administrators) Local Law No. 3 of 2014 and will operate throughout the municipal district of Wangaratta Rural City Council.

The purpose of this Local Law is to: provide for the election of the Mayor; regulate the use of the common seal; provide for the procedures governing the conduct of meetings; establish the rules of behaviour for those participating in or present at meetings; provide for the appointment of Councillors as members of committees established by the Council or as Council representatives to external committees and organisations; and regulate the use of Council's name and nomenclature.

The Local Law comes into operation on the day following the fourth Saturday in October 2016.

A copy of the Local Law can be obtained from the Wangaratta Rural City Council Offices at the Wangaratta Government Centre, corner Ford and Ovens Streets, Wangaratta, and on Council's website at www.wangaratta.vic.gov.au. For more information on the Local Law, please call Council on 5722 0888.

BRENDAN McGRATH Chief Executive Officer

YARRA CITY COUNCIL

General Local Law

On 3 August 2016, Yarra City Council (Council) made a Local Law titled 'General Local Law' (the Local Law).

The Local Law is made for the purposes of:

- providing for the peace, order and good government of the municipal district of Yarra City Council;
- promoting a physical and social environment that is accessible, inclusive and free from hazards to health, in which the residents of the municipal district can enjoy a quality of life that meets the general expectations of the community;
- preventing and suppressing nuisances which may adversely affect the enjoyment of life within the municipal district or the health, safety and welfare of persons within the municipal district; and
- prohibiting, regulating and controlling activities which may be dangerous or unsafe or detrimental to the quality of life and the environment of the municipal district.

The Local Law contains provisions related to:

- parking or driving in recreational reserves;
- traffic and other hazards;
- vehicle crossings;
- behaviour on roads and council land:
- council assets;
- signs, goods and furniture;
- sale of goods, street collections and spruiking;
- numbering of allotments:
- spoil on roads;
- motor vehicles;
- safety:
- use of parking permits;
- tree protection;
- use of land;
- building works and asset protection;
- waste and commercial activities;
- animals and birds;
- management of drains;
- open-air burning and incinerators; and
- administration and enforcement.

A copy of the Local Law may be inspected at the Council office and on Council's website.

Planning and Environment Act 1987

CARDINIA PLANNING SCHEME

Notice of the Preparation of an Amendment Amendment C215

The Cardinia Shire Council has prepared Amendment C215 to the Cardinia Planning Scheme.

The land affected by the Amendment is all land within the Cardinia Shire Council's portion of the Western Port Green Wedge.

The Amendment proposes to implement the key recommendations of the 'Cardinia Western Port Green Wedge Management Plan (July 2016)' by introducing a Western Port Green Wedge Local Policy as part of the Cardinia Planning Scheme. The Amendment also amends the Municipal Strategic Statement to remove reference to matters that are now proposed to be addressed in the Western Port Green Wedge Local Planning Policy and include the 'Cardinia Western Port Green Wedge Management Plan (July 2016)' as a reference document.

Specifically the Amendment proposes to:

- amend Clause 21.01 Cardinia Shire key issues and strategic direction to include reference to the Western Port Green Wedge in relation to settlement and housing and economic development to provide further policy protection in relation to high-quality soils within the green wedge;
- amend Clause 21.02 Environment, in particular Subclause 21.02-6 Post-contact heritage, to make reference to the recognition of the cultural significance of the Western Port Green Wedge, particularly the significance of the former Dalmore and Koo Wee Rup swamp environs and the Western Port coastline;
- amend Clause 21.04 Economic development to provide further control in relation to tourism, growth of townships, agriculture, extractive industry and reword further strategic work that has been completed. Also include the 'Cardinia Western Port Green Wedge Management Plan (July 2016)' as a reference document; and
- insert a Western Port Green Wedge Local Planning Policy at Clause 22.05 to provide further guidance in relation to the protection and management of the Western Port Green Wedge.

You may inspect the Amendment, any documents that support the Amendment and the explanatory report about the Amendment, free of charge, at the following locations: during office hours, at the office of the planning authority, Cardinia Shire Council, 20 Siding Avenue, Officer; and at the Department of Environment, Land, Water and Planning website, www.delwp.vic.gov.au/public-inspection

Any person who may be affected by the Amendment may make a submission to the planning authority about the Amendment. Submissions must be made in writing giving the submitter's name and contact address, clearly stating the grounds on which the Amendment is supported or opposed and indicating what changes (if any) the submitter wishes to make.

Name and contact details of submitters are required for Council to consider submissions and to notify such persons of the opportunity to attend Council meetings and any public hearing held to consider submissions. The closing date for submissions is Monday 3 October 2016. A submission must be sent to the Cardinia Shire Council at: mail@cardinia.vic.gov.au or Cardinia Shire Council, Amendment C215, PO Box 7, Pakenham, Victoria 3810.

The planning authority must make a copy of every submission available at its office for any person to inspect, free of charge, for two months after the Amendment comes into operation or lapses.

TRACEY PARKER Manager Strategic Planning and Economic Development

Planning and Environment Act 1987

GREATER GEELONG PLANNING SCHEME

Notice of the Preparation of an Amendment to a Planning Scheme and Notice of an Application for Planning Permit Given Under Section 96C of the

Planning and Environment Act 1987

Amendment C331

Planning Permit Application PP392-2015

The land affected by the Amendment is 335 Barrabool Road and 37, 39, 41–63, 65 and 67 Cityview Drive, Wandana Heights.

The Amendment proposes to:

- rezone 39, 41–63 and 67 Cityview Drive and 335 Barrabool Road from Farming Zone to General Residential Zone – Schedule 1;
- rezone a portion of 65 Cityview Drive from Public Use Zone 1 (Service and Utility) to General Residential Zone – Schedule 1;
- rezone 37 Cityview Drive from Public Park and Recreation Zone to General Residential Zone – Schedule 1: and
- apply a Development Plan Overlay to 335 Barrabool Road and 41–63, 65 and 67 Cityview Drive.

The application is for a permit to subdivide 335 Barrabool Road and 41–63, 65 and 67 Cityview Drive into 186 residential lots, open space and a lot to be retained by Barwon Water for its operations.

The person who requested the Amendment/permit is Villawood Properties.

You may inspect the Amendment, any documents that support the Amendment and the explanatory report about the Amendment, free of charge, at the following locations: during office hours, at Greater Geelong City Council, Brougham Street Customer Service Centre, Ground Floor, 100 Brougham Street, Geelong – 8.00 am to 5.00 pm weekdays; 'Amendments' section of the City's website, www.geelongaustralia.com.au/amendments; at the Department of Environment, Land, Water and Planning website, www.delwp.vic.gov.au/public-inspection

Any person who may be affected by the Amendment may make a submission to the planning authority. Submissions must be made in writing giving the submitter's name and contact address, clearly stating the grounds on which the Amendment is supported or opposed and indicating what changes (if any) the submitter wishes to make.

Name and contact details of submitters are required for Council to consider submissions and to notify such persons of the opportunity to attend Council meetings and any public hearing held to consider submissions. In accordance with the **Planning and Environment Act 1987**, Council must make available for inspection a copy of any submissions made.

The planning authority must make a copy of every submission available at its office for any person to inspect, free of charge, until the end of two months after the Amendment comes into operation or lapses.

The closing date for submissions is Monday 3 October 2016.

Submissions must be in writing and sent to: The Coordinator, Strategic Implementation Unit, City of Greater Geelong, PO Box 104, Geelong, Victoria 3220; or by email to strategicplanning@geelongcity.vic.gov.au; or lodged online at www.geelongaustralia.com.au/amendments

For further information call the Strategic Implementation Unit on 5272 4820.

PETER SMITH Coordinator Strategic Implementation

Planning and Environment Act 1987

HEPBURN PLANNING SCHEME

Notice of the Preparation of an Amendment Amendment C63

The Hepburn Shire Council has prepared Amendment C63 to the Hepburn Planning Scheme.

The land affected by the Amendment comprises two separate sites within the municipality; namely:

- part of 66A West Street, Daylesford; and
- 209 Main Road, Hepburn.

The Amendment proposes to rezone the land as follows:

- part of 66A West Street, Daylesford, is rezoned from Special Use Zone Schedule 3 to General Residential Zone Schedule 1; and
- 209 Main Road, Hepburn, is rezoned from Rural Conservation Zone to General Residential Zone Schedule 1.

You may inspect the Amendment, any documents that support the Amendment and the explanatory report about the Amendment, free of charge, at the following locations: during office hours, at the office of the planning authority, Hepburn Shire Council, corner Duke and Albert Streets, Daylesford; and at the Department of Environment, Land, Water and Planning website, www.delwp.vic.gov.au/public-inspection

Any person who may be affected by the Amendment may make a submission to the planning authority about the Amendment. Submissions must be made in writing giving the submitter's name and contact address, clearly stating the grounds on which the Amendment is supported or opposed and indicating what changes (if any) the submitter wishes to make.

Name and contact details of submitters are required for Council to consider submissions and to notify such persons of the opportunity to attend Council meetings and any public hearing held to consider submissions. The closing date for submissions is 3 October 2016. A submission must be sent to the Manager Planning, PO Box 21, Daylesford.

The planning authority must make a copy of every submission available at its office for any person to inspect, free of charge, for two months after the Amendment comes into operation or lapses.

JUSTIN FIDDES Planning Manager

Planning and Environment Act 1987

STRATHBOGIE PLANNING SCHEME

Notice of the Preparation of an Amendment

Amendment C75

The Strathbogie Shire Council has prepared Amendment C75 to the Strathbogie Planning Scheme.

The land affected by the Amendment is part of the land at 357 Habel Road, Nagambie.

The Amendment proposes to rezone part of the land at 357 Habel Road, Nagambie, from Farming Zone to Industrial 1 Zone. It also proposes to apply the Development Plan Overlay 5 to the land.

You may inspect the Amendment, any documents that support the Amendment and the explanatory report about the Amendment, free of charge, at the following locations: during office hours, at the office of the planning authority, Strathbogie Shire Council, 109a Binney Street, Euroa; during office hours, at the Nagambie Visitor Information Centre, 317 High Street, Nagambie; at the Strathbogie Shire Council website, www.strathbogie.vic.gov.au; and at the Department of Environment, Land, Water and Planning website, www.delwp.vic.gov.au/public-inspection

A drop-in session, open to all members of the public, will be held as follows:

Date: Wednesday 14 September 2016.

Time: 4–6 pm.

Location: Nagambie Lakes Regatta Centre, 69 Loddings Lane, Nagambie.

Any person who may be affected by the Amendment may make a submission to the planning authority about the Amendment. Submissions must be made in writing giving the submitter's name and contact address, clearly stating the grounds on which the Amendment is supported or opposed and indicating what changes (if any) the submitter wishes to make.

Name and contact details of submitters are required for Council to consider submissions and to notify such persons of the opportunity to attend Council meetings and any public hearing held to consider submissions. The closing date for submissions is Friday 30 September 2016. A submission must be sent to the Strathbogie Shire Council, 109a Binney Street, Euroa, Victoria 3666.

The planning authority must make a copy of every submission available at its office for any person to inspect, free of charge, for two months after the Amendment comes into operation or lapses.

STEVE CRAWCOUR Chief Executive Officer



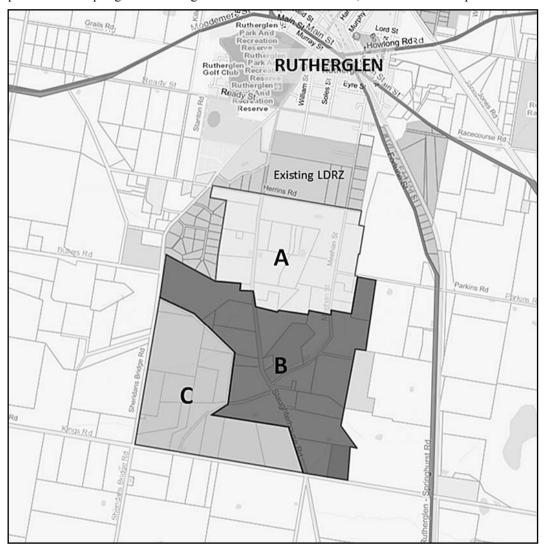
Planning and Environment Act 1987

INDIGO PLANNING SCHEME

Notice of the Preparation of an Amendment Amendment C68

The Indigo Shire Council has prepared Amendment C68 to the Indigo Planning Scheme.

The land affected by the Amendment is approximately 450 ha of land at Rutherglen located south of Herrins Road, east of Sheridans Bridge Road (excluding the LDRZ area abutting Sheridans Bridge Road), north of Kings Road and west of the ridgeline generally running north – south and parallel to the Springhurst–Rutherglen Road indicated as areas A, B and C on the map below.



The Amendment proposes to rezone the land from Farming Zone (FZ) to Rural Activity Zone (RAZ) in accordance with the recommendations of the Rutherglen Rural Living Study April 2016 to reflect existing land use patterns and facilitate an appropriate range of uses in the area.

The Amendment also proposes to implement the recommendations of the Rutherglen Rural Living Study April 2016 by:

- inserting 3 differential Schedules to the RAZ as shown on the maps which form part of this Amendment; and
- amending the Municipal Strategic Statement (MSS) and Local Planning Policy Framework (LPPF) to provide direction in relation to the future development of the land, objectives and strategies in relation to the site as well as a clearer settlement strategy and policy position for land use, development and subdivision in rural areas.

You may inspect the Amendment, any documents that support the Amendment and the explanatory report about the Amendment, free of charge, at the following locations: during office hours, at the office of the planning authority, Indigo Shire Council, Customer Service Centres at: 101 Ford Street, Beechworth; 40 Conness Street, Chiltern; 34 High Street, Yackandandah; 153 High Street, Rutherglen; and at the Department of Environment, Land, Water and Planning website, www.delwp.vic.gov.au/public-inspection

Any person who may be affected by the Amendment may make a submission to the planning authority about the Amendment. Submissions must be made in writing giving the submitter's name and contact address, clearly stating the grounds on which the Amendment is supported or opposed and indicating what changes (if any) the submitter wishes to make.

Name and contact details of submitters are required for Council to consider submissions and to notify such persons of the opportunity to attend Council meetings and any public hearing held to consider submissions. The closing date for submissions is 24 October 2016. A submission must be sent to the Indigo Shire Council, PO Box 28, Beechworth, Victoria 3747.

The planning authority must make a copy of every submission available at its office for any person to inspect, free of charge, for two months after the Amendment comes into operation or lapses.

IAN SCHOLES Manager Planning and Statutory Services

Planning and Environment Act 1987

WHITTLESEA PLANNING SCHEME

Notice of the Preparation of an Amendment

Amendment C123

The City of Whittlesea Council has prepared Amendment C123 to the Whittlesea Planning Scheme.

The land affected by the Amendment is 50 and 60 Hunters Road, Mernda.

The Amendment proposes to amend an incorporated document of the Whittlesea Planning Scheme (Mernda Strategy Plan, 2006 (Amended 2008) to designate the subject sites as residential, consistent with the property zoning.

The Amendment will affect pages 10, 23, 25, 30 and 34 of the Mernda Strategy Plan, 2006 (Amended 2008).

You may inspect the Amendment, any documents that support the Amendment and the explanatory report about the Amendment, free of charge, at the following locations: during office hours, at the office of the planning authority, City of Whittlesea Civic Centre, 25 Ferres Boulevard, South Morang; and at the Department of Environment, Land, Water and Planning website, http://www.delwp.vic.gov.au/public-inspection

Any person who may be affected by the Amendment may make a submission to the planning authority. Submissions must be made in writing giving the submitter's name and contact address, clearly stating the grounds on which the Amendment is supported or opposed and indicating what changes (if any) the submitter wishes to make.

Name and contact details of submitters are required for Council to consider submissions and to notify such persons of the opportunity to attend Council meetings and any public hearing held to consider submissions. In accordance with the **Planning and Environment Act 1987**, Council must make available for inspection a copy of any submissions made.

The closing date for submissions is 30 September 2016. A submission must be sent to the Chief Executive Officer, City of Whittlesea, Locked Bag 1, Bundoora MDC 3083.

The following panel hearing dates have been set for this Amendment:

- directions hearing: to commence week of 31 October 2016.
- panel hearing: to commence week of 21 November 2016.

MICHAEL WOOTTEN Chief Executive Officer

Creditors, next-of-kin and others having claims against the estate of any of the undermentioned deceased persons are required to send particulars of their claims to State Trustees Limited, ABN 68 064 593 148, of 1 McNab Avenue, Footscray, Victoria 3011, the personal representative, on or before 2 November 2016, after which date State Trustees Limited may convey or distribute the assets, having regard only to the claims of which State Trustees Limited then has notice.

ANDERSON, Margaret Isabella, late of Room 47, Napier Street Aged Care, 179 Napier Street, South Melbourne, Victoria 3205, retired, deceased, who died on 21 April 2016.

CRESWELL, Ronald George, late of 498 Waterdale Road, Heidelberg Heights, Victoria 3081, retired, deceased, who died on 11 December 2015. ROGERS, Robert Wayne, late of Flat 13, 3 Surrey Road, South Yarra, Victoria 3141, deceased, who died on 19 July 2016.

Dated 24 August 2016

STEWART MacLEOD Manager

Creditors, next-of-kin and others having claims against the estate of any of the undermentioned deceased persons are required to send particulars of their claims to State Trustees Limited, ABN 68 064 593 148, of 1 McNab Avenue, Footscray, Victoria 3011, the personal representative, on or before 2 November 2016, after which date State Trustees Limited may convey or distribute the assets, having regard only to the claims of which State Trustees Limited then has notice.

BAKER, Gwendoline Margaret, late of Acacia House, 9 Batman Avenue, Shepparton, Victoria 3630, deceased, who died on 23 April 2016.

CARMAN, Elizabeth Margaret, late of 1–3 Lang Street, Grantville, Victoria 3984, retired, deceased, who died on 13 May 2016.

LAWLESS, Sean Peter, late of 56 Park Boulevard, Ferntree Gully, Victoria 3156, deceased, who died on 19 April 2016.

METZ, George, late of Arpad Hostel, 9 Garrisson Grove, Wantirna, Victoria 3152, retired, deceased, who died on 4 June 2016.

Dated 24 August 2016

STEWART MacLEOD Manager

Creditors, next-of-kin and others having claims against the estate of any of the undermentioned deceased persons are required to send particulars of their claims to State Trustees Limited, ABN 68 064 593 148, of 1 McNab Avenue, Footscray, Victoria 3011, the personal representative, on or before 7 November 2016, after which date State Trustees Limited may convey or distribute the assets, having regard only to the claims of which State Trustees Limited then has notice.

HUTT, George James, late of 24 Samarinda Avenue, Ashburton, Victoria 3147, retired, deceased, who died on 29 April 2016. Date of Grant 24 August 2016. ROWE, Patricia Lily, late of 3 Osborne Street, Northcote, Victoria 3070, miscellaneous, deceased, who died on 15 March 2016.

WARD, Keith Jessop, late of Westgarth Aged Care Facility, 121–127 Westgarth Street, Northcote, Victoria 3070, retired, deceased, who died on 25 June 2016.

Dated 29 August 2016

STEWART MacLEOD Manager

Department of Treasury and Finance SALE OF CROWN LAND BY PUBLIC AUCTION

on Saturday 8 October 2016 at 11.00 am on site **Reference:** F07/28180.

Address of Property: 46 Clyde Street, Linton.Crown Description: Crown Allotment 2010, Township of Linton, Parish of Argyle.

Terms of Sale: Deposit 10%, balance in 60 days or earlier by mutual agreement.

Area: 3,098 m².

Officer Co-ordinating Sale: Andrew Martin, Senior Project Manager, Land and Property, Department of Treasury and Finance, Level 5, 1 Treasury Place, Melbourne, Victoria 3002.

Selling Agent: PRDnationwide Ballarat, 51 Lydiard Street South, Ballarat, Victoria 3350.

ROBIN SCOTT, MP Minister for Finance

Adoption Act 1984

Under the functions and powers assigned to me by the Secretary of the Department of Health and Human Services (section 17(5) of the Children, Youth and Families Act 2005) in relation to section 5 of the Adoption Act 1984, I, Jan Snell, revoke the following person under section 5(1) and section 5(2)(b) of the Adoption Act 1984 as an approved counsellor for the purposes of section 35 of the Adoption Act 1984.

Ms Rachel O'Dowd Anglicare Victoria 175–187 Hargreaves Street, Bendigo, Victoria Dated 16 August 2016

> JAN SNELL Deputy Secretary North Division

Electricity Industry Act 2000

NOTIFICATION OF VARIATION OF LICENCE TO DISTRIBUTE ELECTRICITY

The Essential Services Commission gives notice that at its meeting of 17 August 2016, pursuant to section 29(1)(b) of the **Electricity Industry Act 2000**, it varied the licence of CitiPower Pty (ACN 064 651 056). The licensee's legal status has changed from an unlimited proprietary company to a proprietary company limited by shares and the licensee's name has accordingly been varied to CitiPower Pty Ltd (ACN 064 651 056).

A copy of the licence is available on the Commission's website, http://www.esc.vic.gov. au, or a copy may be obtained by contacting the Commission's reception on (03) 9032 1300.

DR RON BEN-DAVID Chairperson

Electricity Industry Act 2000

ARARAT WIND FARM PTY LTD (ACN 158 062 358)

Notice of Variation of an Electricity Generation Licence

The Essential Services Commission gives notice that at its meeting of 17 August 2016, pursuant to section 29(1)(b) of the **Electricity Industry Act 2000**, it varied the licence of Ararat Wind Farm Pty Ltd (ACN 158 062 358) to generate electricity in Victoria by varying the licensee's registered company address and postal address.

A copy of the licence is available on the Commission's website at http://www.esc.vic.gov.au, or a copy can be obtained by contacting the Commission's reception on (03) 9032 1300.

DR RON BEN-DAVID Chairperson

Electricity Industry Act 2000

NOTIFICATION OF VARIATION OF LICENCE TO GENERATE ELECTRICITY

The Essential Services Commission gives notice that at its meeting of 17 August 2016, pursuant to section 29(1)(b) of the **Electricity Industry Act 2000**, it varied the licence of

NovaPower Pty Ltd (ABN 44 119 925 334) to generate electricity in Victoria by updating the licensee's address

A copy of the licence is available on the Commission's website, http://www.esc.vic.gov.au, or a copy can be obtained by contacting the Commission's reception on (03) 9032 1300.

DR RON BEN-DAVID Chairperson

Food Act 1984

REVOCATION OF REGISTRATION OF A FOOD SAFETY PROGRAM TEMPLATE

- I, Dr Milena Canil, as delegate of the Secretary to the Department of Health and Human Services
- (a) noting that the **Noodle Box Food Safety Program Template 1st Edition Version 1** was registered under section 19DB of the **Food Act 1984** (the Act) in a notice published in the Government Gazette on 18 November 2010;
- (b) revoke the registration of that food safety program template under section 19DB of the Act. This revocation takes effect on the date this notice is published in the Government Gazette.

DR MILENA CANIL Senior Manager Food Safety Unit

Forests Act 1958

DETERMINATION OF FIREWOOD COLLECTION AREAS

I, Craig Stubbings, Regional Director Northern Region, Parks Victoria, make the following determination under section 57U of the **Forests Act 1958**.

Definitions

In this determination and with reference to the numbered item in the table in the determination:

- (a) *closing date*, being the date of revocation of the determination of the firewood collection area, means the date specified in column 6 of the item;
- (b) *opening date*, being the date on which the determination of the firewood collection area comes into operation, means the date specified in column 5 of the item.

Determination

Each area of State forest shown hatched on a plan lodged in the Central Plan Office of the Department of Environment, Land, Water and Planning, the number of which is shown in column 1 of the items in the table in this determination, is a firewood collection area for the purposes of section 57U of the **Forests Act 1958**, effective from the opening date for that area until the closing date for that area (inclusive).

Being satisfied that it is necessary to do so for management of the supply of fallen or felled trees for domestic use as firewood in the region of the State comprising the rural cities of Mildura and Swan Hill, I specify that only the following classes of persons (or their nominees) may cut and take away fallen or felled trees in the firewood collection area:

- (a) residents of the Mildura Rural City Council;
- (b) residents of the Swan Hill Rural City Council;
- (c) residents of Victoria who are holders of a current Pensioner Concession Card or current Health Care Card issued by the Australian Government Department of Human Services or a current Repatriation Health Card For All Conditions (Gold Card) issued by the Australian Government Department of Veteran Affairs.

eas
E

Item	Column 1	Column 2	Column 3 Column 4		Column 5	Column 6	
no.	LEGL no.	PV region	PV dis- trict	Name of firewood collection area	Opening date	Closing date	
1	LEGL.\16-342	Northern	North West	Pile Bend – Shoe Tree2	01/09/2016	30/11/2016	

Notes

- 1. The information in columns 2, 3 and 4 of the table is for information only.
- 2. **PV** means Parks Victoria.
- 3. The legal plan of any firewood collection area may be obtained from the Central Plan Office of the Department of Environment, Land, Water and Planning see https://www.landata.vic.gov.au. Maps of firewood collection areas that are open from time to time may be obtained from www.delwp.vic.gov.au/firewood.
- 4. There are no firewood collection areas open outside the firewood collection seasons as defined in the **Forests Act 1958**.
- 5. When a class of person is specified in relation to the firewood collection area under this determination, it is an offence under section 57W of the **Forests Act 1958** for any person who is not a member of that class or their nominee to cut and take away fallen or felled trees from that area.

Dated 25 August 2016

CRAIG STUBBINGS
Regional Director, Northern Region
Parks Victoria
as delegate of the Secretary to the
Department of Environment, Land, Water and Planning

Gambling Regulation Act 2003

NOTICE OF MAKING OF PUBLIC LOTTERY RULES UNDER SECTION 5.2.4

Tattersall's Sweeps Pty Ltd ACN 081 925 662 of 1/411 Collins Street, Melbourne, hereby gives notice of the making of the Public Lottery Rules for the Authorised Lotteries known as TattsLotto, Super 66, Monday and Wednesday Lotto, Oz Lotto, Powerball, The Pools, Draw Lotteries (Lucky Lotteries), Instant Scratch-Its and Set for Life effective from 1 October 2016.

NEALE O'CONNELL Director

Geographic Place Names Act 1998

NOTICE OF REGISTRATION OF GEOGRAPHIC NAMES

The Registrar of Geographic Names hereby gives notice of the registration of the undermentioned place names.

Feature Naming:

Change Request Number	Place Name	Naming Authority and Location
95465	Newport Community Hub	Hobsons Bay City Council Located at 11 Mason Street, Newport. For further details see map at www.delwp.vic.gov.au/namingplaces
N/A	Southland Railway Station	Public Transport Victoria Located at Southland Shopping Centre. For further details see map at www.delwp.vic.gov.au/namingplaces

Localities:

Change Request Number	Naming Authority	Affected Localities	Location
91787	Greater Geelong City Council	Ocean Grove and Wallington	To move the northern boundary along the Grubb Road centre line north approximately 239 metres to the property boundary between 242–250 Grubb Road and 252–260 Grubb Road. The boundary will then run east and is to include all of 6 Cremona Street in the locality of Ocean Grove. For further details see map at www.delwp.vic.gov.au/namingplaces
94633	Greater Geelong City Council	Fyansford and Herne Hill	The suburb of Fyansford to be expanded by moving the eastern boundary of Fyansford that follows the Moorabool River further east to align with the ridge line. The new Fyansford boundary will run north from Hyland Street (following the significant western property alignment of Barwon Water's Montepellier–Lovely Banks water main) to meet the existing southern boundary of Hamlyn Heights at the Church Street Road Reserve. For further details see map at www.delwp.vic.gov.au/namingplaces

Office of Geographic Names Land Victoria 570 Bourke Street Melbourne 3000



Heritage Act 1995

NOTICE OF REGISTRATION

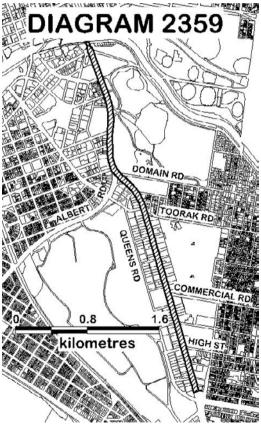
As Executive Director for the purpose of the **Heritage Act 1995**, I give notice under section 46 that the Victorian Heritage Register is amended by including the following place in the Heritage Register:

Number: H2359

Category: Heritage Place Place: St Kilda Road

Location: Southbank, Melbourne and St Kilda

Melbourne City and Port Phillip City



All of the place shown hatched on Diagram 2359 encompassing St Kilda Road, being the road reserve commencing at Princes Bridge, Melbourne, at the southern boundary of Crown Allotment 2021 Parish of Melbourne South to a line drawn from the south-western corner of

Lot 5 on Lodged Plan 33497 (649 St Kilda Road) perpendicular to the alignment of St Kilda Road. Dated 1 September 2016

TIM SMITH Executive Director



Heritage Act 1995

NOTICE OF REGISTRATION

As Executive Director for the purpose of the **Heritage Act 1995**, I give notice under section 46 that the Victorian Heritage Register is amended by including the following place in the Heritage Register:

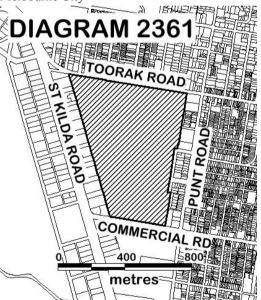
Number: H2361

Category: Heritage Place; Archaeological Place

Place: Fawkner Park

Location: 23–169 Toorak Road West and 24–88 Commercial Road, South Yarra

Melbourne City



All of the place shown hatched on Diagram 2361 encompassing all of Crown Allotments 16B and 2B Parish of Melbourne South at South Yarra but excluding any part of Toorak Road and the Toorak Road footpath.

Dated 1 September 2016

TIM SMITH Executive Director



Heritage Act 1995

NOTICE OF REGISTRATION

As Executive Director for the purpose of the Heritage Act 1995, I give notice under section 46 that the Victorian Heritage Register is amended by including the following place in the Heritage Register:

Number: H2313 Category: Heritage Place Place: Barunah Plains

Location: 4484 Hamilton Highway, Hesse

Golden Plains Shire



All of the place shown hatched on Diagram 2313 encompassing part of Lot 1 on Plan of Subdivision 549946, all of Crown Allotment 17F and parts of Crown Allotments 2002 and 2008 Parish of Hesse, and all of a former unnamed road reserve.

Dated 1 September 2016

TIM SMITH **Executive Director**

Retirement Villages Act 1986

SECTION 39

Cancellation of Retirement Village Notice

I hereby declare that pursuant to section 9 of the Retirement Villages Act 1986, Retirement Village Notice U452327K, registered on 11 October 1996 on Certificate of Title Volume 11273 Folio 845, under the Transfer of Land Act 1958, is cancelled.

Dated 26 August 2016

SIMON COHEN

Deputy Secretary, Regulation and Director, Consumer Affairs Victoria

Retirement Villages Act 1986

SECTION 32

Extinguishment of Retirement Village Charge

I hereby declare that pursuant to section 29 of the Retirement Villages Act 1986, Retirement Village Charge U452332W, registered on 11 October 1996 on Certificate of Title Volume 11273 Folio 845, under the Transfer of Land Act 1958, is extinguished.

Dated 26 August 2016

SIMON COHEN

Deputy Secretary, Regulation and Director, Consumer Affairs Victoria

Melbourne Cricket Ground Act 2009

MELBOURNE CRICKET GROUND FLOODLIGHT DETERMINATION NO. 2/2016

I, John Eren, Minister for Tourism and Major Events, make the following determination:

1. Title

This determination may be cited as the Melbourne Cricket Ground (Operation of Floodlights) Determination No. 2/2016.

2. Objectives

The objectives of the determination are to:

- (a) specify the days and times during which the floodlights affixed to the floodlight towers at the Melbourne Cricket Ground (MCG) may be used; and
- (b) specify the purpose for which the floodlights may be used on those days.

This determination replaces the MCG (Operation of Floodlights) Determination No. 1/2016, as made by the Minister for Tourism and Major Events on 9 March 2016 and published in the Victoria Government Gazette (Special) No. S 61 Thursday 17 March 2016.

3. Authorising provision

This determination is made under section 30 of the Melbourne Cricket Ground Act 2009.

4. Floodlights may be used on certain days at certain times and for certain purposes

The floodlights affixed to the floodlight towers at the MCG may be used:

- (a) Between 8.00 am and 11.30 pm for the purposes of conducting Australian Football League finals matches, on any of the following days:
 - 9 September 2016
 - 10 September 2016
 - 11 September 2016
 - 16 September 2016
 - 17 September 2016
 - 23 September 2016
 - 24 September 2016
 - 1 October 2016.

Dated 25 August 2016

JOHN EREN MP Minister for Tourism and Major Events

Plant Biosecurity Act 2010

ORDER PROHIBITING OR RESTRICTING THE ENTRY OR IMPORTATION OF ELECTRIC ANT HOST MATERIAL INTO VICTORIA

I, Gabrielle Vivian-Smith, as delegate of the Minister for Agriculture, being of the reasonable suspicion that the exotic pest electric ant exists within Australia but outside Victoria, make the following Order.

1 Objective

The objective of this Order is to prohibit, restrict or impose conditions upon the entry or importation into Victoria of electric ant host materials.

2 Authorising provision

This Order is made under section 36(1) of the **Plant Biosecurity Act 2010** (the Act).

3 Commencement

This Order comes into force on the day of making.

4 Definitions

In this Order -

'electric ant' means the exotic pest Wassmannia auropunctata Rogers.

'electric ant host material' means any material capable of harbouring electric ants including plants, plant products, agricultural equipment and used packages.

5 Prohibitions, restrictions and conditions

The following prohibitions, restrictions and conditions are specified in relation to the entry or importation of electric ant host material.

- (a) The entry or importation into Victoria of any electric ant host material is prohibited.
- (b) Sub-clause (1) does not apply if the electric ant host material
 - (i) was grown on, sourced from or last used on a property that is located in a State or Territory or part of a State or Territory for which an area freedom certificate, issued by an officer responsible for agriculture in the State or Territory where the electric ant host material was grown, sourced or last used, is currently in force certifying that the State or Territory or part of the State or Territory is known to be free of electric ant; or
 - (ii) is accompanied by a plant health certificate, assurance certificate or plant health declaration, certifying or declaring that the material has been tested or treated in a manner described in Schedule 1: or
 - (iii) enters Victoria under and in accordance with a permit issued by an inspector and there is compliance with any conditions or requirements set out in the permit.

6 Verification of Consignments

Where requested by an inspector, electric ant host material imported into Victoria which is required by clause 5(b)(ii) to be accompanied by a certificate or declaration must be –

- (a) presented to an inspector for inspection; or
- (b) presented for verification by a person accredited to do so by the Department of Economic Development, Jobs, Transport and Resources.

7 Expiry

This Order remains in force for a period of 12 months after the day of making.

Schedule 1

- (1) Plants or plant products must be
 - (a) grown or sourced from a property which
 - (i) has been inspected within the last 28 days by an inspector and found free of electric ants; and
 - (ii) has not received electric ant host material from a property known to be, or suspected to be, infested with electric ants, unless treated in accordance with sub-clauses (1)(b), (1)(c), (1)(d), (1)(e) or (1)(f) of this schedule; or
 - (b) for plants only, treated by
 - (i) incorporation of 2 g/kg granular bifenthrin at a rate of at least 10 ppm/m³ of potting media; or
 - (ii) drenching with a solution containing 30–40 ml of 500 g/L chlorpyrifos per 100 L of water; or
 - (iii) incorporation of 100 g/kg granular chlorpyrifos at the rate of 1 kg/m³ of potting media; or
 - (c) for householders only, drenched in a solution containing 16 ml of 12.5 g/L cyfluthrin per 10 L of water; or
 - (d) for containerised plants and flower or vegetable propagules only, be grown
 - (i) in a fully enclosed growth house; and
 - (ii) in a sterile medium; and
 - (iii) not directly in contact with soil; or
 - (e) for hay and straw only, be treated by fumigation with methyl bromide at a rate of
 - (i) 24–32 g/m³ at greater than 15°C for 24 hours, or
 - (ii) $32-40 \text{ g/m}^3 \text{ at } 10-15^{\circ}\text{C for } 24 \text{ hours; or }$
 - (f) for turf only, be
 - (i) treated by cover spraying, at least 48 hours before lifting, with a solution of containing 500 g/L of chlorpyrifos at the rate of 2 L/ha; and
 - (ii) despatched within 28 days of treatment.
- (2) Agricultural equipment must be
 - (a) cleaned free of soil and organic matter by
 - (i) brushing; or
 - (ii) high pressure water; or
 - (iii) steam: and
 - (b) inspected and found free of electric ants.
- (3) Used packages must be
 - (a) cleaned free of soil and organic matter by
 - (i) brushing; or
 - (ii) high pressure water; or
 - (iii) steam; and
 - (b) disinfected by dipping or spray rinsing for at least 1 minute with
 - (i) a solution of phenolic disinfectant followed by rinsing with water; or
 - (ii) a solution of at least 50 ppm available chlorine where the pH is maintained between 6.5 to 7.0; or
 - (iii) another approved disinfectant; and
 - (c) inspected and found free of electric ants.

- (4) Earth material, including landscaping materials, must be
 - (a) inspected within the last 28 days by an inspector and found free of electric ants; and
 - (b) treated by heating to a minimum of 65.5°C using steam or dry heat.

Notes:

Section 38 of the Act provides that it is an offence for a person to cause, permit or assist any plant, plant product, plant vector, used equipment, used package, earth material or beehive to enter Victoria in contravention of an importation order under section 36. The maximum penalty of 60 penalty units applies in the case of a natural person and 300 penalty units in the case of a body corporate.

Terms in this Order that are defined in the Act have that meaning.

Dated 29 August 2016

GABRIELLE VIVIAN-SMITH Chief Plant Health Officer

Plant Biosecurity Act 2010

ORDER PROHIBITING OR RESTRICTING THE ENTRY OR IMPORTATION OF TOMATO YELLOW LEAF CURL VIRUS HOST MATERIAL INTO VICTORIA

I, Gabrielle Vivian-Smith, as delegate of the Minister for Agriculture, being of the reasonable suspicion that the exotic disease tomato yellow leaf curl virus (TYLCV) exists within Australia but outside Victoria, make the following Order.

1 Objective

The objective of this Order is to prohibit, restrict or impose conditions upon the entry or importation into Victoria of tomato yellow leaf curl virus host materials.

2 Authorising provision

This Order is made under section 36(1) of the **Plant Biosecurity Act 2010** (the Act).

3 Commencement

This Order comes into force on the day of making.

4 Revocation

The Order made under section 36 of the **Plant Biosecurity Act 2010**, and published in Government Gazette G40 on 8 October 2015 at pages 2148 to 2149 is revoked.

5 Definitions

In this Order -

'TYLCV host material' means any plant or plant product, excluding fruit and seeds, of tomatoes (*Lycopersicon esculentum*), beans (*Phaseolus vulgaris*), lisianthus (*Eustoma grandiflorum*), lobed croton (*Croton lobatus*) and all species of *Capsicum*, *Euphorbia* and *Physalis*.

6 Prohibitions, restrictions and conditions

The following prohibitions, restrictions and conditions are specified in relation to the entry or importation of TYLCV host material.

- (a) The entry or importation into Victoria of any TYLCV host material is prohibited.
- (b) Sub-clause (1) does not apply if the TYLCV host material
 - (i) was grown on, sourced from or last used on a property that is located in a State or Territory or part of a State or Territory for which an area freedom certificate, issued by an officer responsible for agriculture in the State or Territory where the TYLCV host material was grown, sourced or last used, is currently in force certifying that the State or Territory or part of the State or Territory is known to be free of TYLCV; or

- (ii) is accompanied by a plant health certificate, assurance certificate or plant health declaration, certifying or declaring that the material has been tested or treated in a manner described in Schedule 1: or
- (iii) enters Victoria under and in accordance with a permit issued by an inspector and there is compliance with any conditions or requirements set out in the permit.

7 Verification of Consignments

Where requested by an inspector, TYLCV host material imported into Victoria which is required by clause 6(b)(ii) to be accompanied by a certificate or declaration must be –

- (a) presented to an inspector for inspection; or
- (b) presented for verification by a person accredited to do so by the Department of Economic Development, Jobs, Transport and Resources.

8 Expiry

This Order remains in force for a period of 12 months after the day of making.

Schedule 1

- (1) Plants or plant products must be
 - (a) grown and packed on property located more than 20 km from a detection of TYLCV;or
 - (b) grown under a pest management program which prevents the introduction of silverleaf whitefly (SLW) and TYLCV.

A pest management program must include -

- (a) propagation
 - (i) in an insect-proof production area (e.g. screenhouse or glasshouse) which is known to be free of SLW by monitoring for the presence of SLW; or
 - (ii) using a treatment and weed control program involving a program of chemicals registered for the control of SLW, and the removal of weeds from
 - inside production areas; and
 - areas surrounding production areas; and
 - monitoring for the presence of SLW and no SLW detected; and
- (b) in the case of material propagated vegetatively (e.g. cuttings)
 - (i) plants from which the material was sourced (mother stock) must be
 - tested at least every 6 months and found to be free of TYLCV; and
 - grown under conditions described in sub-clause (a); and
 - (ii) the cuttings must be grown under conditions described in sub-clause (a); and
- (c) inspection of all plants in the consignment, at the rate of 600 plants per consignment, and found to be free of SLW and symptoms of TYLCV; and
- (d) packing so as to prevent infestation with SLW.

Notes:

Section 38 of the Act provides that it is an offence for a person to cause, permit or assist any plant, plant product, plant vector, used equipment, used package, earth material or beehive to enter Victoria in contravention of an importation order under section 36. The maximum penalty of 60 penalty units applies in the case of a natural person and 300 penalty units in the case of a body corporate.

Terms in this Order that are defined in the Act have that meaning.

Dated 29 August 2016

Road Safety Act 1986

DECLARATION UNDER SECTION 99B(4) IN RELATION TO NON-ROAD ACTIVITIES ON ROADS WITHIN THE SHIRES OF SURF COAST SHIRE AND COLAC OTWAY SHIRE FOR 2016 AMY'S GRAN FONDO HELD ON SATURDAY 10 SEPTEMBER 2016 AND SUNDAY 11 SEPTEMBER 2016

1 Purpose

The purpose of this Declaration is to exempt participants in the 2016 Amy's Gran Fondo from specified provisions of the **Road Safety Act 1986** and regulations under that Act with respect to the Event, which is a non-road activity to be conducted in Lorne, Skenes Creek, Tanybryn, Forrest, Murroon, Pennyroyal, Deans Marsh and Benwerrin.

2 Authorising provision

This notice is made under section 99B(4) of the **Road Safety Act 1986**. Section 99B(4) provides that the Minister may, on the application of a person proposing to conduct a non-road activity on a highway, by notice published in the Government Gazette, declare that specified provisions of the **Road Safety Act 1986** and of the regulations made under that Act do not apply with respect to the non-road activity specified in the notice during the period specified in the notice.

3 Commencement

This notice takes effect on Saturday 10 September 2016 at 12.30 pm once the road is declared closed by Victoria Police.

4 Expiry

This notice expires on Sunday 11 September 2016 at 4.30 pm.

5 Definitions

In this notice, unless the context or subject matter otherwise requires –

- a) 'Event' means the 2016 Amy's Gran Fondo, to be held on Saturday 10 September 2016 and finishing on Sunday 11 September 2016; and
- b) 'Participants' means participants in the Event, including officers, members and authorised agents of the 2016 Amy's Gran Fondo, whose presence is reasonably required to ensure the safe conduct of the Event.

6 Declaration

I, Bill Glasgow, as delegate of the Minister for Roads, under section 99B(4) of the **Road Safety Act 1986**, declare that the provisions of the **Road Safety Act 1986** and regulations specified in Table 1 do not apply to Participants engaged in activities forming part of the Event on the highway specified in column 1 of Table 2 on the date and during the period specified in column 2 of Table 2.

Table 1

Provisions of the Road Safety Act 1986 and regulations under that Act that do not apply to participants in the Event

Road Safety Act 1986

ALL

Road Safety Road Rules 2009

ALL, except Rule 304 (Direction by a Police Officer or Authorised person)

Road Safety (Vehicles) Regulations 2009

ALL

Table 2

Saturday 10 September 2016

Column 1 Highway	Column 2 Date and time
Great Ocean Road (Mount Joy Parade) between Otway Street and Williams Street, Lorne	Saturday 10 September 2016 between the hours of 12.30 pm to 5.30 pm

Sunday 11 September 2016

Column 1 Highway	Column 2 Date and time
Great Ocean Road (Mount Joy Parade) between Grove Road and Bay Street, Lorne	Sunday 11 September 2016 between the hours of 5.30 am to 4.30 pm
Great Ocean Road between Bay Street, Lorne and Skenes Creek Road, Skenes Creek	Sunday 11 September 2016 between the hours of 9.00 am to 3.30 pm
Skenes Creek Road between Great Ocean Road, Skenes Creek and Beech Forrest Road (Turtons Track), Tanybryn	Sunday 11 September 2016 between the hours of 9.00 am to 2.00 pm
Forrest–Apollo Bay Road between Beech Forrest Road (Turtons Track), Tanybryn and Colac–Forrest Road, Forrest	Sunday 11 September 2016 between the hours of 8.30 am to 1.00 pm
Birregurra–Forrest Road between Colac–Forrest Road, Forrest, and Division Road, Murroon	Sunday 11 September 2016 between the hours of 8.00 am to 12.00 pm
Division Road (Local) between Birregurra–Forrest Road, Murroon, and Murroon Road, Pennyroyal	Sunday 11 September 2016 between the hours of 8.00 am to 12.00 pm
Murroon Road (Local) between Division Road, Murroon, and Pennyroyal Station Road, Pennyroyal	Sunday 11 September 2016 between the hours of 8.00 am to 12.00 pm
Pennyroyal Station Road (Local) between Murroon Road, Pennyroyal, and Bushes Road, Deans Marsh	Sunday 11 September 2016 between the hours of 8.00 am to 12.00 pm
Bushes Road (Local) between Pennyroyal Station Road, Pennyroyal, and Birregurra–Deans Marsh Road, Deans Marsh	Sunday 11 September 2016 between the hours of 8.00 am to 12.00 pm
Birregurra–Deans Marsh Road between Bushes Road, Deans Marsh, and Deans Marsh–Lorne Road, Deans Marsh	Sunday 11 September 2016 between the hours of 7.30 am to 11.00 am
Deans Marsh–Lorne Road between Deans Marsh Road and Neade Street	Sunday 11 September 2016 between the hours of 6.30 am to 11.00 am

Dated 29 August 2016

BILL GLASGOW Executive Director Roads Corporation

Victorian Environmental Assessment Council Act 2001

VICTORIAN GOVERNMENT RESPONSE TO THE VICTORIAN ENVIRONMENTAL ASSESSMENT COUNCIL'S MARINE INVESTIGATION FINAL REPORT APRIL 2014

The Marine Investigation Final Report by the Victorian Environmental Assessment Council was publicly released on 7 May 2016. In accordance with the **Victorian Environmental Assessment Council Act 2001** (section 25(1)), this response addresses each of the recommendations made in the report.

Recommendation 1 – The long-term protection of biodiversity be explicitly recognised as the primary objective of management of the marine national parks and marine sanctuaries.

The government accepts this recommendation.

The **National Parks Act 1975** includes the protection and preservation of the natural environment and indigenous flora and fauna amongst the foremost objectives for the management of marine national parks and marine sanctuaries.

Consistent with this, the government will ensure that the strategy and policy which guides the management of the marine national parks and marine sanctuaries explicitly recognises the long-term protection of the natural environment and biodiversity as the primary management objective. The government also recognises that these areas provide a number of cultural and social benefits which are valued by the Victorian community and which need to be considered in management decisions.

The Department of Environment, Land, Water and Planning (DELWP) and Parks Victoria will be responsible for implementing this recommendation.

Recommendation 2 – Strategy and policy to guide management of the marine national parks and marine sanctuaries be updated by end 2015.

The government accepts this recommendation, subject to the updating of the strategy and policy by the end of 2017 and subject to the outcomes of the Marine and Coastal Act under development.

The government will ensure that there is clear guidance and policy direction for management of the marine national parks and marine sanctuaries to reflect changing circumstances since the first state-wide strategy was developed by Parks Victoria in 2003.

This work will take into account other relevant policies and strategies including, but not limited to, the Victorian Coastal Strategy, Victorian Climate Change Adaptation Plan, the Port Phillip Bay Environmental Management Plan, the State of the Bay Report, the review of the State Environment Protection Policy (Waters of Victoria), regional coastal plans and regional catchment strategies. This strategy and policy will also take into account the development of a new Marine and Coastal Act as well as the development of a new strategy: 'Protecting Victoria's Environment – Biodiversity 2036'.

In addition, the government will ensure the timely completion of operational strategies and policies to guide the management of individual marine national parks and marine sanctuaries.

DELWP and Parks Victoria will be responsible for implementing this recommendation.

Recommendation 3 – Parks Victoria prepare, in consultation with stakeholders, plans specifying priority management actions for each marine national park and marine sanctuary by end 2016.

The government accepts this recommendation.

Park management plans are in place for all marine national parks and marine sanctuaries and are the mechanism for public and stakeholder consultation. These will be updated or developed as resources and program priorities allow and will specify priority management actions.

Parks Victoria is also developing conservation action plans for each marine national park and marine sanctuary that are due to be finalised by the end of 2017. For each area the plans will identify key threats and prioritise strategies and actions for addressing these threats, as well as aligning research and monitoring with key management activities.

Parks Victoria is responsible for preparing park management plans and conservation action plans.

Recommendation 4 – The research strategy for marine national parks and marine sanctuaries be revised by Parks Victoria and peer reviewed by end 2015 to specify more clearly the priority research topics to guide management.

The government accepts this recommendation in principle.

The government acknowledges the importance of the information which has been gathered about the natural values of Victoria's marine national parks and marine sanctuaries. It recognises that the research strategy should be revised so that it articulates the priority research topics to guide management. The Parks Victoria Science Advisory Committee will provide peer review for the revised research strategy to ensure that research investment is more clearly guided towards informing future management of marine national parks and marine sanctuaries.

Other organisations undertaking marine research will be consulted during the process to ensure a more cooperative and integrated approach across the marine environment. The research strategy will be aligned with measures proposed in the Marine and Coastal Act to ensure a baseline of the condition of coastal and marine environments is known.

Parks Victoria's current research plan covers all parks and Parks Victoria will work to ensure the marine component of the strategy is clearly defined and can guide management. Full implementation of this recommendation will depend on budget capacity and other program priorities.

Parks Victoria is responsible for coordinating the revision and peer review of the research priorities for marine national parks and marine sanctuaries, working in partnership with relevant areas of government and within the framework of the research plan for the parks estate by end 2017, depending on availability of resources and other program priorities.

This work will be undertaken in the context of the development of the Marine and Coastal Act that will consider how research into these areas can better inform knowledge of the condition of marine and coastal areas and hence policy and management.

Recommendation 5 – Adequate funding be provided and maintained, and Parks Victoria ensure that resources are focused on minimising the important, avoidable threats to biodiversity of the marine national parks and marine sanctuaries.

The government accepts this recommendation in principle.

The government is committed to protection of Victoria's parks and provided Parks Victoria with additional funding of \$20 million for management of parks in the 2016–17 budget, building on the additional \$18.7 million provided in the 2015–16 budget, in recognition of the reduction in past funding. DELWP will continue to work collaboratively with Parks Victoria to ensure it can continue to provide high quality management services in marine parks and sanctuaries as well as across the parks estate. A Port Phillip Bay Fund worth \$10 million over four years has also been established to protect and preserve the health of the bay.

Funding for the management of marine national parks and marine sanctuaries is prioritised and allocated as part of Parks Victoria's organisational business planning. Within available budgets, resources will be directed to minimising the important, avoidable threats to biodiversity including through measures that are delivered with the community and stakeholders.

Parks Victoria will be responsible for allocating funding and resources to activities which will have the greatest impact on mitigating the avoidable threats to the marine national parks and marine sanctuaries using a risk based approach.

Recommendation 6 – Parks Victoria establish systematic and regular public reporting by end 2015 that includes:

- a. estimated levels of threats to marine national parks and marine sanctuaries,
- b. progress in delivery of achievable actions on threats,
- c. progress on planning, and
- d. resourcing.

The government accepts this recommendation in principle.

Parks Victoria will provide systematic and regular public reporting on the condition of key natural assets in marine national parks and marine sanctuaries and the level of threats and emerging trends by the end of 2016. This will include establishing a baseline and regular monitoring. This will be achieved through State of the Parks reports and will complement the development of new five yearly State of the Bays reports and work undertaken by the Environment Protection Authority (EPA). Progress in delivery of actions, planning and resourcing are addressed in the annual report.

Victoria's State of the Environment reporting process also provides regular reporting of Victoria's environment including coastal waters, with the next report to be completed in 2018. This report will be part of a framework that seeks to align the State of the Environment Report with Victoria's other environmental reports. A key report is the five yearly State of the Bays Report to be finalised by December 2016, that will report on the health of Port Phillip Bay and Western Port by considering existing research and data and identifying knowledge gaps, new data collection and monitoring priorities and indicators for future reporting. Other coastal and marine areas may be included in future State of the Bays reports.

Parks Victoria will be responsible for implementing this recommendation in consultation with DELWP, as resources permit and depending on the outcomes of the Marine and Coastal Act development.

Recommendation 7 – The results of research conducted in the marine national parks and marine sanctuaries be publicly available.

The government accepts this recommendation.

Parks Victoria will continue to make the results of research conducted in marine national parks and marine sanctuaries publically available where possible. Details of research which Parks Victoria has either led or partnered is currently publicly available in summary through Parks Victoria's Technical Series, natural values reports and summaries for each of the monitoring surveys. DELWP will continue to work with Parks Victoria to identify priorities for research in the marine national parks and marine sanctuaries.

There is currently a dedicated website providing a one-stop-shop for water quality and other information about the health of Port Phillip Bay and the Yarra River. This will be explored as a mechanism for making research on marine national parks and marine sanctuaries in Port Phillip Bay publicly available and will be aligned to the broader work on a State of the Bays report.

Parks Victoria, the EPA and DELWP will be responsible for implementing this recommendation.

Recommendation 8 – Research with potential to adversely affect biodiversity not be permitted in the marine national parks or marine sanctuaries, unless the research is critical for achieving their ecological purposes and there is no feasible alternative.

The government accepts this recommendation.

The established research permit framework administered by DELWP, in consultation with Parks Victoria, includes a thorough assessment of potential impacts of research proposals on biodiversity in the marine national parks and marine sanctuaries. In addition, proposed research projects are assessed in relation to consistency with current management objectives and on-ground projects, whether the proposed research project meets current standards for environmental research and provides a benefit to parks and park management.

As far as possible, conditions are imposed on research methods through the approval process to reduce adverse environmental impacts. All research projects must justify why the research needs to be done inside a park rather than outside.

DELWP administers the issuing of research permits on Crown land. Parks Victoria is responsible for providing advice and direction and approving research permits in the marine national parks and marine sanctuaries it manages.

Recommendation 9 – Parks Victoria ensures that all data from the reef monitoring program for the marine national parks and marine sanctuaries be statistically analysed by end 2015 using methods that compare sites within and outside of these areas.

The government accepts this recommendation in principle.

Parks Victoria is establishing a marine reporting framework to report against Conservation Action Plans. These will be clear and measurable statements of the desired condition of natural assets and will enable data collected from reef monitoring activities to be compared against data collected from across the marine national parks and marine sanctuaries as well as reef environments outside of these areas. The data for the reporting framework will be analysed and available by the end of 2017.

Parks Victoria will work with the EPA, DELWP and other interested stakeholders to review existing marine monitoring programs to ensure that monitoring programs are designed consistently and integrated with existing programs where possible. This will ensure monitoring objectives, approaches and indicators are appropriate and complete.

Parks Victoria will be responsible for implementing this recommendation depending on availability of resources and other program priorities and on the outcomes of the Marine and Coastal Act development.

Recommendation 10 – Parks Victoria conduct a review considering extension of the reef monitoring program to include other marine habitats within marine national parks and marine sanctuaries, and threats to achieving their ecological purposes, by end 2016.

The government accepts this recommendation in principle.

Parks Victoria will review and update the statewide monitoring program to consider the inclusion of other marine habitats based on development of the conservation action plans and peer review of the research and associated monitoring plans for each of the marine national parks and marine sanctuaries. Parks Victoria has developed a set of draft criteria for identifying monitoring priorities across the state with advice from its Science and Management Effectiveness Advisory Committee.

Parks Victoria will work with interested stakeholders to review existing marine monitoring programs to ensure that monitoring programs are designed consistently and integrated with existing programs where possible. This will ensure monitoring objectives, approaches and indicators are appropriate and complete. Implementation of the review will depend on resource availability and funding priorities.

Parks Victoria will be responsible for implementing this recommendation in consultation with DELWP and depending on the outcomes of the Marine and Coastal Act development.

Recommendation 11 – Community volunteers be supported by Parks Victoria with appropriate advice and tools to assist them to provide observations and data that are most practically useful for management.

The government accepts this recommendation.

There is extensive involvement of community volunteers in a number of the marine national parks and marine sanctuaries. This includes surveys and monitoring activities as well as practical assistance with the removal of marine pests.

Parks Victoria has recently updated the Sea Search methods and Sea Search manual (available online and in hard copy) to provide opportunities for volunteers with a wide range of interest and skill levels. These initiatives will help to assist volunteers in collecting data and making observations which can inform management of the marine national parks and marine sanctuaries directly.

Parks Victoria will be responsible for continuing to work with community volunteers involved in data collection and other activities.

Recommendation 12 – Parks Victoria conducts an initial audit to assist in prioritising ongoing maintenance programs to ensure that boundaries and fishing prohibitions are clearly communicated for the marine national parks and marine sanctuaries.

The government accepts this recommendation.

Parks Victoria will undertake a review of how effectively the boundaries and fishing prohibitions for the no-take marine national parks and marine sanctuaries are being communicated in order to assist in prioritising ongoing communication initiatives. In recent times new signs have been installed at boat ramps adjacent to various marine national parks and marine sanctuaries with improved boundary information and other information, and piles have been installed at several locations to better mark park and sanctuary boundaries.

Parks Victoria will be responsible for implementing this recommendation.

Recommendation 13 – Education, engagement and interpretation be used to inform the broader community about the boundaries, ecological values and purposes of marine national parks and marine sanctuaries to encourage awareness of, and compliance with, fishing prohibitions.

The government accepts this recommendation.

The government supports continued efforts to encourage a broad understanding of the values associated with the marine national parks and marine sanctuaries, and the fishing prohibitions which apply. The government also supports more targeted education and extension efforts to ensure recreational and commercial fishers are aware of their regulatory responsibilities in relation to the marine national parks and sanctuaries.

Parks Victoria will disseminate information on the boundaries, ecological values and purposes of marine national parks and marine sanctuaries through existing education programs and tools. The Department of Economic Development, Jobs, Transport and Resources (DEDJTR) will assist Parks Victoria and continue communication efforts such as the recreational fishing guide and forums such as the Recreational Fishing Round Table. DEDJTR also provides assistance through the fisheries education program that includes information on boundaries to fishing clubs and active fishers in the field and teaches a range of people and groups about responsible fishing, including the value and purpose of marine protected areas. DEDJTR also engages with communities at higher risk of fisheries offences, including migrant and refugee communities who may be just starting to explore recreational fishing and be less aware of the applicable rules and management arrangements.

Recommendation 14 – Parks Victoria develops a publicly available strategy and ensures an effective ongoing program is in place for enforcing fishing prohibitions in the marine national parks and marine sanctuaries by end 2015.

The government accepts this recommendation in principle.

There are several strategies and plans already in place to enforce fishing prohibitions in the marine national parks and marine sanctuaries.

DEDJTR, as the primary agency responsible for enforcing fishing prohibitions in marine national parks and marine sanctuaries will support Parks Victoria in the development of regional compliance plans. This approach promotes a consistent stakeholder experience for fishers and leverages DEDJTR's intelligence-led approach.

There is a range of publicly available resources and information to assist understanding and enlist public support for compliance with regulations. These will be regularly reviewed and include the offence reporting hotline 13 FISH, messages in park information and the use of new technologies.

Enforcing the fishing prohibitions in marine national parks and marine sanctuaries is a core priority in DEDJTR's Fisheries Victoria Compliance Strategy and Fisheries Annual Compliance Plan. Regional enforcement plans prepared by Parks Victoria include priority measures which address the enforcement of fishing prohibitions in marine national parks and marine sanctuaries specifically.

To ensure operational effectiveness, not all aspects of these compliance plans will be publicly available. DEDJTR publishes its high level fisheries enforcement priorities on its public website, along with quarterly reports on compliance outcomes related to marine national parks and marine sanctuaries.

Parks Victoria and DEDJTR will be responsible for implementing this recommendation. The Marine and Coastal Act could also help ensure compliance and enforcement are considered in all aspects of marine protected area management such as strategy, planning and operations.

Recommendation 15 – The National Parks Act 1975 be amended to improve consistency with the provisions for terrestrial national parks by (i) adding the requirement to obtain the advice of the National Parks Advisory Council prior to giving consent to petroleum exploration in marine national parks and marine sanctuaries, and (ii) providing for similar tabling and disallowance provisions.

The government accepts this recommendation in part.

Part (i)

The government does not accept this part of the recommendation. Petroleum exploration in marine national parks and marine sanctuaries (both above and below low water mark) is limited to operations from an aircraft or a vessel that does not detrimentally affect the seabed or any flora or fauna. In addition, the current policy is that there will be no release of additional acreage in marine national parks and marine sanctuaries for the purpose of exploration of oil and gas. The **National Parks Act 1975** treats petroleum exploration in marine national parks and marine sanctuaries below low water mark (under the **Offshore Petroleum and Greenhouse Gas Storage Act 2010**) differently to exploration above low water mark (under the **Petroleum Act 1998**).

The government recognises the tight constraints already imposed by the **National Parks Act** 1975 on the types of petroleum exploration that can be permitted in marine national parks and marine sanctuaries. Consequently, to avoid introducing additional administrative steps into the process relating to consents for such exploration, the government does not propose to introduce a mandatory requirement for the Minister to seek the advice of the National Parks Advisory Council prior to consenting to any petroleum exploration in those sections of marine national parks and marine sanctuaries below low water mark.

The Minister can, on a case by case basis, use their discretionary power under section 11 of the **National Parks Act 1975** to seek advice from the Council on such consents.

Part (ii)

The government supports improving the transparency of reporting on consents for petroleum exploration in marine national parks and marine sanctuaries below low water mark. It will seek to amend the **National Parks Act 1975** to require any such consents to be tabled in both houses of Parliament. However, in recognition of the tight constraints already imposed by the **National Parks Act 1975** and in order not to introduce an additional process before any consent takes effect, the government does not propose to amend the Act to enable Parliament to disallow such a consent.

DELWP will be responsible for implementing this recommendation to the extent it is accepted.

Recommendation 16 – Appropriate amendments be made to the National Parks Act 1975 to reflect the current policy that does not allow discharge of seismic sources within marine national parks and marine sanctuaries.

The government accepts this recommendation in principle.

The government supports the continuation of the existing policy to disallow discharge of seismic sources within Victoria's marine national parks and marine sanctuaries and no release of additional acreage in marine national parks and marine sanctuaries for the purpose of exploration of oil and gas. Before considering any amendments to the **National Parks Act 1975** the government would wish to carry out a review of the current scientific evidence about the effects of seismic survey on marine life.

DELWP will be responsible for implementing this recommendation in consultation with DEDJTR and in consideration of the Marine and Coastal Act development.

Recommendation 17 – The development of state-wide policy be prioritised, in consultation with stakeholders, to guide ecologically sustainable management and use of Victoria's marine environment.

The government accepts this recommendation.

This policy will be developed in the context of the government's commitment to establish a new Marine and Coastal Act. Other relevant policies, strategies and priorities will also be considered.

Several existing Victorian strategies and initiatives are in place or being reviewed that seek to ensure the sustainable management and use of the marine environment.

Implementation of key actions of the Victorian Coastal Strategy 2014 will provide some opportunities to integrate policy and management objectives across the marine environment. Regional catchment strategies are critical in identifying actions to improve catchment condition and reduce impacts on the marine environment. Other relevant work includes the development of an Environment Management Plan for Port Phillip Bay and a review of the State Environment Protection Policy (Waters of Victoria) that is under way and due to be completed by the end of 2017.

DELWP will be responsible for implementing this recommendation with assistance from agencies involved in management and policy related to the marine environment.

Recommendation 18 – The existing policy, objectives and targets for marine water quality in Victoria be updated as soon as practicable, giving priority to targets for embayments.

The government accepts this recommendation.

DELWP is coordinating a review of the State Environment Protection Policies (SEPP) (Waters of Victoria and the Groundwater of Victoria) to guide the ecologically sustainable management and use of Victoria's water environments including the marine environment (and including embayments). This policy provides the legal framework to protect and improve Victoria's water environments. It establishes, in law, the uses and environmental values (beneficial uses) Victorians want to protect, defines the water quality standards needed to protect these beneficial uses and actions to be taken to achieve sustainable surface waters. This work will be undertaken in the context of the government's commitment to undertake five-yearly State of the Bay reports and the establishment of a new Marine and Coastal Act. A new water plan, 'Water for Victoria', is also being developed that will set the strategic directions for water management in Victoria. The plan will address amongst other things the management of water for healthy waterways, bays and catchments.

DELWP, working with Melbourne Water and other agencies, is also currently developing an Environment Management Plan for Port Phillip Bay which will provide more specific guidance on key threats to the health of the bay and actions to address these. It will inform the review of targets and objectives as part of the SEPP.

Through this process, DELWP will work with the EPA, Parks Victoria and other agencies to identify broad goals and actions which aim to prevent future degradation of marine ecosystems and subsequent flow on effects to marine protected areas. The objectives and targets for marine water quality in Victoria will be reviewed and where required updated using the best available science.

Catchment Management Authorities prepare regional catchment strategies that may also address catchment based risks to marine protected areas and embayments.

DELWP will be responsible for implementing this recommendation with assistance from the EPA, Melbourne Water and Parks Victoria and in consideration of the Marine and Coastal Act development.

Recommendation 19 – High priority be given to preventing translocation of new marine pests to the marine national parks and marine sanctuaries, and for quickly eradicating new pests where it is practically feasible.

The government accepts this recommendation in principle.

This work will be undertaken within frameworks at the national and state level including procedures outlined in the National Environmental Biosecurity Response Agreement to deal with new pests, the Victorian Invasive Plants and Animals Policy Framework and the Victorian Emergency Management Manual. The Commonwealth Biosecurity Act 2015, when it comes into effect will supersede the Victorian arrangements for control of domestic ballast water. The Act came in to force in June 2016, however commencement of the provisions for domestic ballast has been deferred. Victoria is working with the Commonwealth Government to implement the provisions of the Act concerning domestic ballast water and to ensure continuing protection of Victoria's marine environment. Further, the National Review of Marine Pest Biosecurity included recommendations that the Australian governments develop regulations to reduce the risk associated with biofouling for vessels arriving in Australia.

DELWP, DEDJTR and Parks Victoria are currently responsible for the management of existing and potential invasive species in the marine environment based on a biosecurity approach. This is an integrated approach that identifies and prioritises biosecurity risks and threats and is underpinned by a risk-management framework for decision making. Implementation of this recommendation will need to be considered in relation to current strategies at national and state levels.

DEDJTR and a number of other agencies currently have responsibilities for management of marine pests, including the EPA for domestic ballast water management (pending commencement of the relevant provisions of the Commonwealth Biosecurity Act). DELWP will work with DEDJTR to clarify policy and responsibilities related to state wide management of marine pests. This may be informed by work on the Marine and Coastal Act.

As part of its existing obligations under the **National Parks Act 1975** to prevent and manage pests in the marine national parks and marine sanctuaries, Parks Victoria will incorporate marine pest surveillance and monitoring into its new state-wide monitoring plan for these areas. Priority areas for surveillance will be based on the conservation action plans and other research projects.

The Victorian Coastal Strategy identified an action to update key policies and guidelines for protocols regarding marine emergencies in state coastal waters including marine pest incursions.

DELWP, DEDJTR and Parks Victoria will work together with other relevant agencies and key stakeholders, including the fishing and boating communities, to implement this recommendation, depending on budget capacity, other program priorities and in consideration of the Marine and Coastal Act development.

Recommendation 20 – Management approaches be established to reduce the threat posed by biofouling in Victoria, while national approaches are developing.

The government accepts this recommendation in principle.

The Commonwealth Government, in consultation with state jurisdictions and industry stakeholders reviewed existing arrangements and will implement improvements for a strengthened national approach to marine pest biosecurity over the next three years. This includes the development of regulations to reduce the marine pest biosecurity risk associated with biofouling on vessels arriving in Australia.

Victoria supports efforts to establish national approaches to reduce the threat of biofouling, recognising that this is the most effective and efficient way to address this threat. How these approaches could be implemented will need to be considered in the development of the Marine and Coastal Act.

Recommendation 21 – Appropriate administrative arrangements and resourcing be established, integrated with Victoria's wider biosecurity arrangements, for responding to marine pest emergencies.

The government accepts this recommendation in principle.

Marine pest management will be considered within the broader marine biosecurity function to ensure better integration of approaches across biosecurity and enable leverage of expertise and capacity to respond to marine pest emergencies. The government will continue to work to better define roles and responsibilities and to determine appropriate resourcing in order to deliver this recommendation.

Responsibilities for pest management are under discussion to determine opportunities to strengthen and improve alignment. DEDJTR is the lead agency for biosecurity. This includes aquatic diseases but currently excludes policy and management for marine pests, including emergency response, where DELWP is responsible. These departments will continue to work together within the Intergovernmental Agreement on Biodiversity and emergency response management to new incursions. The Marine and Coastal Act may also provide further clarity around these arrangements.

Recommendation 22 – The boundaries of the Nooramunga Marine and Coastal Park be formally defined to include the marine areas to the mean high water mark, the pre-existing Nooramunga State Faunal Reserve, and historic sites at Old Settlement Beach and Tarraville.

The government accepts this recommendation.

Implementation of this recommendation will significantly progress the reservation of the park in accordance with previous government decisions by incorporating areas that have not yet been reserved as was originally intended. This will facilitate park management by establishing clearer boundaries and enabling the application of uniform legislation, including regulations.

Recreational and commercial fishing will continue to be allowed where it is currently permitted.

DELWP and Parks Victoria will identify appropriate boundary alignments when developing the necessary legislation. See also R25 and R28.

DELWP will be responsible for implementing this recommendation, in consultation with Parks Victoria and relevant stakeholders.

Recommendation 23 – The boundaries of the Corner Inlet Marine and Coastal Park be formally defined to include the marine areas to the mean high water mark (except where adjacent to Wilsons Promontory National Park), all islands in the inlet (except those in the Wilsons Promontory National Park), and coastal Crown land north and south of Yanakie Landing but excluding Yanakie caravan park and boat ramp (see note).

Note: A timeframe for removal of boat sheds at Red Bluff in accordance with previous government decisions should be developed.

The government accepts this recommendation.

See the general comments above in response to R22. See also R25 and R28.

As resources permit, a timeline for the removal of boat sheds at Red Bluff will be developed in consultation with the occupiers.

Recommendation 24 – The boundaries of the Shallow Inlet Marine and Coastal Park be formally defined to include the marine areas to the mean high water mark, the sand spit, the beach and foreshore on the western side of the inlet and that part of the foreshore on the eastern side of the inlet south of and including the Shallow Inlet camping reserve area and boat ramp until it adjoins Wilsons Promontory National Park.

The government accepts this recommendation.

See the general comments above for R22. See also R25 and R28.

Recommendation 25 – The remaining adjacent coastal Crown land not referred to in R22 to R24 and initially intended for inclusion in the marine and coastal parks be managed in a complementary way and, as resources permit, be assessed and boundaries defined for possible incorporation of areas to the relevant marine and coastal park in the future.

The government accepts this recommendation.

Implementation of this recommendation will enable areas not yet included in the parks through the implementation of R23–R25 to be formally included in the relevant parks as resources permit.

DELWP will be responsible for implementing this recommendation in close consultation with Parks Victoria.

Recommendation 26 – Management agreements with landowners adjacent to the marine and coastal parks be developed where the private land/Crown land boundary bisects areas of saltmarsh, mangroves and mudflats.

The government accepts this recommendation.

DELWP, Parks Victoria and other agencies and regional bodies such as Catchment Management Authorities and Landcare will continue to work with landowners, in accordance with regional priorities and as resources permit, to ensure complementary land management activities where the private land/Crown land boundary is intersected by areas of saltmarsh, mangroves and mudflats. This will be achieved through a range of mechanisms which will focus on providing incentives and entering into management agreements or covenants with willing landowners to protect, maintain or improve the environmental condition of these areas.

An example of current work in this area is a partnership between the West Gippsland Catchment Management Authority, the Yarram Yarram Landcare Network and landholders adjacent to the Corner Inlet and Nooramunga Marine and Coastal Parks. Native vegetation offsets have also provided opportunities for agreements with adjacent landowners in Corner Inlet for the protection of saltmarsh habitat.

DELWP and Parks Victoria will be responsible implementing this recommendation.

Recommendation 27 – Wilsons Promontory Marine Reserve be incorporated into the Wilsons Promontory Marine Park.

The government accepts this recommendation.

Most of the original Wilsons Promontory Marine Reserve is now part of Wilsons Promontory Marine National Park, and the uses of the remaining parts of the reserve are identical to those permitted in the adjoining Wilsons Promontory Marine Park. Implementation of this recommendation will simplify land status and the number of land categories around Wilsons Promontory. Recreational and commercial fishing will continue to be allowed where it is currently permitted.

DELWP will be responsible for implementing this recommendation.

Recommendation 28 – The following areas be moved to Schedule Three of the National Parks Act 1975 (see note):

- a. Nooramunga, Corner Inlet and Shallow Inlet marine and coastal parks (with boundaries defined as in recommendations R22 to R24)
- b. Bunurong Marine Park
- c. Wilsons Promontory Marine Park (including the marine reserve in accordance with recommendation R27).

Note: the parks are currently managed as though they were Schedule Three parks and no changes to the current uses are proposed.

The government accepts this recommendation in part.

The five parks (to the extent that they are currently formally reserved – see recommendations R22–R25) are currently included on Schedule Four to the **National Parks Act 1975** and, through the legislative framework applying to those parks, are generally managed as if they were parks included on Schedule Three (Other Parks) to that Act. Legislation allows commercial fishing in four of the five parks and enables areas to be specified for deer and/or duck hunting in Nooramunga and Corner Inlet marine and coastal parks.

Moving the parks from Schedule Four to Schedule Three will streamline the legislation applying to those areas.

Provision will be made for appropriate legal access to areas of freehold land surrounded by Nooramunga Marine and Coastal Park and for grazing on Snake Island in that park. Whether cattle grazing continues in the park will be determined by a park management planning process. Recreational fishing and, where currently permitted, commercial fishing and hunting will continue.

DELWP will be responsible for amending the legislation and will work with Parks Victoria on any management changes. Parks Victoria will be responsible for planning and management of the parks, in consultation with relevant stakeholders.

Recommendation 29 – A process be commenced by end 2015, involving all relevant managing agencies and the community, to provide advice to government on biodiversity goals and objectives for the multiple-use marine protected areas.

The government accepts this recommendation in principle.

The government acknowledges the importance of establishing biodiversity goals and objectives to inform management for the multiple-use marine protected areas, based on a sound understanding of the biodiversity values in these areas and how they interact with approved uses. This will be considered as part of the development of a new biodiversity strategy: Protecting Victoria's Environment – Biodiversity 2036.

DELWP will be responsible for implementing this recommendation by end 2018, in consultation with relevant management agencies and the community and depending on the outcomes of the Marine and Coastal Act development.

Recommendation 30 – Parks Victoria publishes Marine Natural Values reports that cover all multiple-use marine protected areas by end 2016 to support the implementation of recommendation R29.

The government accepts this recommendation in principle.

Preparation of marine natural values reports will be guided by the availability of information on biodiversity values for the multiple-use marine protected areas. The inventory of values information is needed for setting objectives for the parks which in turn provides the basis for management planning. Planning objectives also guide the research, monitoring and evaluation that feed into ongoing management improvements.

Parks Victoria will be responsible for implementing this recommendation as resources permit. This work will be undertaken in the context of other environmental reporting processes detailed in the response to R6 and the development of the Marine and Coastal Act.

Recommendation 31 – Relevant management plans and integrated management arrangements be developed and/or updated consistent with the agreed objectives arising from implementation of recommendation R29.

The government accepts this recommendation in principle.

The government will ensure that management plans for the multiple-use marine protected areas reflect agreed biodiversity goals and objectives identified in R29. The government will also work to ensure that biodiversity goals and objectives are reflected in management planning by other agencies with management responsibilities relating to these areas.

Other relevant policies and strategies will be taken into account in the development of these plans, including SEPPs and Regional Catchment Strategies.

Parks Victoria will be responsible for implementing this recommendation as resources permit and will work with other relevant agencies to ensure integrated management arrangements for the multiple-use marine protected areas. Implementation will also depend on the Marine and Coastal Act development that will consider improved management and oversight arrangements.

Recommendation 32 - A research strategy be developed and peer reviewed for multipleuse marine protected areas by end 2016 to specify the priority research topics to inform management.

The government accepts this recommendation in principle.

The government recognises the potential value in applying adaptive management to Victoria's multiple-use marine protected areas, and that research and monitoring will be important components of this approach. Parks Victoria's research plan will address priority research needs across all marine protected areas by end 2017. The Parks Victoria Science Advisory Committee will provide peer review for the revised research strategy to ensure that research investment is more clearly guided towards informing future management of marine national parks and marine sanctuaries. To maximise efficient investment, resource allocation and community participation, the government will consider establishing an integrated strategy which addresses research needs across all of the marine environment.

Parks Victoria will be responsible for implementing this recommendation, in consultation with other relevant agencies and as resources permit.

Recommendation 33 – Parks Victoria strategically focuses education, engagement and interpretation on a selected subset of marine national parks and marine sanctuaries, and that these areas be used to profile the role and function of the no-take system.

The government accepts this recommendation in principle.

The government will continue to consider state-wide priorities for education, engagement and interpretation across the marine protected areas. Parks Victoria's Education and Interpretation Framework will continue to guide the strategic delivery of education and interpretation at key marine protected area sites. This approach will ensure an emphasis on delivering services at sites in marine protected areas that were established for their suitability for recreation and education while helping to promote and protect the value and significance of other areas in the no-take system.

Parks Victoria will be responsible for implementing and communicating this recommendation in coordination with key stakeholders as resources permit.

Recommendation 34 – Parks Victoria continues to support community groups (e.g. Marine Care and Friends groups) in educating the broader community about the boundaries and ecological values of some of the no-take areas, and supports Traditional Owners in extending education activities to include education about Aboriginal cultural heritage values.

The government accepts this recommendation.

The government recognises the value and importance of working closely with community groups and Traditional Owners to provide education on the regulations and values, including Aboriginal cultural heritage values, associated with the no-take areas.

Parks Victoria will continue to work with key community groups and Traditional Owners to promote the Aboriginal cultural heritage values as well as the ecological values of the marine national parks and marine sanctuaries.

Recommendation 35 – Visitor research and monitoring be extended by Parks Victoria to include the multiple-use marine protected areas by end 2016.

The government accepts this recommendation in principle.

The government acknowledges the social benefits derived from the multiple-use marine protected areas, and that understanding and management of these benefits can be enhanced through visitor research and monitoring.

Parks Victoria will consider opportunities to extend visitor research and monitoring activities to the multiple-use marine protected areas, through existing data collection programs as resources permit.

Recommendation 36 – Models for joint management established in the Traditional Owner Settlement Act be extended as appropriate to marine protected areas as the framework for developing partnerships with Traditional Owners.

The government accepts this recommendation.

The government recognises that the existing framework for joint management can be applied more broadly to marine protected areas. The Government will consider opportunities to establish joint management arrangements for these areas, in line with the framework established under the **Traditional Owner Settlement Act 2010**.

DELWP will be responsible for implementing this recommendation in consultation with Parks Victoria and the Department of Justice and Regulation.

Recommendation 37 – Non-legislative collaborative frameworks be explored for developing partnerships with Traditional Owners in the multiple-use marine protected areas.

The government accepts this recommendation.

The government will continue to collaborate and develop partnerships with Traditional Owners to include Traditional Owner knowledge and access to resources in the management of multiple-use marine protected areas.

Parks Victoria and DELWP will be responsible for implementing this recommendation.

Recommendation 38 – An independent review of the effectiveness of management of the marine protected areas be conducted by end 2018. Commencing in 2015 and until this review has been completed, an interim audit of progress with relevant recommendations of this investigation that are accepted by Government be included as an annex to each 'annual report on the working of the National Parks Act 1975' (see note).

Note: The relevant recommendations that should be audited are R2-R5, R9-R12, R14-R16, R22-R32, R35.

The government accepts this recommendation in principle.

Work on the process for an independent review will be undertaken in the context of the government's policy commitments including five yearly State of the Bay reports and the establishment of a new Marine and Coastal Act. Consideration will need to be given to how best to audit actions and to measure the outcomes of the management of the marine protected areas. Timing will depend on progress with implementing the specified recommendations.

The government supports reviewing the effectiveness of management of the marine protected areas and will provide regular reporting against the progress of implementing the specified VEAC recommendations, to the extent that they have been accepted, in the National Parks Act annual report, commencing in 2017.

DELWP will be responsible for implementing this recommendation depending on the outcomes of the Marine and Coastal Act development.

BOROONDARA PLANNING SCHEME

Notice of Approval of Amendment Amendment C242

The Minister for Planning has approved Amendment C242 to the Boroondara Planning Scheme.

The Amendment comes into operation on the date this notice is published in the Government Gazette.

The Amendment introduces heritage controls to 2A Oak Street, Hawthorn, on an interim basis until 31 March 2017.

A copy of the Amendment can be inspected, free of charge, at the Department of Environment, Land, Water and Planning website at www.delwp.vic.gov.au/public-inspection and free of charge, during office hours, at the offices of the Boroondara City Council, Level 1, 8 Inglesby Road, Camberwell.

CHRISTINE WYATT
Deputy Secretary
Planning
Department of Environment, Land, Water and Planning

Planning and Environment Act 1987

CASEY PLANNING SCHEME Notice of Approval of Amendment Amendment C189

The Minister for Planning has approved Amendment C189 to the Casey Planning Scheme.

The Amendment comes into operation on the date this notice is published in the Government Gazette.

The Amendment introduces a new incorporated document titled 'Casey Central Town Centre Precinct Structure Plan' at Clause 81.01, inserts a new Schedule 10 to the Clause 37.07 to implement the structure plan, and makes consequential changes to the Schedules to Clause 52.01, 52.17 and 66.04 to implement the structure plan.

A copy of the Amendment can be inspected, free of charge, at the Department of Environment, Land, Water and Planning website at www.delwp.vic.gov.au/public-inspection and free of charge, during office hours, at the offices of the Casey City Council, Magid Drive, Narre Warren, Victoria 3805.

GREATER SHEPPARTON PLANNING SCHEME

Notice of Approval of Amendment Amendment C98 (Part 2)

The Minister for Planning has approved Amendment C98 (Part2) to the Greater Shepparton Planning Scheme.

The Amendment comes into operation on the date this notice is published in the Government Gazette.

The Amendment rezones 77 hectares of land west of the Goulburn Valley Highway and Verney North Road, North Shepparton, from the Farming Zone 1 (FZ1) to the Low Density Residential Zone (LDRZ) and applies the Development Plan Overlay (Schedule 23).

A copy of the Amendment can be inspected, free of charge, at the Department of Environment, Land, Water and Planning website at www.delwp.vic.gov.au/public-inspection and free of charge, during office hours, at the offices of the Greater Shepparton City Council, 90 Welsford Street, Shepparton.

CHRISTINE WYATT
Deputy Secretary
Planning
Department of Environment, Land, Water and Planning

Planning and Environment Act 1987

HUME PLANNING SCHEME Notice of Approval of Amendment Amendment C200

The Minister for Planning has approved Amendment C200 to the Hume Planning Scheme.

The Amendment comes into operation on the date this notice is published in the Government Gazette.

The Amendment corrects a number of anomalies within the incorporated Merrifield West Precinct Structure Plan (PSP) and Merrifield West Developer Contributions Plan (DCP) and makes consequential changes to the Urban Growth Zone Schedule 4, Development Contributions Plan Overlay Schedule 4, Schedule to Clause 52.01 (Public Open Space Contribution and Subdivision) and Schedule to Clause 81.01 (Reference Documents) to reflect the updated documents.

A copy of the Amendment can be inspected, free of charge, at the Department of Environment, Land, Water and Planning website at www.delwp.vic.gov.au/public-inspection and free of charge, during office hours, at the offices of the: Hume City Council – 1079 Pascoe Vale Road, Broadmeadows 3047; and Metropolitan Planning Authority – Level 29, 35 Collins Street, Melbourne 3000.

MARIBYRNONG PLANNING SCHEME

Notice of Approval of Amendment Amendment C135

The Minister for Planning has approved Amendment C135 to the Maribyrnong Planning Scheme.

The Amendment comes into operation on the date this notice is published in the Government Gazette.

The Amendment implements the Highpoint Planning and Urban Design Framework, September 2015 by rezoning land to Mixed Use Zone and Commercial 1 Zone, amending Clause 21.11-2 (Highpoint Activity Centre), introducing a new Schedule 12 to Clause 43.02 (Design and Development Overlay), introducing a new Schedule 17 to Clause 43.04 (Development Plan Overlay), applying the Environmental Audit Overlay to additional properties within the Highpoint Activity Centre, deleting the Incorporated Plan Overlay – Schedule 1 and amending the Schedule to Clause 81.01.

A copy of the Amendment can be inspected, free of charge, at the Department of Environment, Land, Water and Planning website at www.delwp.vic.gov.au/public-inspection and free of charge, during office hours, at the offices of Maribyrnong City Council, corner Hyde and Napier Streets, Footscray.

CHRISTINE WYATT
Deputy Secretary
Planning
Department of Environment, Land, Water and Planning

Planning and Environment Act 1987

MELBOURNE PLANNING SCHEME

Notice of Approval of Amendment

Amendment C297

The Minister for Planning has approved Amendment C297 to the Melbourne Planning Scheme.

The Amendment comes into operation on the date this notice is published in the Government Gazette.

The Amendment amends Schedules 1, 2 and 3 to the Capital City Zone and Schedules 2, 7, 10, 40, 60 and 62 to the Design and Development Overlay, to extend the expiry provisions for the built form interim controls until 31 December 2016.

A copy of the Amendment can be inspected, free of charge, at the Department of Environment, Land, Water and Planning website at www.delwp.vic.gov.au/public-inspection and free of charge, during office hours, at the offices of the Melbourne City Council, Level 3, 240 Little Collins Street, Melbourne.

PYRENEES PLANNING SCHEME

Notice of Approval of Amendment Amendment C39

The Minister for Planning has approved Amendment C39 to the Pyrenees Planning Scheme.

The Amendment comes into operation on the date this notice is published in the Government Gazette.

The Amendment introduces permit exemptions for places affected by the Heritage Overlay in the Avoca and Beaufort heritage precincts in accordance with an Incorporated Plan – 'Pyrenees Planning Scheme Incorporated Plan, Planning Permit Exemptions to Heritage Overlay Precincts HO501 & HO502, February 2015'. The Amendment also amends Clause 21.02-10 – Heritage Planning, References to update the 'Pyrenees Shire Heritage Precinct Study (2001)' reference document to include its December 2014 Addendum.

A copy of the Amendment can be inspected, free of charge, at the Department of Environment, Land, Water and Planning website at www.delwp.vic.gov.au/public-inspection and free of charge, during office hours, at the offices of the Pyrenees Shire Council, Municipal Offices, 5 Lawrence Street, Beaufort; Avoca Visitor Information Centre, 122 High Street, Avoca; and the Beaufort Community Resource/Visitor Information Centre and Library, 72 Neill Street, Beaufort.

LATE NOTICES

Planning and Environment Act 1987

GREATER BENDIGO PLANNING SCHEME

Notice of the Preparation of an Amendment Amendment C224

The Greater Bendigo City Council has prepared Amendment C224 to the Greater Bendigo Planning Scheme.

The Amendment applies to all of the land within the City of Greater Bendigo by making changes to the Municipal Strategic Statement.

The Amendment also specifically affects the following properties:

- 20 Crook Street, Kennington, and adjoining road reserve.
- 1 Booth Street, Golden Square, and 284–288, 290–294, 296–298, 300, 300A and 302 High Street, Golden Square, and adjoining road reserves.

The Amendment proposes to introduce the 'Commercial Land and Activity Centre Strategy (2015)' into the Greater Bendigo Planning Scheme. It proposes changes to the Municipal Strategic Statement (MSS) to guide decision making for economic development and growth in the Greater Bendigo Planning Scheme. The Amendment also proposes 2 zoning changes to reinforce the Activity Centre Hierarchy.

Specifically, the Amendment proposes to:

- rezone land at 20 Crook Street, Kennington, and adjoining road reserve from Commercial 2
 Zone to General Residential Zone:
- rezone land at 1 Booth Street, Golden Square, and land at 284–288, 290–294, 296–298, 300, 300A and 302 High Street, Golden Square, and adjoining road reserves from Commercial 2 Zone to Commercial 1 Zone;
- amend Clauses 21.02 and 21.07 of the MSS to update the key issues and influences section, and economic development objectives, strategies and implementation actions; and
- amend Clause 21.10 of the MSS to include the 'Commercial Land and Activity Centre Strategy (2015)' as a reference document.

You may inspect the Amendment, any documents that support the Amendment and the explanatory report about the Amendment, free of charge, at the following locations: during office hours, at the office of the planning authority, City of Greater Bendigo, Planning and Development Unit, 15 Hopetoun Street, Bendigo; at the City of Greater Bendigo website, www.bendigo.vic.gov. au; and at the Department of Environment, Land, Water and Planning website, www.delwp.vic.gov. au/public-inspection

Any person who may be affected by the Amendment may make a submission to the planning authority about the Amendment. Submissions must be made in writing giving the submitter's name and contact address, clearly stating the grounds on which the Amendment is supported or opposed and indicating what changes (if any) the submitter wishes to make.

Name and contact details of submitters are required for Council to consider submissions and to notify such persons of the opportunity to attend Council meetings and any public hearing held to consider submissions. The closing date for submissions is 4 October 2016. A submission must be sent to the City of Greater Bendigo, Planning and Development Unit, PO Box 733, Bendigo, Victoria 3552.

The planning authority must make a copy of every submission available at its office for any person to inspect, free of charge, for two months after the Amendment comes into operation or lapses.

CRAIG NIEMANN Chief Executive Officer This page was left blank intentionally

SUBORDINATE LEGISLATION ACT 1994 NOTICE THAT STATUTORY RULES ARE OBTAINABLE

Notice is hereby given under section 17(3) of the **Subordinate Legislation Act 1994** that the following Statutory Rules were first obtainable from SAI Global Bookshop, 85 Buckhurst Street, South Melbourne, on the date specified:

101. Statutory Rule: Infringements

Amendment

Regulations 2016

Authorising Act: Infringements

Act 2006

Date first obtainable: 30 August 2016

Code A

102. Statutory Rule: Land Regulations

2016

Authorising Act: Land Act 1958

Date first obtainable: 30 August 2016

Code B

103. Statutory Rule: Building

Amendment (Consumer Protection)

Regulations 2016

Authorising Act: Building Act 1993

Date first obtainable: 30 August 2016

Code B

104. Statutory Rule: Building

Amendment (Construction of Swimming Pools and Spas) Regulations 2016

Authorising Act: Building Act 1993

Date first obtainable: 30 August 2016

Code A

PRICING FOR SPECIAL GAZETTE, PERIODICAL GAZETTE AND VICTORIAN LEGISLATION

Retail price varies according to the number of pages in each Victoria Government Special Gazette, Victoria Government Periodical Gazette and Victorian legislation. The table below sets out the prices that apply.

Price Code	No. of Pages (Including cover and blank pages)	Price*
A	1–16	\$4.00
В	17–32	\$6.00
С	33–48	\$8.20
D	49–96	\$12.90
Е	97–144	\$16.60
F	145–192	\$19.70
G	193–240	\$22.70
Н	241–288	\$24.10
I	289–352	\$27.20
J	353–416	\$31.70
K	417–480	\$36.20
L	481–544	\$42.20
M	545–608	\$48.25
N	609–672	\$53.35
О	673–736	\$60.30
P	737–820	\$66.45
#Q	821–886	\$72.25
#R	887–950	\$77.05
#S	951–1016	\$82.30
#T	1017–1080	\$87.40
#U	1081–1146	\$92.65
#V	1147–1210	\$98.10
#W	1211–1276	\$103.20
#X	1277–1340	\$108.80
#Y	1341–1406	\$113.70

Price Code	No. of Pages (Including cover and blank pages)	Price*
#Z	1407–1470	\$119.05
#ZA	1471–1536	\$124.70
#ZB	1537–1610	\$129.45
#ZC	1611–1666	\$134.90
#ZD	1667–1730	\$140.00
#ZE	1731–1796	\$145.65
#ZF	1797–1860	\$150.90
#ZG	1861–1926	\$155.85
#ZH	1927–1990	\$161.50
#ZI	1991–2056	\$166.60

^{*} All prices include GST

[#] Printed as two volumes

The Victoria Government Gazette is published by Blue Star Print with the authority of the Government Printer for the State of Victoria

© State of Victoria 2016

This publication is copyright. No part may be reproduced by any process except in accordance with the provisions of the Copyright Act.

Address all enquiries to the Government Printer for the State of Victoria Level 2, 1 Macarthur Street Melbourne 3002 Victoria Australia

How To Order				
	Retail & Mail Sales	Victoria Government Gazette Level 5, 460 Bourke Street Melbourne 3000		
		PO Box 1957 Melbourne 3001		
		DX 106 Melbourne		
	Telephone	(03) 8523 4601		
FAX	Fax	(03) 9600 0478		
	email	gazette@bluestargroup.com.au		

Recommended Retail Price \$2.10 (includes GST)