

Victoria Government Gazette

By Authority of Victorian Government Printer

No. G 6 Thursday 9 February 2017

www.gazette.vic.gov.au

TABI	LE OF F	PROVISIONS	
Private Advertisements		Proclamations	148
Dissolution of Partnership Cummings Flavel McCormack	144	Government and Outer Budget Sector Agencies Notices	150
Estates of Deceased Persons		Orders in Council	179
Armstrong Ross Aughtersons Basile & Co. Pty Ltd De Marco Lawyers Dwyer Mahon & Robertson Hall & Wilcox Lawyers Hunt & Hunt Hutchinson Legal Indovino's Lawyers	144 144 144 145 145 145 146	Cemeteries and Crematoria; Crown Land (Reserves); Land	
Kingston Lawyers Pty Ltd Kliger Partners Lawyers Lyttletons Lawyers Michael Flynn QC Oakley Thompson & Co. Perpetual Legal Services Pty Ltd Roberts Beckwith Partners Slater & Gordon Tragear & Harris Lawyers Williams & Lay Lawyers	146 146 146 146 147 147 147 147		

Advertisers Please Note

As from 9 February 2017

The last Special Gazette was No. 23 dated 7 February 2017. The last Periodical Gazette was No. 1 dated 18 May 2016.

How To Submit Copy

- See our webpage www.gazette.vic.gov.au
- or contact our office on 8523 4601 between 8.30 am and 5.30 pm Monday to Friday

VICTORIA GOVERNMENT GAZETTE New Location as from Monday 30 January 2017

Subscribers and Advertisers

Our new contact details are as follows:

Victoria Government Gazette Office Ground Floor, Building 8, 658 Church Street, Richmond 3121

POST

Ground Floor, Building 8, 658 Church Street, Richmond 3121

DX MAIL

DX 106 Melbourne

CONTACT DETAILS

Telephone: (03) 8523 4601

Mobile (after hours): 0419 327 321 Email: gazette@bluestargroup.com.au Website: www.gazette.vic.gov.au

JENNY NOAKES Government Gazette Officer

PRIVATE ADVERTISEMENTS

DISSOLUTION OF PARTNERSHIP

Notice is hereby given that effective 31 October 2016 Avanry Investments Pty Ltd as trustee for The Rispin Lawson Trust, Zenstar Holdings Pty Ltd as trustee for Kaizan Trust and Swishski Pty Ltd as trustee for The Vaspart Trust are no longer partners with LoshKard Nominees Pty Ltd as trustee for The DeBono Practice Trust, Domain Accounting Pty Ltd as trustee for The Domain Accounting Trust, Firebird Management Pty Ltd as trustee for The Firebird Trust, Benica Pty Ltd as trustee for The Hudswell Practice Trust, Silvo Investments Pty Ltd as trustee for The Silvester Investment Trust. No Numbers Pty Ltd as trustee for The Shire Trust, Enlist Methodologies Pty Ltd as trustee for Enlist Methodologies Trust, Profitfusion Pty Ltd as trustee for PTP Trust which trades under the name Cummings Flavel McCormack.

Re: GWENDA DAMON, deceased.

GWENDA DAMON, late of Unit 5, 10 Woodford Place, Korumburra, Victoria, home duties.

Creditors, next-of-kin and others having claims in respect of the estate of the deceased, who died on 5 October 2016, are required by the trustees to send particulars, care of the undermentioned solicitors, by 4 April 2017, after which date the trustees may convey or distribute the assets, having regard only to the claims of which the trustees have notice.

ARMSTRONG ROSS, lawyers, 1693A Burwood Highway, Belgrave 3160.

JOYCE GALLOWAY BUCHANAN, late of 17 Jolimont Road, Forest Hill, Victoria, deceased.

Creditors, next-of-kin and others having claims in respect of the estate of the deceased, who died on 18 November 2016, are required by the trustee, Owen Peake, to send particulars thereof to him, care of the undermentioned solicitors, by 9 April 2017, after which date the trustee may convey or distribute the assets, having regard only to claims of which he then has notice.

AUGHTERSONS, 267 Maroondah Highway, Ringwood, Victoria 3134. Estate RONALD TALBOT HORE, late of 11 Cullen Street, Cohuna, Victoria 3568, deceased.

Creditors, next-of-kin and others having claims in respect of the abovenamed deceased, who died on 4 October 2016, are required by the executors, Kerry Margaret Rees and Kathleen Dawn Phyland, to send particulars of such claims to them, in care of the undermentioned solicitors, within two months from the date of publication of this notice, after which date they will distribute the assets, having regard only to the claims of which they then have notice.

Dated 31 January 2017

BASILE & CO. PTY LTD, legal practitioners, consultants and conveyancers (Vic. and NSW), 46 Wellington Street, Kerang, Victoria 3579. RB:GR:16585

Estate MERVYN JAMES PEACOCK, late of 128 Major Road, Kerang, Victoria, farmer, deceased.

Creditors, next-of-kin and others having claims in respect of the abovenamed deceased, who died on 1 June 2016, are required by the executor, Catherine Anne Peacock, to send particulars of such claims to her, in care of the undermentioned solicitors, within two months from the date of publication of this notice, after which date they will distribute the assets, having regard only to the claims of which they then have notice.

Dated 1 February 2017

BASILE & CO. PTY LTD, legal practitioners, consultants and conveyancers (Vic. and NSW), 46 Wellington Street, Kerang, Victoria 3579. LB:GR:16327

Re: MICHELE PALLADINO, late of 12 Bluebell Crescent, Gowanbrae, Victoria, spraypainter, deceased.

Creditors, next-of-kin and others having claims in respect of the estate of the deceased, who died on 6 October 2016, are required by the trustee, Marilena Cocciardi, to send particulars to the trustee, care of the undermentioned solicitors, within 60 days from the publication hereof, after which date the trustee may convey or distribute the assets, having regard only to the claims of which the trustee has notice.

DE MARCO LAWYERS, 794A Pascoe Vale Road, Glenroy 3046.

Re: DOLORES SAMMUT, late of 11 Heather Avenue, Pascoe Vale, presser, deceased.

Creditors, next-of-kin and others having claims in respect of the estate of the deceased, who died on 20 September 2016, are required by the trustee, Lillian Helen Asciak, to send particulars to the trustee, care of the undermentioned solicitors, within 60 days from the publication hereof, after which date the trustee may convey or distribute the assets, having regard only to the claims of which the trustee has notice.

DE MARCO LAWYERS, 794A Pascoe Vale Road, Glenroy 3046.

Re: Estate of PAULINE BEATRICE COOK, deceased.

Creditors, next-of-kin or others having claims in respect of the estate of PAULINE BEATRICE COOK, late of Grandview Lodge, Wycheproof, in the State of Victoria, retired, deceased, who died on 12 December 2016, are to send particulars of their claim to the executors, care of the undermentioned legal practitioners, by 13 April 2017, after which the executors will distribute the assets, having regard only to the claims of which they then have notice.

DWYER MAHON & ROBERTSON, legal practitioners, Beveridge Dome, 194–208 Beveridge Street, Swan Hill 3585.

Re: Estate of AUDREY JEAN GRANT.

Creditors, next-of-kin or others having claims in respect of the estate of AUDREY JEAN GRANT, late of 97 Murlong Street, Swan Hill, in the State of Victoria, widow, deceased, who died on 14 November 2016, are to send particulars of their claim to the executor, care of the undermentioned legal practitioners, by 18 April 2017, after which the executor will distribute the assets, having regard only to the claims of which he then has notice.

DWYER MAHON & ROBERTSON, legal practitioners, Beveridge Dome, 194–208 Beveridge Street, Swan Hill 3585.

Re: Estate of LAURINE PEGGY WILSON, deceased.

Creditors, next-of-kin or others having claims in respect of the estate of LAURINE PEGGY WILSON, late of Logan Lodge, 29 High Street, Swan Hill, in the State of Victoria, widow, deceased, who died on 29 December 2016, are to send particulars of their claim to the executors, care of the undermentioned legal practitioners, by 10 April 2017, after which the executors will distribute the assets, having regard only to the claims of which they then have notice.

DWYER MAHON & ROBERTSON, legal practitioners, Beveridge Dome, 194–208 Beveridge Street, Swan Hill 3585.

Re: MARY JUNE JACKSON, also known as June Jackson, deceased.

Creditors, next-of-kin and others having claims in respect of the estate of the deceased, who died on 30 August 2016, are required by the personal representatives, Carolyn Angela Jackson, Nigel Harry Anthony Jackson, and Christopher Steven Nevil Jackson, to send particulars to the personal representatives, care of its below lawyers, by 10 April 2017, after which date the personal representatives may convey or distribute the assets, having regard only to the claims of which it has notice.

HALL & WILCOX LAWYERS, Level 11, Rialto South Tower, 525 Collins Street, Melbourne 3000.

Trustee Act 1958

SECTION 33 NOTICE

Notice to Claimants

GAVIN ROY CRAWFORD, late of Kew Gardens Aged Care, 22–24 Gellibrand Street, Kew, Victoria, retired, deceased.

Creditors, next-of-kin and others having claims in respect of the estate of the deceased, who died on 23 November 2016, are required by Equity Trustees Limited, of Level 2, 575 Bourke Street, Melbourne, Victoria, the executor of the estate of the deceased, to send particulars of their claims by 10 April 2017, after which date the executor may convey or distribute the assets, having regard only to the claims of which it then has notice.

HUNT & HUNT, lawyers, Level 5, 114 William Street, Melbourne, Victoria 3000. Ref.: 9615823 Re: ROELOF KLAAS, late of 63 Williamson Street, Tootgarook, Victoria.

Creditors, next-of-kin and others having claims in respect of the estate of the deceased, who died on 23 October 2016, are required by the trustee, Sonja Begbie, to send particulars to her, care of the undersigned, by 11 April 2017, after which date the trustee may convey or distribute the assets, having regard only to the claims of which she then has notice.

HUTCHINSON LEGAL.

12 Warrandyte Road, Ringwood, Victoria 3134.

Re: FREDERICK COLMAN SHILLABEER, late of 109 Cinerama Crescent, McCrae, Victoria 3938, retired, deceased.

Creditors, next-of-kin and others having claims in respect of the estate of the abovenamed deceased, who died on 9 June 2016, are required by the trustee, Eileen Mary Lillie, to send particulars of their claim to the undermentioned firm within two months from the date of publication of this notice, after which the trustee will convey or distribute the assets, having regard only to the claims of which she then has notice.

INDOVINO'S LAWYERS, Level 2, 530 Lonsdale Street, Melbourne 3000.

Re: GRACE INEZ SKIPPER, late of 9–15 Brindisi Street, Mentone, Victoria, retired, deceased.

Creditors, next-of-kin and others having claims in respect of the estate of GRACE INEZ SKIPPER, deceased, who died on 5 November 2016, are required by the trustees, Carolyn Ann Barrett and Gail Alison Crombie, to send particulars of their claim to the undermentioned firm by 7 April 2017, after which date the trustees will convey or distribute assets, having regard only to the claims of which they then have notice.

KINGSTON LAWYERS PTY LTD, barristers and solicitors, 8 Station Road, Cheltenham, Victoria 3192.

RONALD BENJAMIN EVERINGHAM, late of 4/9 Service Street, Hampton, Victoria 3188, retired, deceased.

Creditors, next-of-kin and all others having claims in respect of the estate of the deceased, who died on 31 July 2016, are required by the executors, Richard Everingham and Robert Everingham, to send particulars of such claims

to the executors, care of the undermentioned solicitors, within 60 days from the publication hereof, after which date the executors will distribute the assets, having regard only to the claims of which the executors have notice.

KLIGER PARTNERS LAWYERS, Level 2, 280 Queen Street, Melbourne 3000.

RUSSELL STANLEY PRESTON, late of Unit 6, 133 Aberdeen Street, Newtown, Victoria 3220, retail manager, deceased.

Creditors, next-of-kin and all others having claims in respect of the estate of the deceased, who died on 17 December 2014, are required by the executors, Peter Anthony Preston, Pauline Ann McLean, and Christine Mary Preston, to send particulars of such claims to the executors, care of the undermentioned solicitors, within 60 days from the publication hereof, after which date the executors will distribute the assets, having regard only to the claims of which the executors have notice.

KLIGER PARTNERS LAWYERS, Level 2, 280 Queen Street, Melbourne 3000.

MICHELLE MAREE ROGERS, late of 7/71–75 Centre Dandenong Road, Dingley, Victoria, child care worker, deceased.

Creditors, next-of-kin and others having claims in respect of the estate of the deceased, who died on 1 November 2016, are required by the executor Robyn Ann Todd, to send particulars to her, care of the undermentioned solicitors, by a date not later than two months from the date of publication hereof, after which date the executor may convey or distribute the assets, having regard only to the claims of which she then has notice.

LYTTLETONS LAWYERS, 2/128 Centre Dandenong Road, Dingley 3172.

JEAN VERONICA FLYNN, late of 90 Gleeson Drive, Bundoora, Victoria, deceased.

Creditors, next-of-kin and others having claims in respect of the estate of the abovenamed deceased, who died on 6 July 2016, are required by the personal representative, Michael Thomas Flynn, of 205 William Street, Melbourne, to send particulars to him by 16 April 2017, after which

date the personal representative may convey or distribute the assets, having regard only to the claims of which he then has notice.

MICHAEL FLYNN QC, List B, Owen Dixon Chambers West, 205 William Street, Melbourne, Victoria 3000.

JAMES STANLEY PHILLIPS, also known as James Phillips, late of 4 Banool Court, Blackburn South, Victoria, retired accountant, deceased.

Creditors, next-of-kin and others having claims in respect of the estate of the deceased, who died on 15 October 2013, are required by the executor and trustee, Russell Stanley Phillips, financial planner, care of Oakley Thompson & Co., solicitors of Level 17, 459 Collins Street, Melbourne, Victoria 3000 (Attention: Malcolm Burrell), to send particulars to him by 13 April 2017, after which date the trustee may convey or distribute the assets, having regard only to the claims of which he then has notice.

Dated 9 February 2017

ALEXANDER JOHN McMILLAN, late of Mountain View Aged Care, 279–293 Goyder Street, corner Goyder Street and Leahy Close, Narrabundah, Australian Capital Territory, retired civil engineer, deceased.

Creditors, next-of-kin and others having claims in respect of the estate of the deceased, who died on 18 October 2016, are required by Perpetual Trustee Company Limited, ACN 000 001 007, of 35/525 Collins Street, Melbourne, Victoria, the executor, to send particulars to it by 20 April 2017, after which date it may convey or distribute the assets, having regard only to the claims of which it then has notice.

PERPETUAL LEGAL SERVICES PTY LTD, 35/525 Collins Street, Melbourne, Victoria 3000.

Re: JOHN CHARLES ANDERSON, deceased.

Creditors, next-of-kin and others having claims in respect of the estate of the deceased, who died on 25 November 2016, are required by the trustee, Jennifer Slattery, to send particulars of such claims to her, in care of the below mentioned lawyers, by 10 April 2017, after which date the trustee may convey or distribute

the assets, having regard only to the claims of which she then has notice.

ROBERTS BECKWITH PARTNERS, lawyers, 16 Blamey Place, Mornington, Victoria 3931.

GORDON JAMES BERRY, late of 36 Severn Street, Newport, deceased.

Creditors, next-of-kin and others having claims in respect of the estate of the deceased, who died on 10 August 2016, are required by the personal legal representative, Russell Warren Berry, to send particulars to him, care of the undermentioned solicitors, by 23 February 2017, after which date the personal representative may convey or distribute the assets, having regard only to the claims of which he then has notice.

SLATER & GORDON, solicitors, 100 Paisley Street, Footscray, Victoria 3011.

Re: IRA JOSEPHINE REYNOLDS, late of 70 Lowe Street, Ararat, Victoria 3377, retired, deceased.

Creditors, next-of-kin and others having claims in respect of the estate of the deceased, who died 30 September 2016, are required by the executor, Lois Judith Reynolds, to send particulars to her, care of the undermentioned solicitors, by 11 April 2017, after which date the executor may convey and distribute the assets, having regard only to the claims of which she then has notice.

TRAGEAR & HARRIS LAWYERS, 1/23 Melrose Street, Sandringham 3191.

MARILYN CONSTANCE HAGE, late of 21 Sunset Avenue, Olinda, Victoria 3788, retired, deceased.

Creditors, next of kin and others having claims in respect of the estate of the abovenamed deceased, who died on 28 May 2016, are required by Beverley Joan Cox and Stephanie Kate Gotlib, the executors of the Will of the deceased, to send particulars of their claims to them, care of the undermentioned solicitors, by 16 April 2017, after which date the executors will convey or distribute the estate, having regard only to the claims of which they then have notice.

Dated 3 February 2017

WILLIAMS & LAY LAWYERS, lawyers, 13 Castella Street, Lilydale, Victoria 3140. PO Box 125, Lilydale, Victoria 3140. Ph: (03) 9737 6100, Fax: (03) 9737 6155. MW:16/4668. Contact Margaret Williams.

PROCLAMATIONS

Land Act 1958

PROCLAMATION OF ROADS

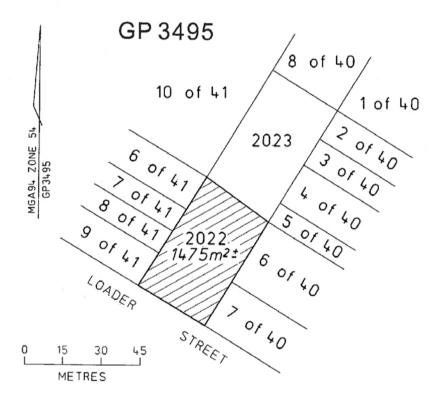
I, Linda Dessau, Governor of Victoria with the advice of the Executive Council and under section 25(3)(c) of the Land Act 1958 proclaim as roads the following land:

MUNICIPAL DISTRICT OF THE MACEDON RANGES SHIRE COUNCIL

BURKE – The land being Crown Allotment 2013, Parish of Burke as shown on Original Plan No. OP123831 lodged in the Central Plan Office of the Department of Environment, Land, Water and Planning. – (0507122)

MUNICIPAL DISTRICT OF THE GOLDEN PLAINS SHIRE COUNCIL

SMYTHESDALE – The land being Crown Allotment 2022, Township of Smythesdale, Parish of Smythesdale as indicated by hatching on plan GP 3495 hereunder. – (GP3495) – (2008054)



This Proclamation is effective from the date on which it is published in the Government Gazette. Given under my hand and the seal of Victoria on 7 February 2017

(L.S.)

LINDA DESSAU

The Honourable Linda Dessau AC

Governor

By Her Excellency's Command

HON LILY D'AMBROSIO MP

Minister for Energy Environment and Climate Change

Land Act 1958

PROCLAMATION OF ROAD

I, Linda Dessau, Governor of Victoria with the advice of the Executive Council and under section 25(3)(c) of the Land Act 1958 proclaim as road the following land:

MUNICIPAL DISTRICT OF THE GLENELG SHIRE COUNCIL

GORAE – The land being Crown Allotment 2030, Parish of Gorae as shown on Original Plan No. OP123708 lodged in the Central Plan Office of the Department of Environment, Land, Water and Planning.

File Ref: 03L2-4888

This Proclamation is effective from the date on which it is published in the Government Gazette. Given under my hand and the seal of Victoria on 7 February 2017

(L.S.)

LINDA DESSAU
The Honourable Linda Dessau AC
Governor
By Her Excellency's Command
HON LILY D'AMBROSIO MP

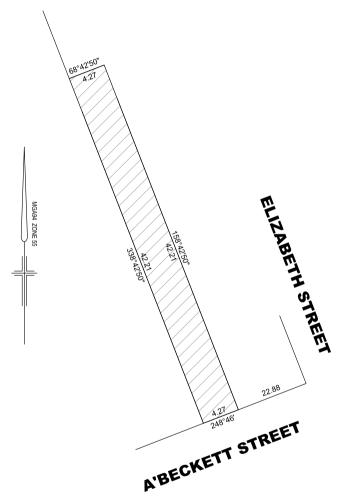
Minister for Energy Environment and Climate Change

GOVERNMENT AND OUTER BUDGET SECTOR AGENCIES NOTICES

MELBOURNE CITY COUNCIL

Public Highway Declaration

Pursuant to section 204(1) of the **Local Government Act 1989** (Act), the Melbourne City Council declares the road shown hatched on the plan hereunder as a public highway for the purposes of the Act.

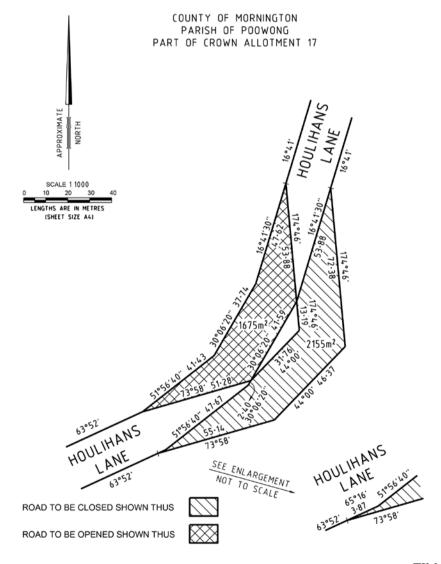


SOUTH GIPPSLAND SHIRE COUNCIL

Road Deviation, Exchange and Public Highway Declaration –
Part Houlihans Lane, Poowong

Council at its meeting on 14 December 2016 resolved, pursuant to sections 223, 204, 206, 207A, 207E and Schedule 10, Clause 2 of the **Local Government Act 1989** to:

- 1. deviate part of Houlihans Lane, Poowong, described as part Crown Allotment 17, Parish of Poowong, with an area of 1,675 m² shown cross-hatched in the plan below and declare this area of 1,675 m² as a public highway; and
- 2. exchange the former road being part of Houlihans Lane, Poowong, with an area of 2,155 m² shown hatched in the plan below for the 1,675 area of land owned by the adjoining landowner.



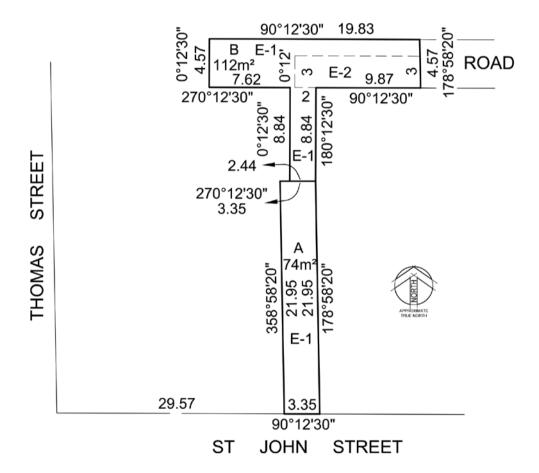
TIM TAMLIN Chief Executive Officer South Gippsland Shire Council

STONNINGTON CITY COUNCIL

Road Discontinuance

Stonnington City Council on 22 November 2016 and acting under Clause 3 of Schedule 10 to the **Local Government Act 1989** resolved to discontinue and sell the roads abutting St John Street, Windsor, being part of the land contained in Certificate of Title Volume 289 Folio 708 and all of the land contained in Certificate of Title Volume 363 Folio 418, and shown marked as Lots A and B on the plan below (Roads).

The Roads are to be sold subject to any right, power or interest held by Stonnington City Council in connection with any drains or pipes under the control of that authority in that part of the Roads shown as E-2 and South East Water in connection with any sewer, drains or pipes under the control of that authority in that part of the Roads shown as E-1 and E-2, on the plan below.



WARREN ROBERTS Chief Executive Officer

Planning and Environment Act 1987 BASS COAST PLANNING SCHEME

Notice of the Preparation of an Amendment Amendment C147

The Bass Coast Shire Council has prepared Amendment C147 to the Bass Coast Planning Scheme.

The land affected by the Amendment is all land within the residential, commercial, mixed use and industrial zones.

The Amendment proposes to introduce a public open space contribution requirement of 5% under the Schedule to Clause 52.01 on all subdivision of three or more lots, amend Clause 21.02 to include objectives and strategies pertaining to public open space contributions and introduce the 'Open Space Plan Review 2016' as a reference document at Clause 21.10.

You may inspect the Amendment, any documents that support the Amendment and the explanatory report about the Amendment, free of charge, at the following locations: during office hours, at the office of the planning authority, Bass Coast Shire Council, 76 McBride Avenue, Wonthaggi, Victoria 3995; and at the Department of Environment, Land, Water and Planning website, www.delwp.vic.gov.au/public-inspection

Any person who may be affected by the Amendment may make a submission to the planning authority about the Amendment. Submissions must be made in writing giving the submitter's name and contact address, clearly stating the grounds on which the Amendment is supported or opposed and indicating what changes (if any) the submitter wishes to make.

Name and contact details of submitters are required for Council to consider submissions and to notify such persons of the opportunity to attend Council meetings and any public hearing held to consider submissions. The closing date for submissions is 10 March 2017. A submission must be sent to the Bass Coast Shire Council 76 McBride Avenue, Wonthaggi, Victoria 3995.

The planning authority must make a copy of every submission available at its office for any person to inspect, free of charge, for two months after the Amendment comes into operation or lapses.

JODI KENNEDY

Manager Strategic Planning and Development

Planning and Environment Act 1987 GREATER GEELONG PLANNING SCHEME

Notice of the Preparation of an Amendment to a Planning Scheme and Notice of an Application for Planning Permit Given Under Section 96C of the

Planning and Environment Act 1987

Amendment C356

Planning Permit Application PP1027/2016

The land affected by the Amendment is 42–44 Ponds Drive and 60 Forest Road North, Lara

The land affected by the application is 42–44 Ponds Drive, Lara.

The Amendment proposes to rezone part of the land from Urban Floodway Zone to General Residential Zone Schedule 1 and apply a Special Building Overlay to portions of both properties.

The application is for a permit to subdivide the land into 5 lots and construct four 2-storey dwellings.

The person who requested the Amendment/ permit is Tract Consultants on behalf of Angelo Martucci

You may inspect the Amendment, any documents that support the Amendment and the explanatory report about the Amendment, free of charge, at the following locations: during office hours, at Greater Geelong City Council, Brougham Street Customer Service Centre, Ground Floor, 100 Brougham Street, Geelong – 8.00 am to 5.00 pm weekdays; 'Amendments' section of the City's website, www.geelongaustralia.com.au/amendments; and at the Department of Environment, Land, Water and Planning website, www.delwp.vic.gov.au/public-inspection

Any person who may be affected by the Amendment may make a submission to the planning authority. Submissions must be made in writing giving the submitter's name and contact address, clearly stating the grounds on which the Amendment is supported or opposed and indicating what changes (if any) the submitter wishes to make.

Name and contact details of submitters are required for Council to consider submissions and to notify such persons of the opportunity to attend Council meetings and any public hearing held to consider submissions. In accordance with the **Planning and Environment Act 1987**, Council must make available for inspection a copy of any submissions made.

The planning authority must make a copy of every submission available at its office for any person to inspect, free of charge, until the end of two months after the Amendment comes into operation or lapses.

The closing date for submissions is Monday 13 March 2017.

Submissions must be in writing and sent to: The Coordinator, Strategic Implementation Unit, City of Greater Geelong, PO Box 104, Geelong, Victoria 3220; or by email to strategicplanning@geelongcity.vic.gov.au; or lodged online at www.geelongaustralia.com.au/amendments

For further information call the Strategic Implementation Unit on 5272 4820.

PETER SMITH Coordinator Strategic Implementation



Planning and Environment Act 1987 MARIBYRNONG PLANNING SCHEME Notice of the Preparation of an Amendment Amendment C124

The Maribyrnong City Council has prepared Amendment C124 to the Maribyrnong Planning Scheme.

The land affected by the Amendment is 142 Ashley Street, Maidstone.

The Amendment proposes to:

- rezone the land from Commercial 2 Zone (C2Z) to Mixed Use Zone (MUZ);
- apply the Design and Development Overlay (DDO13);
- apply the Environmental Audit Overlay (EAO);
- rezone a disused road reserve to part Mixed Use Zone (MUZ) and part General Residential Zone (GRZ1); and
- amend Clause 22.12 (Reference Documents) to incorporate a Reference Document.

You may inspect the Amendment, any documents that support the Amendment and the explanatory report about the Amendment, free of charge, at the following locations:

during office hours, at an office of the planning authority, Maribyrnong City Council, including: Footscray Town Hall – corner of Napier and Hyde Streets, Footscray; Braybrook Library – 107–109 Churchill Avenue, Braybrook; West Footscray Library – 539 Barkly Street, West Footscray; and the Department of Environment, Land, Water and Planning website, www.delwp.vic.gov.au/public-inspection

Any person who may be affected by the Amendment may make a submission to the planning authority about the Amendment. Submissions must be made in writing giving the submitter's name and contact address, clearly stating the grounds on which the Amendment is supported or opposed and indicating what changes (if any) the submitter wishes to make.

Name and contact details of submitters are required for Council to consider submissions and to notify such persons of the opportunity to attend Council meetings and any public hearing held to consider submissions. The closing date for submissions is Tuesday 14 March 2017. A submission must be sent to either: post – Maribyrnong City Council, City Strategy Amendment C124, PO Box 58, Footscray, Victoria 3011; email – amendmentc124@ maribyrnong.vic.gov.au; or online – www. yourcityyourvoice.com.au

The planning authority must make a copy of every submission available at its office for any person to inspect, free of charge, for two months after the Amendment comes into operation or lapses.

CELIA HADDOCK Acting Chief Executive Officer

Creditors, next-of-kin and others having claims against the estate of any of the undermentioned deceased persons are required to send particulars of their claims to State Trustees Limited, ABN 68 064 593 148, of 1 McNab Avenue, Footscray, Victoria 3011, the personal representative, on or before 12 April 2017, after which date State Trustees Limited may convey or distribute the assets, having regard only to the claims of which State Trustees Limited then has notice.

ALIKAKOS, Kalki, late of Auburn House, 98–100 Camberwell Road, Hawthorn East, Victoria 3123, deceased, who died on 20 November 2016.

BRAMICH, Elizabeth Dianne Amy, late of Andrina Nursing Home, 80 William Road, Carrum Downs, Victoria 3201, deceased, who died on 25 September 2016.

DUNN, George Leslie Victor, late of Regis Aged Care, 279 Lillian Avenue, Salisbury, Queensland 4107, deceased, who died on 9 December 2016.

FITZSIMONS, Anthony Michael, late of Unit 94, Hastings Cove Retirement Village, 2034 Frankston–Flinders Road, Hastings, Victoria 3915, deceased, who died on 18 September 2016.

HANNAH, Valda Isabel, late of Unit 16, Eureka Village Hostel, 40 Balmoral Drive, Ballarat East, Victoria 3350, deceased, who died on 15 September 2016.

HUGHES, George Wilson, late of Buckland House Nursing Home, 53 Highett Street, Mansfield, Victoria 3722, deceased, who died on 6 December 2016.

Dated 1 February 2017

Creditors, next-of-kin and others having claims against the estate of any of the undermentioned deceased persons are required to send particulars of their claims to State Trustees Limited, ABN 68 064 593 148, of 1 McNab Avenue, Footscray, Victoria 3011, the personal representative, on or before 14 April 2017, after which date State Trustees Limited may convey or distribute the assets, having regard only to the claims of which State Trustees Limited then has notice.

CASSER, Elayne, late of Unit 4, 180 Holden Street, Fitzroy North, Victoria 3068, deceased, who died on 28 November 2016.

COLLIS, James Raymond, late of Unit 1, 6 River Street, Richmond, Victoria 3121, deceased, who died on 5 December 2016.

COTTER, Bernadette Therese, late of Royal Avenue Retirement Lodge, 46–48 Royal Avenue, Essendon North, Victoria 3041, deceased, who died on 5 August 2016.

DEBEER, Gregory, late of Unit 2, 19 Wexham Road, Windsor, Victoria 3181, deceased, who died on 17 November 2016.

HOSKIN, John, late of 37 O'Neills Road, Melton, Victoria 3337, deceased, who died on 22 December 2016. LEWIS, Miriam, late of HammondCare, 294 Kooyong Road, Caulfield, Victoria 3162, deceased, who died on 1 December 2016.

Dated 3 February 2017

Associations Incorporation Reform Act 2012 SECTION 138

I, David Joyner, Deputy Registrar of Incorporated Associations, under delegation provided by the Registrar, hereby give notice that an application for the voluntary cancellation of incorporation, pursuant to section 136 of the Act, has been received by the Registrar from each of the associations mentioned below:

Australian Small Business Association Inc.; Casey Calisthenics College Incorporated.; Croatian Cultural Festival Inc.; Dandenong and District Benevolent Society Inc.; Dover St Preschool Centre Inc.; Empowerment Forums Inc.; Friends of the Old Beechworth Gaol Incorporated; Glendal Pre-school Association Inc.; Indian Friends of Labor Inc.; Karingal Residents Association Inc.; Northwest4 Inc.; Our Connection Inc.; Save Beechworth Heritage Inc.; South Gippsland Fly Fishers Inc.; Steiglitz Historical Society Inc.

I further advise that unless a person makes a written objection to cancellation to the Registrar within 28 days of the date of this notice, I intend to cancel the incorporation of the incorporated associations mentioned above.

Dated 9 February 2017

DAVID JOYNER
Deputy Registrar of
Incorporated Associations
GPO Box 4567
Melbourne, Victoria 3001

Cemeteries and Crematoria Act 2003

SECTION 43(2)

Declaration That Cemetery Trust Fees Are to be Increased

I, Bryan Crampton, as Delegate of the Secretary to the Department of Health and Human Services for the purposes of section 43(2) of the Cemeteries and Crematoria Act 2003, declare that all cemetery trust fees of \$50 or more will increase by 1.5 per cent

in accordance with movements in the 'All Groups Consumer Price Index Number (for Melbourne)', as published by the Australian Bureau of Statistics.

This declaration will take effect on 1 July 2017.

Dated 2 February 2017

BRYAN CRAMPTON Manager Cemeteries and Crematoria Regulation Unit

Cemeteries and Crematoria Act 2003

SECTION 41(1)

Notice of Approval of Cemetery Trust Fees and Charges

I, Bryan Crampton, as Delegate of the Secretary to the Department of Health and Human Services for the purposes of section 40(2) of the Cemeteries and Crematoria Act 2003, give notice that I have approved the scales of fees and charges fixed by the following cemetery trusts.

The approved scales of fees and charges will take effect from the date of publication of this notice in the Victoria Government Gazette and will be published on the internet.

The fees will be published on the internet at http://www.health.vic.gov.au/cemeteries

The Greendale Cemetery Trust

Dated 2 February 2017

BRYAN CRAMPTON
Manager
Cemeteries and Crematoria
Regulation Unit

County Court Act 1958

COUNTY COURT SITTINGS 2017

Notice is given of the sitting of the County Court of Victoria to be held at each of the undermentioned places to commence on 1 January 2017:

Bairnsdale, Ballarat, Bendigo, Geelong, Horsham, Morwell, Mildura, Sale, Wangaratta, Warrnambool, Wodonga.

> PETER KIDD Chief Judge of the County Court of Victoria

County Court Act 1958

NOTICE OF KOORI COURT VENUES 2017

Pursuant to section 4A(3) of the **County Court Act 1958**, I direct that the Koori Court Division of the County Court of Victoria sit and act at the following venues:

Bairnsdale, Latrobe Valley, Melbourne, Mildura, Sale.

PETER KIDD Chief Judge County Court of Victoria

Human Tissue Act 1982

AUTHORISATION OF A SCHOOL OF ANATOMY

Australian Catholic University (Aquinas Campus) Ballarat

I, Jill Hennessy, Minister for Health, acting under section 35(4) of the **Human Tissue Act 1982**, by this notice authorise the carrying out of anatomical examinations and the teaching and study of the anatomy of the whole of the human body, at the School of Physiotherapy, Australian Catholic University (Aquinas Campus) Ballarat, at 1200 Mair Street, Ballarat, Victoria 3350, not being a place in a prescribed institution.

The authorisation has effect from the date this notice is published in the Government Gazette.

Dated 30 January 2017

HON. JILL HENNESSY MP Minister for Health

Local Government Act 1989

Section 125

NOTICE

I, Lisa Neville, Acting Minister for Local Government, pursuant to section 125(4) of the **Local Government Act 1989**, hereby fix the date by which Victorian Councils must approve a Council Plan in respect of the 2017–18 financial year, as 31 August 2017.

Dated 25 January 2017

HON. LISA NEVILLE MP Acting Minister for Local Government

Drugs, Poisons and Controlled Substances Act 1981

NOTICE REGARDING THE AMENDMENT, COMMENCEMENT AND AVAILABILITY OF THE POISONS CODE

I, Jill Hennessy, Minister for Health, give notice that the Poisons Code, prepared under sections 12 and 12E of the **Drugs, Poisons and Controlled Substances Act 1981** (the Act), will be amended.

The Poisons List within the Poisons Code includes (a) a list of Schedule 1 poisons, (b) a list of any of the substances in Schedule 1 of the Poisons List or Schedules 2 to 9 of the Poisons Standard or the Appendices to the Poisons Standard that are not for general sale by retail, and (c) a list of exemptions from Schedule 1 of the Poisons List or Schedules 2 to 9 of the Poisons Standard.

The amendment will:

(1) Add the following new entries to the Poisons Code, Poisons List, Chapter 1, Part 2 – List of substances that are not for general sale by retail:

New entries

The amendment will enable the Azo dyes that are derivatives by diazotisation of any of the following substances:

p-aminoazobenzene (CAS No. 60-09-3)

o-aminoazotoluene (CAS No. 97-56-3)

o-anisidine (CAS No. 90-04-0)

p-chloroaniline (CAS No. 106-47-8)

4-chloro-o-toluidine (CAS No. 95-69-2)

6-methoxy-m-toluidine (p-cresidine) (CAS No. 120-71-8)

2-naphthylamine (CAS No. 91-59-8)

5-nitro-o-toluidine (CAS No. 99-55-8)

2,4-toluenediamine (CAS No. 95-80-7)

o-toluidine (CAS No. 95-53-4)

2,4,5-trimethylaniline (CAS No. 137-17-7)

and

the benzidine-based azo dye C.I. Direct Orange 1 (CAS No. 54579-28-1)

to be prohibited from retail sale when they are Schedule 7 poisons, in line with regulation in other Australian States and Territories.

(2) Amend the following existing entry in the Poisons Code, Poisons List, Chapter 1, Part 2 – List of substances that are not for general sale by retail, by including:

SPECIAL SCHEDULE 7 SUBSTANCES, the following –

the substances listed in Schedule 10 of Part 4 of the Poisons Standard as in force from time to time.

- 3) Correct the Poisons Code, Poisons List, Chapter 1, Part 3 Exemptions, to ensure that those substances exempted from the Poisons Standard are also exempted from the Poisons Code by including the following new entry:
 - 1.3 A substance is not included in a Schedule of the Poisons Standard in the circumstances described in items (h), (i), (j) and (k) of paragraph 1(2) of Part 1 and Appendices A and G of Part 5 of the Poisons Standard as in force from time to time.

The date fixed for the inclusion of the amendments is 9 February 2017.

The Poisons Code may be inspected free of charge during normal business hours at the Department of Health and Human Services, 50 Lonsdale Street, Melbourne 3000, or can be obtained directly from the Department of Health and Human Services. Contact the Duty Officer on phone 1300 364 545 or the Department of Health and Human Services website, https://www2.health.vic.gov.au/public-health/drugs-and-poisons/drugs-poisons-legislation/poisons-code

HON. JILL HENNESSY MP Minister for Health

Marine Safety Act 2010

NOTICE OF BOATING ACTIVITY EXCLUSION ZONE

Parks Victoria, the waterway manager for Lake Moodemere, hereby gives notice under section 208(2) of the **Marine Safety Act 2010** that all persons and vessels not registered to take part in the 2017 Moodemere Slalom Classic event are prohibited from entering and remaining in the waters of Lake Moodemere 180 metres north of the boat ramp to an area delineated by yellow buoys at Picnic Point.

The exclusion zone takes effect between 7.00 am and 8.00 pm on 17–19 February 2017. Dated 30 January 2017

BY ORDER OF PARKS VICTORIA

Marine Safety Act 2010

NOTICE OF BOATING ACTIVITY EXCLUSION ZONE

Parks Victoria as the waterway manager for the Maribyrnong River upstream of Shepherds Bridge and the Yarra River upstream of the port waters of the Port of Melbourne, hereby gives notice under section 208(2) of the **Marine Safety Act 2010** that persons and vessels not associated with the Dragon Boat Chinese New Year Regatta being held in the Maribyrnong River between Fisher Parade and Maribyrnong Road on Sunday 12 February 2017, and the Dragon Boat Corporate and Community Regatta being held in Victoria Harbours Southern Arm opposite Etihad Stadium on Saturday 18 February 2017, are prohibited from entering and remaining in the waters marked on land by signs and flags and buoys in the water.

Dated 3 February 2017

BY ORDER OF PARKS VICTORIA

Marine Safety Act 2010

Section 208(2)

NOTICE OF BOATING ACTIVITY EXCLUSION ZONE

Gannawarra Shire Council, as the declared waterway manager for the waters of Gunbower Creek, hereby gives notice under section 208(2) of the **Marine Safety Act 2010** that all persons and vessels not registered to take part in the 2017 Cohuna Bridge to Bridge Challenge by Cohuna Lions Club, are prohibited from entering and remaining in the waters of Gunbower Creek as detailed below.

The exclusion zones take effect from:

- 4.00 pm to 6.00 pm on Saturday 4 March 2017 from Cohuna township bridge to the Goulburn Murray Water Weir located in the Cohuna township, and
- 9.00 am to 1.00 pm on Sunday 5 March 2017 from Daltons Bridge to the Cohuna township bridge.

BY ORDER OF GANNAWARRA SHIRE COUNCIL

Geographic Place Names Act 1998

NOTICE OF REGISTRATION OF GEOGRAPHIC NAMES

The Registrar of Geographic Names hereby gives notice of the registration of the undermentioned place names.

Localities:

Change Request Number	Naming Authority	Affected Localities	Location
79963	Melton City Council	Harkness (New locality)	The northern boundary of Harkness will align with the northern boundary of MacPherson Park, extending south along Bulmans Road, turning westbound along the centreline of Porteous Road, continuing along the northern property boundary of 2–92 Harkness Road to Djerriwarrh Creek. The western boundary extends southbound along Djerriwarrh Creek to the northern property boundary of 127–175 Hardys Road. The southern boundary extends eastbound from the northern property boundary of 127–175 Hardys Road, extending along the centreline of Hardys Road. Turning southbound along Harkness Road until the southern property boundary of 397–435 Harkness Road, the southern boundary continues eastbound, meeting and continuing along the centreline of Sovereign Boulevard. Progressing northwards along the centreline of Bulmans Road until Centenary Avenue. Then continuing along the centreline of Centenary Avenue eastbound to Coburns Road. The eastern boundary with Kurunjang remains unchanged. For further details see map at www.delwp.vic.gov.au/namingplaces
79979	Melton City Council	Weir Views (New locality)	The northern boundary of Weir Views will extend westbound from Toolern Creek aligning with the northern property boundaries of 180–238 and 179–253 Exford Road, extending northbound along Rees Road, continuing westbound along the southern property boundary of 131 Rees Road to the railway line, aligning with the existing southern boundary of Brookfield. The south-western boundary shares the existing boundary of Exford and Mount Cottrell which remains unchanged. The eastern boundary extends northbound along the centreline of Toolern Creek from the existing boundary of Mount Cottrell, extending to the north-east property boundary 180–238 Exford Road. For further details see map at www.delwp.vic.gov.au/namingplaces

Change Request Number	Naming Authority	Affected Localities	Location
79980	Melton City Council	Cobblebank (New locality)	The northern boundary of Cobblebank will align with the centreline of the Western Freeway extending from Mount Cottrell Road to Toolern Creek. The western boundary will extend southbound from the Western Freeway along Toolern Creek until Bridge Road. The southern boundary will extend eastbound along the centrelines of Bridge Road, turning southbound along Ferris Road, continuing eastbound along Alfred Road to Mount Cottrell Road. The eastern boundary will extend north along Mount Cottrell Road until the Western Freeway. For further details see map at www.delwp.vic.gov.au/namingplaces
79981	Melton City Council	Strathtulloh (New locality)	The northern boundary of Strathtulloh will extend from Mount Cottrell Road westbound along centrelines of Alfred Road, turning northbound along Ferris Road, continuing westbound along the centreline of Bridge Road to Toolern Creek. The western boundary will extend southbound along the Toolern Creek until the boundary with Mount Cottrell. The southern boundary will align with the existing boundary of Mount Cottrell. The eastern boundary will extend from Greigs Road northbound along Mount Cottrell Road until Alfred Road. For further details see map at www.delwp.vic.gov.au/namingplaces
79982	Melton City Council	Thornhill Park (New locality)	The northern boundary of Thornhill Park will align with the Western Freeway, extending westbound from Paynes Road to Mount Cottrell Road. The western boundary will be aligned with Mount Cottrell Road extending from the Western Freeway southbound towards the intersection of Greigs Road and the unformed road reserve between Greigs Road and Harrison Road. The southern boundary will be aligned with the centreline of the unformed road reserve between Greigs Road and Harrison Road. The eastern boundary will extend northbound along the centrelines of Faulkners Road from Harrison Road to Greigs Road, extending eastbound on Greigs Road to Paynes Road, continuing northbound on Paynes Road to the Western Freeway. For further details see map at www.delwp.vic.gov.au/namingplaces

Change Request Number	Naming Authority	Affected Localities	Location
79983	Melton City Council	Grangefields (New locality)	The northern boundary of Grangefields will be aligned with the centreline of Kororoit Creek, extending westbound from Leakes Road until the Melton Highway, continuing west along Melton Highway until Mount Cottrell Road. The western boundary will extend southbound along Mount Cottrell Road from Melton Highway until the Western Freeway. The southern boundary will be aligned with the Western Freeway extending south-east from Mount Cottrell Road to Leakes Road. The eastern boundary will extend northbound from the Western Freeway to Kororoit Creek along Leakes Road. For further details see map at www.delwp.vic.gov.au/namingplaces
79985	Melton City Council	Bonnie Brook (New locality)	The northern boundary of Bonnie Brook will align with the Melton Highway, extending west from Plumpton Road to Kororoit Creek. The western and southern boundaries will align with Kororoit Creek, extending southbound from Melton Highway to the south western property boundary of 111–159 Vere Court. The eastern boundary will align with the western property boundaries of 111–159 Vere Court and 1331–1361 Taylors Road, extending northbound to Taylors Road. The eastern boundary will extend east along the centrelines of Taylors Road continuing northbound on Plumpton Road until the Melton Highway. For further details see map at www.delwp.vic.gov.au/namingplaces
79986	Melton City Council	Aintree (New locality)	The northern boundary of Aintree will follow Kororoit Creek, extending westbound from the south-western property boundary of 111–159 Vere Court to Leakes Road. The western boundary will align with the centreline of Leakes Road extending south from Kororoit Creek to the Western Freeway. The southern boundary will align with the Western Freeway running from Leakes Road to the eastern property boundary of 1902–1990 Western Freeway. The eastern boundary will run northbound from the Western Freeway along the western property boundaries of 1–59, 61–99 and 101–105 Deanside Drive to Kororoit Creek. For further details see map at www.delwp.vic.gov.au/namingplaces

Change Request Number	Naming Authority	Affected Localities	Location
79987	Melton City Council	Fieldstone (New locality)	The northern boundary of Fieldstone will extend westbound along the centrelines of Greigs Road from Troups Road South to Faulkners Road. The western boundary will extend southbound along Faulkners Road to Harrison Road. The southern boundary will align with the centreline of Harrison Road, continuing eastbound along the northern property boundaries of 161–229 and 160–228 Downing Street and 346–416 Troups Road South. The eastern boundary will extend northbound along the centreline of Troups Road South to Greigs Road. For further details see map at www.delwp.vic.gov.au/namingplaces
79989	Melton City Council	Fraser Rise (New locality)	The northern boundary of Fraser Rise will extend west from the existing boundary of Hillside along the Melton Highway to Plumpton Road. The western boundary will extend southbound along Plumpton Road from the Melton Highway to Taylors Road. The southern boundary will extend eastbound along Taylors Road from Plumpton Road to the existing border of Caroline Springs. The eastern boundary will align with the locality boundaries of Hillside and Caroline Springs, which remain unchanged. For further details see map at www.delwp.vic.gov.au/namingplaces

Change Request Number	Naming Authority	Affected Localities	Location
79990	Melton City Council	Deanside (New locality)	The northern boundary of Deanside will extend westbound from the existing boundary of Caroline Springs along Taylors Road to the western property boundary of 1331–1361 Taylors Road. The western boundary will extend southbound from Taylors Road, running along the western property boundaries of 1331–1361 Taylors Road and 111–159 Vere Court to Kororoit Creek. The alignment will continue southbound along the western property boundaries of 101–105, 61–99 and 1–59 Deanside Drive and 1902–1990 Western Freeway to the Western Freeway. The southern boundary will run eastbound from the south-east corner of property 1902–1990 Western Freeway, eastbound along the centreline of the Western Freeway until the existing boundary of Caroline Springs. The eastern boundary will align with the locality boundary of Caroline Springs, which remains unchanged.
			www.delwp.vic.gov.au/namingplaces
79993	Melton City Council	Melton South	The suburb of Melton South is to be reduced in area. The northern boundary will extend westbound from Toolern Creek along the Western Freeway to Coburns Road. The western boundary will extend southbound along the existing boundary of Coburns Road and the railway line until the southern property boundary of 131 Rees Road. The southern boundary will extend eastbound from the railway line and the southern property boundary of 131 Rees Road, extending southbound along Rees Road, continuing eastbound along the northern property boundaries of 179–253 Exford Road and 180–238 Exford Road to Toolern Creek. The eastern boundary will align with Toolern Creek extending from the north-east property corner of 180–238 Exford Road, extending northbound until the Western Freeway. For further details see map at www.delwp.vic.gov.au/namingplaces

Change Request Number	Naming Authority	Affected Localities	Location
79995	Melton City Council	Melton West	The suburb of Melton West has been reduced in area. The northern boundary will extend westbound from Coburns Road along the centreline of Centenary Avenue, southbound along Bulmans Road, continuing westbound along the centreline of Sovereign Boulevard. The northern boundary continues to extend westbound along the southern property boundary of 397–435 Harkness Road, northbound along the centreline of Harkness Road, turning westbound along Hardys Road, continuing along the northern property boundary of 127–175 Hardys Road to Djerriwarrh Creek. The western, southern and eastern boundaries of Melton West remain unchanged. For further details see map at www.delwp.vic.gov.au/namingplaces
79996	Melton City Council	Mount Cottrell	The suburb of Mount Cottrell will be reduced in area. The northern boundary will extend eastbound from the northern property boundaries of 346–416 Troups Road South, 160–228 and 161–229 Downing Street. The northern boundary will continue eastbound along the centreline of Harrison and Greigs Roads until the existing boundary of Eynesbury. The western and southern boundaries of Mount Cottrell remain unchanged. The eastern boundary will extend northbound from the centreline of Boundary Road to the northern property boundary of 346–416 Troups Road South. For further details see map at www.delwp.vic.gov.au/namingplaces
79997	Melton City Council	Plumpton	The suburb of Plumpton is to be reduced in area. The southern boundary of Plumpton will align with the Melton Highway. All other boundaries remain unchanged. For further details see map at www.delwp.vic.gov.au/namingplaces

Change Request Number	Naming Authority	Affected Localities	Location
79998	Melton City Council	Rockbank	The suburb of Rockbank has been reduced in area. The northern boundary aligns with the Western Freeway extending from Troups Road North, continuing westbound to Paynes Road. The western boundary follows the centreline of Paynes Road southbound from the Western Freeway to Greigs Road. The southern boundary aligns with Greigs Road extending eastbound from Paynes Road to Troups Road North. The eastern boundary aligns with Troups Road North extending northbound from Greigs Road to the Western Freeway. For further details see map at www.delwp.vic.gov.au/namingplaces
79999	Melton City Council	Toolern Vale	The suburb of Toolern Vale is to be reduced in area. The southern boundary will extend from Djerriwarrh Creek eastbound along the northern property boundary of 2–92 Harkness Road, continuing along the centreline of Porteous Road, turning northbound along Bulmans Road, extending eastbound along the northern boundary of MacPherson Park to Coburns Road. All other boundaries remain unchanged. For further details see map at www.delwp.vic.gov.au/namingplaces
80002	Melton City Council	Truganina	The suburb of Truganina has been increased in area. The northern boundary will extend along the Western Freeway eastbound from Clarke Road to Troups Road North. The western boundary will align with Troups Road North southbound from the Western Freeway to Greigs Road. The boundary continues westbound along Greigs Road to Troups Road South, extending southbound along Troups Road South to Boundary Road. The southern and eastern boundaries remain unchanged. For further details see map at www.delwp.vic.gov.au/namingplaces
93620	Bayside City Council	Cheltenham and Beaumaris	The existing boundary is to be amended to include 30 Cherbourg Avenue within the locality of Beaumaris.
98383	Bayside City Council	Hampton and Sandringham	The existing boundary is to be amended to include 1, 1A and 2 King Street within the locality of Sandringham.

Change Request Number	Road Name	Locality	Naming Authority and Location
97556	Nolte Street	Hamilton	Southern Grampians Shire Council. The unnamed section of road between Foster Street and Alexandra Parade.
97444	Hayden Lane	Kensington	Melbourne City Council. The unnamed section of road between Smith Street and Robertson Street.

Office of Geographic Names Land Victoria 570 Bourke Street Melbourne 3000

> JOHN E. TULLOCH Registrar of Geographic Names

Occupational Health and Safety Act 2004

OCCUPATIONAL HEALTH AND SAFETY REGULATIONS 2007

Notice of Transfer of Major Hazard Facility Licence

On 12 January 2017, the Licence to operate a Major Hazard Facility MHL 049/02 granted to Supagas Pty Ltd as Trustee of the A.F.T. Unit Trust for the facility located at 23 Commercial Drive, Dandenong South, Victoria 3175, for the period expiring on 20 October 2018 was transferred to Supagas Holdings Pty Ltd in accordance with regulation 6.1.30 of the Occupational Health and Safety Regulations 2007.

CLARE AMIES
Chief Executive
Delegate of the Victorian WorkCover Authority

Plant Biosecurity Act 2010

ORDER PROHIBITING OR RESTRICTING THE ENTRY OR IMPORTATION OF EUROPEAN HOUSE BORER HOST MATERIAL INTO VICTORIA

I, Gabrielle Vivian-Smith, as delegate of the Minister for Agriculture, being of the reasonable suspicion that the exotic pest European house borer exists within Australia but outside Victoria, make the following Order:

1 Objective

The objective of this Order is to prohibit, restrict or impose conditions upon the entry or importation of European house borer host materials into Victoria.

2 Authorising Provision

This Order is made under section 36(1) of the **Plant Biosecurity Act 2010** (the Act).

3 Commencement

This Order comes into operation on the date of making.

4 Revocation

The Order made under section 36 of the **Plant Biosecurity Act 2010**, and published in Victoria Government Gazette G 6 on 11 February 2016, is **revoked**.

5 Definitions

In this Order -

'coniferous timbers' means pinewood

'European house borer' means the exotic pest *Hylotrupes bajulus* (Linnaeus);

'European house borer host material' means any raw, unprocessed and untreated coniferous timbers and also includes any item made from timber of pinewood, including pallets, packing materials and structural pinewood, but excluding household furniture, and items made from processed pine;

'pinewood' means any wood from trees of the genera *Abies* (Mill), *Picea* (Mill), *Pinus* (L.) or *Pseudotsuga* (Carriere);

'seasoned pinewood' means pinewood that has a moisture content of 20% or less when tested in accordance with Australian Standard AS1080.1-2012 Timber: methods of test – moisture content:

'structural pinewood' means any pinewood which is part of an existing building or is to be used in the construction of a building.

6 Prohibitions, restrictions and conditions

- (1) The entry or importation into Victoria of any European house borer host material is prohibited.
- (2) Sub-clause (1) does not apply if the European house borer host material:
 - (a) was grown or packed on a property located in a State or Territory, or part of a State or Territory, for which an area freedom certificate, issued by an officer responsible for agriculture for the State or Territory where the host material was grown or sourced, is currently in force certifying that the State or Territory, or part of the State or Territory, is known to be free from European house borer; or
 - (b) is accompanied by a plant health certificate, assurance certificate or plant health declaration, certifying or declaring that the host material has been treated in a manner described in Schedule 1.

7 Verification

Where requested by an authorised inspector, European house borer host material imported into Victoria, which is required by clause 6(2) to be accompanied by a certificate or declaration, must be presented to an authorised inspector for inspection.

8 Expiry

This Order remains in force for a period of 12 months after the date of making.

Schedule 1

European house borer host material must be –

(1) treated –

(a) with methyl bromide in accordance with the following table and where treatment has occurred within 21 days prior to the arrival in Victoria; or

Temperature	Dosage (g/m³)	Minimum concentration (g/m³) at:			
		2 hrs	4 hrs	12 hrs	24 hrs
21°C or above	48	36	31	28	24
16°C or above	56	42	36	32	28
10°C or above	64	48	42	36	32

- (b) with a preservative in accordance with Australian Standard AS 1604.1 2012 Specifications for preservative treatment sawn and round timber; or
- (c) by heating so that the core temperature is more than 56°C for not less than 30 minutes, where treatment has occurred within 21 days prior to the arrival in Victoria; and
- (d) in the case of structural pinewood, stored so as to prevent infestation:
 - (i) in a secure building, which has been inspected and approved by an authorised officer as being suitable for the purpose of excluding European house borer; or
 - (ii) by fully wrapping in plastic film which is not ripped, torn or otherwise damaged; or
- (2) have one dimension less than 4 mm thick; or
- (3) in the case of pallets, be sourced from a supplier approved under a scheme administered by Quarantine WA.

Notes:

Section 38 of the Act provides that it is an offence for a person to cause, permit or assist any plant, plant product, plant vector, used equipment, used package, earth material or beehive to enter Victoria in contravention of an importation order under section 36. The maximum penalty of 60 penalty units applies in the case of a natural person, and 300 penalty units in the case of a body corporate.

Terms in this Order that are defined in the Act have that meaning.

Dated 27 January 2017

GABRIELLE VIVIAN-SMITH Chief Plant Health Officer

Port Management Act 1995

PORT MANAGEMENT (LOCAL PORTS) REGULATIONS 2015

Set Aside Determination – Regulation 11(1)

Local Ports of Port Phillip, Western Port and/or Port Campbell

I, Graeme Davis, District Manager of Parks Victoria (as delegate of the Port Manager), determine under Regulation 11(1) of the Port Management (Local Ports) Regulations 2015 that an area of Western Port (Rhyll Jetty) is set aside for the Cruise Ship Golden Princess Tender Vessels.

This determination has been made in accordance with Regulation 11(2)(ii) significant interference with the safe, efficient and effective management of the local port.

In accordance with Regulation 11(4), this determination replaces any previous set aside determination made by the port manager in respect of that area or any part there of that area for the period specified in this temporary determination.

This determination applies from 12.00 pm until 11.00 pm on Saturday 18 February 2017. The full declaration including the specified area set aside, purposes and conditions is available on Parks Victoria's website.

Dated 1 February 2017

BY ORDER OF PARKS VICTORIA

Swinburne University of Technology Act 2010

Governance and Administration Statute 2012

SWINBURNE UNIVERSITY OF TECHNOLOGY

Notice of Promulgation

In accordance with section 41(3) of the Swinburne University of Technology Governance and Administration Statute 2012, the following regulations made under the abovementioned statute are hereby promulgated:

• Academic Senate (Amendment) Regulations 2016

The regulations come into operation on the date of publication of this notice.

Copies of the regulations are available on the Swinburne University of Technology website.

EMMA LINCOLN University Secretary Swinburne University of Technology

Road Safety Act 1986

DECLARATION UNDER SECTION 99B(4) IN RELATION TO NON-ROAD ACTIVITIES ON ROADS WITHIN THE CITY OF GREATER GEELONG FOR IRONMAN 70.3 GEELONG HELD BETWEEN SATURDAY 18 FEBRUARY 2017 AND SUNDAY 19 FEBRUARY 2017

1 Purpose

The purpose of this Declaration is to exempt participants in the IRONMAN 70.3 Geelong from specified provisions of the **Road Safety Act 1986** and regulations under that Act with respect to the Event, which is a non-road activity to be conducted in Geelong.

2 Authorising provision

This notice is made under section 99B(4) of the **Road Safety Act 1986**. Section 99B(4) provides that the Minister may, on the application of a person proposing to conduct a non-road activity on a highway, by notice published in the Government Gazette, declare that specified provisions of the **Road Safety Act 1986** and of the regulations made under that Act do not apply with respect to the non-road activity specified in the notice during the period specified in the notice.

3 Commencement

This notice takes effect on Saturday 18 February 2017 at 5.30 am once the road is declared closed by the event Organiser.

4 Expiry

This notice expires on Sunday 19 February 2017 at 4.30 pm once the road is declared open by the event Organiser.

5 Definitions

In this notice, unless the context or subject matter otherwise requires –

- a) 'Event' means the IRONMAN 70.3 Geelong, to be held on Saturday 18 February 2017 and finishes on Sunday 19 February 2017; and
- b) 'Participants' means participants in the Event, including officers, members and authorised agents of the IRONMAN 70.3 Geelong, whose presence is reasonably required to ensure the safe conduct of the Event.

6 Declaration

I, Bill Glasgow, Executive Director as delegate of the Minister for Roads, under section 99B(4) of the **Road Safety Act 1986**, declare that the provisions of the **Road Safety Act 1986** and regulations specified in Table 1 do not apply to Participants engaged in activities forming part of the Event on the highway specified in column 1 of Table 2 on the date and during the period specified in column 2 of Table 2.

Dated 6 February 2017

BILL GLASGOW
Executive Director Regional Services
Roads Corporation
Delegate of the Minister for Roads and Road Safety

Table 1

Provisions of the Road Safety Act 1986 and regulations under that Act that do not apply to participants in the Event

Road Safety Act 1986

ALL

Road Safety Road Rules 2009

ALL, except Rule 304 (Direction by a Police Officer or Authorised person)

Road Safety (Vehicles) Regulations 2009

ALL

Table 2

Column 1 Highway	Column 2 Date and time
Ritchie Boulevard	Saturday 18 February 2017 between the hours of 5.30 am and 11.00 am
 The Esplanade between Glenleith Avenue and Western Beach Road Western Beach Road between The Esplanade and 	Sunday 19 February 2017 between the hours of 6.00 am and 4.30 pm
Eastern Beach Road	
 Eastern Beach between The Esplanade and Ritchie Boulevard 	
Ritchie Boulevard	
 Bellerine Street between Ritchie Boulevard and Upper Eastern Beach Road 	
 Upper Eastern Beach Road between Bellerine Street and Hearne Parade 	
 Podbury Drive between Hearne Parade and Eastern Park Circuit 	
Eastern Park Circuit	
 Holt Road between Eastern Park Circuit and Geelong–Portarlington Road 	
 Geelong–Portarlington Road between Normanby Street and Leura Park Estate (eastbound lanes only) 	
 Point Henry Road between Geelong-Portarlington Road and gravel section of Point Henry Road 	

Road Management Act 2004

DELEGATION BY THE ROADS CORPORATION

Under section 118(2) of the **Road Management Act 2004**, the Roads Corporation delegates to City of Greater Geelong, in its capacity as a road authority, its powers under section 119A and Clause 5 of Schedule 4 of that Act in respect of the roads listed below, to facilitate the conduct of the 2017 Ironman 70.3.

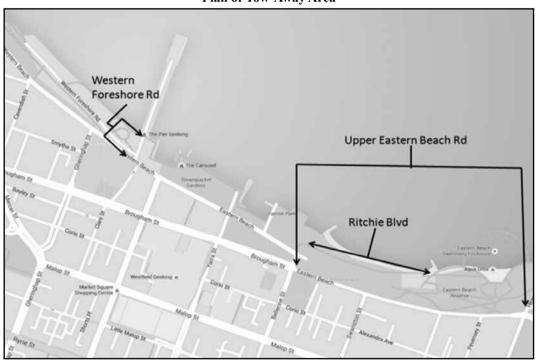
In exercising these powers, City of Greater Geelong must ensure that appropriate signage is in place to provide adequate warning to motorists of tow-away zones. A failure to provide such signage does not invalidate this instrument.

This instrument takes effect at 12.01 am on Sunday 19 February 2017 and expires at 11.59 pm on Sunday 19 February 2017.

- 1 Ritchie Boulevard, Geelong
- 1–72 Upper Eastern Beach Road, Geelong
- Western Beach Foreshore Road between Western Beach Road and Cunningham Pier Dated 1 February 2017

MARK KOLIBA Regional Director South Western Roads Corporation

Plan of Tow-Away Area



Road Management Act 2004

DESIGNATION OF TOW AWAY AREA UNDER SCHEDULE 4 CLAUSE 5 FOR 2017 IRONMAN 70.3 IN GEELONG

Clause 5 of Schedule 4 to the **Road Management Act 2004** provides that a State road authority may move, keep or impound any vehicle that is unlawfully parked or left standing in an area designated by the Minister, (referred to in this instrument as a 'tow-away area'), and may charge the owner of the vehicle a reasonable fee.

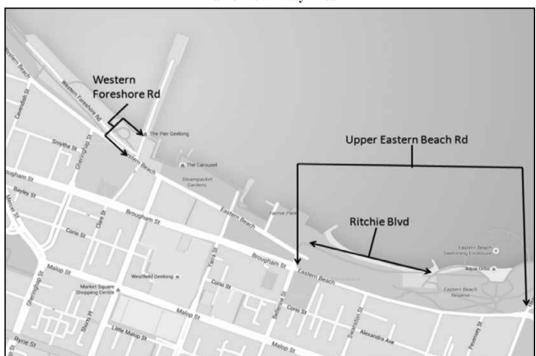
For the purposes of that provision, I, Mark Koliba, Regional Director South Western of the Roads Corporation and delegate of the Minister for Roads, designate the locations specified and shown on the attached plan to be a tow-away area to facilitate the 2017 Ironman 70.3, to be held in and around Geelong.

This instrument takes effect at 12.01 am on Sunday 19 February 2017 and expires at 11.59 pm on Sunday 19 February 2017.

- 1 Ritchie Boulevard, Geelong
- 1–72 Upper Eastern Beach Road, Geelong
- Western Beach Foreshore Road between Western Beach Road and Cunningham Pier Dated 1 February 2017

MARK KOLIBA Regional Director South Western Roads Corporation Delegate of the Minister for Roads

Plan of Tow-Away Area



Planning and Environment Act 1987

BASS COAST PLANNING SCHEME

Notice of Approval of Amendment Amendment C140

The Minister for Planning has approved Amendment C140 to the Bass Coast Planning Scheme.

The Amendment comes into operation on the date this notice is published in the Government Gazette.

The Amendment implements the recommendations of the Bass Coast Rural Land Use Strategy (2014) and the Bass Coast Shire Review of Rhyll Wetland (May 2015) by updating the Municipal Strategic Statement at Clause 21 and introducing four new local policies at Clause 22; rezoning land at Coronet Bay/Corinella, The Gurdies, and Inverloch/Cape Paterson; rezoning an area west of Rhyll Wetland and applying the Environmental Significance Overlay Schedule 1 to this land; updating the Schedules to the Rural Activity Zone and Farming Zone; amending zone and overlay mapping to correct anomalies on the Cape Paterson–Inverloch Road; updating the Schedule to Clause 61.03, and rezoning land at 11 Brudenhall Terrace, Wonthaggi, to correct a zoning anomaly.

A copy of the Amendment can be inspected, free of charge, at the Department of Environment, Land, Water and Planning website at www.delwp.vic.gov.au/public-inspection and free of charge, during office hours, at the offices of the Bass Coast Shire Council, 76 McBride Avenue, Wonthaggi.

ALISON GLYNN
Director
State Planning Services
Department of Environment, Land, Water and Planning

Planning and Environment Act 1987

CASEY PLANNING SCHEME

Notice of Approval of Amendment

Amendment C220

The Minister for Planning has approved Amendment C220 to the Casey Planning Scheme.

The Amendment comes into operation on the date this notice is published in the Government Gazette.

The Amendment rezones land in the Collison Estate from the Urban Growth Zone to General Residential Zone Schedule 1 and inserts a new Schedule 22 to the Development Plan Overlay and applies it to the land.

A copy of the Amendment can be inspected, free of charge, at the Department of Environment, Land, Water and Planning website at www.delwp.vic.gov.au/public-inspection and free of charge, during office hours, at the offices of the Casey City Council, Magid Drive, Narre Warren, Victoria 3805.

ALISON GLYNN
Director
State Planning Services
Department of Environment, Land, Water and Planning

Planning and Environment Act 1987

CASEY PLANNING SCHEME Notice of Approval of Amendment Amendment C250

The Minister for Planning has approved Amendment C250 to the Casey Planning Scheme.

The Amendment comes into operation on the date this notice is published in the Government Gazette.

The Amendment replaces the Municipal Strategic Statement at Clause 21, the local policies at Clause 22, and revises Schedule 1 to the Significant Landscape Overlay and Schedules 16 and 17 to the Development Plan Overlay, and makes consequential changes to the Casey Planning Scheme.

A copy of the Amendment can be inspected, free of charge, at the Department of Environment, Land, Water and Planning website at www.delwp.vic.gov.au/public-inspection and free of charge, during office hours, at the offices of the Casey City Council, Magid Drive, Narre Warren, Victoria 3805.

ALISON GLYNN
Director
State Planning Services
Department of Environment, Land, Water and Planning

Planning and Environment Act 1987

DAREBIN PLANNING SCHEME Notice of Approval of Amendment Amendment C153

The Minister for Planning has approved Amendment C153 to the Darebin Planning Scheme.

The Amendment comes into operation on the date this notice is published in the Government Gazette.

The Amendment has been prepared to correct the inconsistencies between the 'Residential Built Form Guidelines, 2014' and the controls included in schedules 2, 3 and 5 to the Residential Growth Zone applying to the areas identified for high density residential developments.

A copy of the Amendment can be inspected, free of charge, at the Department of Environment, Land, Water and Planning website at www.delwp.vic.gov.au/public-inspection and free of charge, during office hours, at the offices of the Darebin City Council, 274 Gower Street, Preston, Victoria 3072.

ALISON GLYNN
Director
State Planning Services
Department of Environment, Land, Water and Planning

Planning and Environment Act 1987

GREATER GEELONG PLANNING SCHEME

Notice of Approval of Amendment Amendment C325

The Minister for Planning has approved Amendment C325 to the Greater Geelong Planning Scheme.

The Amendment comes into operation on the date this notice is published in the Government Gazette.

The Amendment rezones the land at 2–20, 22–40 Leviens Road, 152–200 Bluff Road, and 481–505, 511–529, 531–539, 541–569 Ibbotson Street, St Leonards, from the Farming Zone to General Residential Zone Schedule 1, and applies the Development Plan Overlay Schedule 32 to the land and also to the land at 42 Pearl Bay Passage, St Leonards.

A copy of the Amendment can be inspected, free of charge, at the Department of Environment, Land, Water and Planning website at www.delwp.vic.gov.au/public-inspection and free of charge, during office hours, at the offices of the Greater Geelong City Council, 100 Brougham Street, Geelong.

ALISON GLYNN
Director
State Planning Services
Department of Environment, Land, Water and Planning

Planning and Environment Act 1987

KNOX PLANNING SCHEME

Notice of Approval of Amendment

Amendment C158

The Minister for Planning has approved Amendment C158 to the Knox Planning Scheme.

The Amendment comes into operation on the date this notice is published in the Government Gazette.

The Amendment rezones the land at 1500 Eastlink, Scoresby (Crown Allotments 2208 and 2210 from part Public Park and Recreation Zone and part Public Conservation and Resource Zone to a Commercial 2 Zone, to reflect the use and development of the land as an Eastlink Freeway service centre.

A copy of the Amendment can be inspected, free of charge, at the Department of Environment, Land, Water and Planning website at www.delwp.vic.gov.au/public-inspection and free of charge, during office hours, at the offices of the Knox City Council, 511 Burwood Avenue, Wantirna South 3152.

ALISON GLYNN
Director
State Planning Services
Department of Environment, Land, Water and Planning

Planning and Environment Act 1987

MORNINGTON PENINSULA PLANNING SCHEME

Notice of Approval of Amendment Amendment C197

The Minister for Planning has approved Amendment C197 to the Mornington Peninsula Planning Scheme.

The Amendment comes into operation on the date this notice is published in the Government Gazette.

The Amendment deletes the Environment Significant Overlay – Schedule 9, and applies the Development Plan Overlay – Schedule 22 and the Heritage Overlay – Schedule 1 (HO410) to land located at 40–52 Elizabeth Drive, Rosebud.

The Minister has granted the following permit under Division Five Part Four of the Act:

Permit No.	Description of land
CP14/002	40–52 Elizabeth Drive, Rosebud

A copy of the Amendment can be inspected, free of charge, at the Department of Environment, Land, Water and Planning website at www.delwp.vic.gov.au/public-inspection and free of charge, during office hours, at the offices of the Mornington Peninsula Shire Council, Hastings Office – 21 Marine Parade, Hastings, Mornington Office – 2 Queen Street, Mornington, Rosebud Office – 90 Besgrove Street, Rosebud.

ALISON GLYNN
Director
State Planning Services
Department of Environment, Land, Water and Planning

Planning and Environment Act 1987

WARRNAMBOOL PLANNING SCHEME

Notice of Approval of Amendment Amendment C101

The Minister for Planning has approved Amendment C101 to the Warrnambool Planning Scheme.

The Amendment comes into operation on the date this notice is published in the Government Gazette.

The Amendment rezones land at 811–821, 823 and 825 Raglan Parade, Warrnambool, from Industrial 3 Zone and Commercial 2 Zone to Mixed Use Zone Schedule 3 and applies the Environmental Audit Overlay to the land.

A copy of the Amendment can be inspected, free of charge, at the Department of Environment, Land, Water and Planning website at www.delwp.vic.gov.au/public-inspection and free of charge, during office hours, at the offices of the Warrnambool City Council, 25 Liebig Street, Warrnambool.

ALISON GLYNN
Director
State Planning Services
Department of Environment, Land, Water and Planning

Planning and Environment Act 1987

WODONGA PLANNING SCHEME

Notice of Approval of Amendment Amendment C120

The Minister for Planning has approved Amendment C120 to the Wodonga Planning Scheme.

The Amendment comes into operation on the date this notice is published in the Government Gazette.

The Amendment aligns zone and overlay boundaries at White Box Rise with the cadastral map, applies zones to reflect public land use, amends anomalies in mapping and removes redundant overlays. The Amendment also rezones land at the Wodonga Cemetery from Industrial 1 Zone to Public Use Zone 5 Cemeteries and Crematoria.

A copy of the Amendment can be inspected, free of charge, at the Department of Environment, Land, Water and Planning website at www.delwp.vic.gov.au/public-inspection and free of charge, during office hours, at the offices of the Wodonga City Council, 104 Hovell Street, Wodonga.

ALISON GLYNN
Director
State Planning Services
Department of Environment, Land, Water and Planning

Planning and Environment Act 1987

WYNDHAM PLANNING SCHEME

Notice of Approval of Amendment

Amendment C186

The Minister for Planning has approved Amendment C186 to the Wyndham Planning Scheme.

The Amendment comes into operation on the date this notice is published in the Government Gazette.

The Amendment amends Schedule 1 to the Activity Centre Zone by deleting the condition specified for 'Car park' within Section 2 of the Table of Uses.

A copy of the Amendment can be inspected, free of charge, at the Department of Environment, Land, Water and Planning website at www.delwp.vic.gov.au/public-inspection and free of charge, during office hours, at the offices of the Wyndham City Council, 45 Princes Highway, Werribee.

ALISON GLYNN
Director
State Planning Services
Department of Environment, Land, Water and Planning

ORDERS IN COUNCIL

Cemeteries and Crematoria Act 2003

REOPENING OF BOROONDARA PUBLIC CEMETERY

Order in Council

The Governor in Council under section 64A(1) of the **Cemeteries and Crematoria Act 2003** reopens the Boroondara Public Cemetery to allow for future development and interments.

This Order comes into effect from the day it is published in the Government Gazette.

Dated 7 February 2017 Responsible Minister: THE HON JILL HENNESSY Minister for Health

ANDREW ROBINSON Clerk of the Executive Council

Crown Land (Reserves) Act 1978

NOTICE OF INTENTION TO REVOKE TEMPORARY RESERVATIONS

Order in Council

The Governor in Council under section 10 of the **Crown Land (Reserves) Act 1978** gives notice of intention to revoke the following temporary reservations:

MERBEIN – The temporary reservation by Order in Council of 7 December, 1912 of an area of 1.214 hectares, more or less, of land in the Parish of Merbein (now described as Crown Allotment 127E) as a site for a State School.

File reference 0105340

MERBEIN – The temporary reservation by Order in Council of 4 August, 1922 of an area of 4047 square metres of land in the Parish of Merbein (now described as Crown Allotment 127F) as a site for a State School, in addition to and adjoining the site reserved therefor by Order in Council of 7 December, 1912.

File reference 0105340

This Legislative Instrument is effective from the date on which it is published in the Government Gazette.

Dated 7 February 2017

Responsible Minister HON LILY D'AMBROSIO MP

Minister for Energy, Environment and Climate Change

ANDREW ROBINSON Clerk of the Executive Council

Crown Land (Reserves) Act 1978

REVOCATION OF TEMPORARY RESERVATION

Order in Council

The Governor in Council under section 10 of the **Crown Land (Reserves) Act 1978** revokes the following temporary reservation:

CHILTERN WEST – The temporary reservation by Order in Council of 11 July, 1978 of an area of 836.1 hectares of land in the Parish of Chiltern West (formerly Crown Allotment 317M) as a site for Public Purposes (Department of Agriculture Purposes), revoked as to part by various Orders, so far

only as the land being Crown Allotments 317M [area 90.19 hectares], 317N [area 40.73 hectares] and 18C. Section B [area 18.71 hectares]. Parish of Chiltern West as shown on Plan No. LEGL./15-220 lodged in the Central Plan Office of the Department of Environment, Land, Water and Planning. File reference Rs 1533

This Legislative Instrument is effective from the date on which it is published in the Government Gazette.

Dated 7 February 2017 Responsible Minister HON LILY D'AMBROSIO MP Minister for Energy, Environment and Climate Change

> ANDREW ROBINSON Clerk of the Executive Council

Victoria Government Gazette

Crown Land (Reserves) Act 1978

TEMPORARY RESERVATION OF CROWN LANDS

Order in Council

The Governor in Council under section 4(1) of the Crown Land (Reserves) Act 1978 temporarily reserves the following Crown lands which are required for the purposes mentioned:-

MUNICIPAL DISTRICT OF THE SHIRE OF CAMPASPE

DIGGORRA – Water supply purposes: being Crown Allotment 23C, Section E, Parish of Diggorra [area 251 square metres], as shown on Original Plan No. OP123441 lodged in the Central Plan Office of the Department of Environment, Land, Water and Planning.

File reference: P133363

ROCHESTER WEST - Water supply purposes: being Crown Allotment 2015, Parish of Rochester West [area 187 square metres], as shown on Original Plan No. OP123554 lodged in the Central Plan Office of the Department of Environment, Land, Water and Planning.

File reference: L6-11528

This Legislative Instrument is effective from the date on which it is published in the Government Gazette.

Dated 7 February 2017

Responsible Minister

HON LILY D'AMBROSIO MP

Minister for Energy, Environment and Climate Change

ANDREW ROBINSON Clerk of the Executive Council

Crown Land (Reserves) Act 1978

TEMPORARY RESERVATION OF CROWN LAND FOR ADDITIONAL PURPOSE

Order in Council

The Governor in Council under section 4(1) of the Crown Land (Reserves) Act 1978 temporarily reserves the Crown land in the Parish of Maribyrnong and described hereunder for the additional purpose of 'Preservation of species of native plants':-

MUNICIPAL DISTRICT OF THE CITY OF BRIMBANK

MARIBYRNONG – Crown Allotment 17, Section 26, Parish of Maribyrnong [area 6.035 hectares] being the land temporarily reserved for Public Purposes by Order in Council of 29 January, 1992 and published in the Government Gazette of 5 February, 1992 page – 288.

File Ref: Rs 37003 [1205059]

This Legislative Instrument is effective from the date on which it is published in the Government Gazette.

Dated 7 February 2017 Responsible Minister HON LILY D'AMBROSIO MP Minister for Energy, Environment and Climate Change

> ANDREW ROBINSON Clerk of the Executive Council

Crown Land (Reserves) Act 1978

NOTICE OF INTENTION TO REVOKE TEMPORARY RESERVATIONS

Order in Council

The Governor in Council under section 10 of the **Crown Land (Reserves) Act 1978** gives notice of intention to revoke the following temporary reservations:

GOLDEN LAKE – The temporary reservation by Order in Council of 5 June, 1899 of an area of 3.19 hectares, more or less, of land now described as Crown Allotment 19A, Section C, Township of Golden Lake, Parish of Clarkesdale as a site for Water supply purposes, revoked as to part by Order in Council of 12 July, 1910 so far as the balance remaining containing 2.61 hectares, more or less. – (Rs 13520)

GOLDEN LAKE – The temporary reservation by Order in Council of 11 December, 1917 of an area of 4.25 hectares, more or less of land now described as Crown Allotment 19B, Section C, Township of Golden Lake, Parish of Clarkesdale as a site for Supply of Gravel. – (Rs 12701)

PORT MELBOURNE – The temporary reservation by Order in Council of 22 July, 1980 of an area of 5.235 hectares of land in the City of Port Melbourne, Parish of Melbourne South [described in the Order as Crown Allotment 9B, Section 58] as a site for Public Recreation **so far only as** the portion containing 162 square metres being Crown Allotment 2070, City of Port Melbourne, Parish of Melbourne South as shown on Original Plan No. OP123964 lodged in the Central Plan Office of the Department of Environment, Land, Water and Planning. – (Rs 11299)

This Legislative Instrument is effective from the date on which it is published in the Government Gazette.

Dated 7 February 2017
Responsible Minister
HON LILY D'AMBROSIO MP
Minister for Energy, Environment and Climate Change

ANDREW ROBINSON Clerk of the Executive Council

Crown Land (Reserves) Act 1978

REVOCATION OF TEMPORARY RESERVATIONS

Order in Council

The Governor in Council under section 10 of the Crown Land (Reserves) Act 1978 revokes the following temporary reservations:

BAEL BAEL – The temporary reservation by Order in Council of 7 February, 1881 of an area of 76.77 hectares, more or less, of land being Crown Allotment 13F, Section A, Parish of Bael Bael as a site for affording access to Water. – (0607094)

BAEL BAEL – The temporary reservation by Order in Council of 24 December, 1895 of an area of 105.22 hectares, more or less, of land being Crown Allotment 13G, Section A, Parish of Bael Bael as a site for Water Supply purposes. – (0607094)

BAEL BAEL – The temporary reservation by Order in Council of 14 October, 1986 of an area of 3.2 hectares, more or less, of land being Crown Allotment 13C, Section A, Parish of Bael Bael as a site for Water supply purposes. – (Rs 6031)

BAEL BAEL – The temporary reservation by Order in Council of 22 November, 1880 of an area of 14.20 hectares, more or less, of land being Crown Allotment 14, Section A, Parish of Bael Bael as a site for Public purposes. – (2002680)

BAEL BAEL – The withholding from sale, leasing or licensing by Order in Council of 27 September, 1875 and published in the Government Gazette on 8 October, 1875 – page 1922 of an area of Crown land in the Parish of Bael Bael, **so far only as** the portion being Crown Allotment 13H, Section A, Parish of Bael Bael, – (0617838)

GANNAWARRA – The temporary reservation by Order in Council of 17 April, 1924 of an area of 10.35 hectares, more or less, of land being Crown Allotment 3A, Parish of Gannawarra as a site for Public purposes. – (Rs 2913)

SANDHURST – The temporary reservation by Order in Council of 23 January, 1895 of an area of 40.47 hectares, more or less, of land in the Parish of Sandhurst as a site for a Public Park, less any authorised excisions, so far as the balance remaining containing 2.22 hectares, more or less, being Crown Allotment 2157 as shown cross-hatched on Plan No. LEGL./16-139 lodged in the Central Plan Office of the Department of Environment, Land, Water and Planning. – (0612224)

SANDHURST – The temporary reservation by Order in Council of 29 September, 1992 of an area of 1100 hectares, more or less, of land in the Parishes of Mandurang and Sandhurst as a site for a Public Park, revoked as to part by Order in Council of 4 March, 1996 **so far only as** the land being Crown Allotments 2156 [area 7300 square metres, more or less], 2157 [area 2.2 hectares, more or less] and 2158 [area 1.2 hectares, more or less], as shown hatched and cross-hatched on Plan No. LEGL./16-139 lodged in the Central Plan Office of the Department of Environment, Land, Water and Planning. – (0612224)

SMYTHESDALE – The temporary reservation by Order in Council of 30 August, 2011 of a total area of 1.7 hectares, more or less, of land being Crown Allotments 2005, 2007, 2014 and 2018, Township of Smythesdale, Parish of Smythesdale as a site for Public Recreation and State School purposes, **so far only as** the portion containing 1475 square metres, more or less, being Crown Allotment 2022, Township of Smythesdale, Parish of Smythesdale as indicated by hatching on plan published in the Government Gazette on 6 October, 2016 – page 2496. – (2008054)

This Legislative Instrument is effective from the date on which it is published in the Government Gazette.

Dated 7 February 2017 Responsible Minister HON LILY D'AMBROSIO MP Minister for Energy, Environment and Climate Change

ANDREW ROBINSON Clerk of the Executive Council

Crown Land (Reserves) Act 1978

TEMPORARY RESERVATION OF CROWN LANDS

Order in Council

The Governor in Council under section 4(1) of the Crown Land (Reserves) Act 1978 temporarily reserves the following Crown lands which are required for the purposes mentioned:—

MUNICIPAL DISTRICT OF THE SHIRE OF GANNAWARRA

GANNAWARRA and MURRABIT – Conservation of an area of natural interest; being Crown Allotment 2025, Parish of Gannawarra [area 9.1 hectares, more or less] and Crown Allotment 19C, Section E, Parish of Murrabit [area 6.8 hectares, more or less] as shown hatched on Plan No. LEGL./15-215 lodged in the Central Plan Office of the Department of Environment, Land, Water and Planning. – (0616911)

GANNAWARRA – Water supply purposes; being Crown Allotment 2026, Parish of Gannawarra [area 1.4 hectares, more or less] as shown hatched on Plan No. LEGL./15-215 lodged in the Central Plan Office of the Department of Environment, Land, Water and Planning. – (0616911)

This Legislative Instrument is effective from the date on which it is published in the Government Gazette

Dated 7 February 2017

Responsible Minister

HON LILY D'AMBROSIO MP

Minister for Energy, Environment and Climate Change

ANDREW ROBINSON Clerk of the Executive Council

Land Act 1958

CLOSURE OF UNUSED ROADS

Order in Council

The Governor in Council under section 349 of the **Land Act 1958** and with the concurrence in writing of the municipalities in which the roads are situated and the owners of land adjoining those roads closes the following unused roads:

MUNICIPAL DISTRICT OF THE CITY OF BALLARAT

BALLARAT – The road in the Parish of Ballarat being Crown Allotment 2099 [area 7633 square metres] as shown on Original Plan No. OP123926 lodged in the Central Plan Office of the Department of Environment, Land, Water and Planning. – (0507122)

MUNICIPAL DISTRICT OF THE NORTHERN GRAMPIANS SHIRE COUNCIL

BOOLA BOLOKE and CARAPOOEE – The roads being Crown Allotment 2012, Parish of Boola Boloke [area 9148 square metres, more or less] as shown **cross**-hatched on plan LEGL./13-376 and Crown Allotment 2018, Parish of Carapooee [area 3798 square metres, more or less] as shown **cross**-hatched on plan LEGL./13-377, both plans lodged in the Central Plan Office of the Department of Environment, Land, Water and Planning. – (06P120960)

MUNICIPAL DISTRICT OF THE MOUNT ALEXANDER SHIRE COUNCIL

CASTLEMAINE – The road in the Parish of Castlemaine being Crown Allotment 2158 [area 1025 square metres] as shown on Original Plan No. OP123920 lodged in the Central Plan Office of the Department of Environment, Land, Water and Planning. – (L6-11508)

This Legislative Instrument is effective from the date on which it is published in the Government Gazette.

Dated 7 February 2017

Responsible Minister

HON LILY D'AMBROSIO MP

Minister for Energy, Environment and Climate Change

ANDREW ROBINSON Clerk of the Executive Council

This page was left blank intentionally

This page was left blank intentionally

G 6

This page was left blank intentionally

PRICING FOR SPECIAL GAZETTE, PERIODICAL GAZETTE AND VICTORIAN LEGISLATION

Retail price varies according to the number of pages in each Victoria Government Special Gazette, Victoria Government Periodical Gazette and Victorian legislation. The table below sets out the prices that apply.

Price Code	No. of Pages (Including cover and blank pages)	Price*
A	1–16	\$4.00
В	17–32	\$6.00
С	33–48	\$8.20
D	49–96	\$12.90
Е	97–144	\$16.60
F	145–192	\$19.70
G	193–240	\$22.70
Н	241–288	\$24.10
I	289–352	\$27.20
J	353–416	\$31.70
K	417–480	\$36.20
L	481–544	\$42.20
M	545–608	\$48.25
N	609–672	\$53.35
О	673–736	\$60.30
P	737–820	\$66.45
#Q	821–886	\$72.25
#R	887–950	\$77.05
#S	951–1016	\$82.30
#T	1017–1080	\$87.40
#U	1081–1146	\$92.65
#V	1147–1210	\$98.10
#W	1211–1276	\$103.20
#X	1277–1340	\$108.80
#Y	1341–1406	\$113.70

Price Code	No. of Pages (Including cover and blank pages)	Price*
#Z	1407–1470	\$119.05
#ZA	1471–1536	\$124.70
#ZB	1537–1610	\$129.45
#ZC	1611–1666	\$134.90
#ZD	1667–1730	\$140.00
#ZE	1731–1796	\$145.65
#ZF	1797–1860	\$150.90
#ZG	1861–1926	\$155.85
#ZH	1927–1990	\$161.50
#ZI	1991–2056	\$166.60

^{*} All prices include GST

[#] Printed as two volumes

The Victoria Government Gazette is published by Blue Star Print with the authority of the Government Printer for the State of Victoria

© State of Victoria 2017

This publication is copyright. No part may be reproduced by any process except in accordance with the provisions of the Copyright Act.

Address all enquiries to the Government Printer for the State of Victoria
Level 2, 1 Macarthur Street
Melbourne 3002
Victoria Australia

How To Order				
	Retail & Mail Sales	Victoria Government Gazette Ground Floor, Building 8, 658 Church Street, Richmond 3121 DX 106 Melbourne		
	Telephone	(03) 8523 4601		
FAX	Fax	(03) 9600 0478		
	email	gazette@bluestargroup.com.au		

Recommended Retail Price \$2.10 (includes GST)