

Victoria Government Gazette

By Authority of Victorian Government Printer

No. G 8 Thursday 23 February 2023

www.gazette.vic.gov.au

TABL	E OF P	PROVISIONS	
Private Advertisements		Sales by the Sheriff	
Land Act 1958		Sivakumar Arumugam	272
Council of Trustees of the		Con Kalioglou	273
National Gallery of Victoria – Lease Application	268	Government and Outer Budget Sector Agencies Notices	274
Estates of Deceased Persons		Orders in Council	306
A. B. Natoli Pty	268	Land	300
Arthur J. Dines & Co.	268		
Basile & Co. Pty Ltd	268	Obtainables	310
Brendan Holland & Michael Cahir	269		
David Davis & Associates	269		
De Marco Lawyers	269		
Devenish Lawyers	269		
Foster Legal Lawyers	270		
Hartwell Legal	270		
Keith R. Cameron Solicitors	270		
Kingston Lawyers Pty Ltd	270		
Legal Essentials Pty Ltd	270		
Mahons with Yuncken & Yuncken	270		
Moores	271		
Nathan Yii Lawyers Pty Ltd	271		
Oakleys White Lawyers	271		
Partners Legal Solutions Pty Ltd	271		
Ralph James Smith	271		
Rennick & Gaynor	271		
Russo Pellicano Carlei Lawyers	272		
Tucker Partners	272		
WPC Lawvers	272		

Advertisers Please Note

As from 23 February 2023

The last Special Gazette was No. 68 dated 22 February 2023. The last Periodical Gazette was No. 1 dated 30 May 2022.

How To Submit Copy

- See our webpage www.gazette.vic.gov.au
- or contact our office on 8523 4601 between 8.30 am and 5.30 pm Monday to Friday

PUBLICATION OF THE VICTORIA GOVERNMENT GAZETTE (GENERAL) LABOUR DAY HOLIDAY WEEK 2023 (Monday 13 March 2023)

Please Note:

The Victoria Government Gazette (General) for LABOUR DAY holiday week (G11/23) will be published on **Thursday 16 March 2023**.

Copy Deadlines:

Private Advertisements

9.30 am on Friday 10 March 2023

Government and Outer

Budget Sector Agencies Notices

9.30 am on Tuesday 14 March 2023

Office Hours:

The Victoria Government Gazette Office is open during normal office hours over the holiday period, i.e. 8.30 am to 5.30 pm Monday to Friday, excluding public holidays.

Where urgent gazettal is required after hours, arrangements should be made with the Government Gazette Officer on 0419 327 321.

KIM BURNESS Government Gazette Officer

PRIVATE ADVERTISEMENTS

Land Act 1958

NOTICE OF INTENTION TO ENTER INTO A LEASE BY PRIVATE NEGOTIATION

Notice is hereby given pursuant to section 137 of the Land Act 1958 that the Council of Trustees of the National Gallery of Victoria has applied to lease part of the building occupied by the Public Record Office of Victoria (PROV), which is located on Crown Allotment 13A, Section 92, Parish of Jika Jika (North Melbourne), as described in Crown Folio Volume 11742 Folio 793, for a term commencing on the date of the lease and ending on 30 June 2027, together with one further term of five years, for the purposes of housing administrative functions, operational facilities and storage.

NATIONAL GALLERY OF VICTORIA

Re: ALICE PATRICIA STROUD, late of 16 Cornell Street, Camberwell, Victoria, secretary, deceased.

Creditors, next-of-kin and others having claims in respect of the estate of the deceased, who died on 11 December 2016, are required by the trustees, Brenda Catherine Kallady, in the Will called Brenda Kallady, and Marion Joan Donohue, to send particulars to the trustees, care of the undermentioned solicitors, by a date not later than two months from the date of publication hereof, after which date the trustees may convey or distribute the assets, having regard only to the claims of which they have notice.

A. B. NATOLI PTY, solicitors, 24 Cotham Road, Kew 3101.

BORIS KOCISKI, late of 9 Diplomat Drive, Thomastown, in the State of Victoria, pensioner, deceased.

Creditors, next-of-kin and others having claims in respect of the estate of the deceased, who died on 7 July 2022, are required by the executor, Jordan Kociski, care of Arthur J. Dines & Co., solicitors, 2 Enterprise Drive, Bundoora, in the said State, to send particulars to him by 24 April 2023, after which date the executor may

convey or distribute the assets, having regards only to claims to which he has notice.

Dated 17 February 2023

ARTHUR J. DINES & CO., property law advisors, 2 Enterprise Drive, Bundoora 3083.

ALEKSO PAVLOVSKI, late of 7 Edmondson Street, Lalor in the State of Victoria, pensioner, deceased.

Creditors, next-of-kin and others having claims in respect of the estate of the deceased, who died on 1 November 2022, are required by the executors, Slavce Pavlovski and Kire Pavlovski, care of Arthur J. Dines & Co., solicitors, 2 Enterprise Drive, Bundoora, in the said State, to send particulars to them by 24 April 2023, after which date the executors may convey or distribute the assets, having regards only to claims to which they have notice.

Dated 16 February 2023

ARTHUR J. DINES & CO., property law advisors, 2 Enterprise Drive, Bundoora 3083.

AGAPI VELLIOS, late of 4 Orrong Avenue, Reservoir, in the State of Victoria, pensioner, deceased.

Creditors, next-of-kin and others having claims in respect of the estate of the deceased, who died on 3 June 2022, are required by the executors, Mary Brown and Faye Vellios, care of Arthur J. Dines & Co., solicitors, 2 Enterprise Drive, Bundoora, in the said State, to send particulars to them by 24 April 2023, after which date the executors may convey or distribute the assets, having regards only to claims to which they have notice.

Dated 16 February 2023 ARTHUR J. DINES & CO., property law advisors, 2 Enterprise Drive, Bundoora 3083.

Estate of JAMES WESLEY BARTRAM, late of 32 Hay Street, Cohuna, Victoria 3568, truck driver, deceased.

Creditors, next-of-kin and others having claims in respect of the abovenamed deceased, who died on 14 July 2022, are required by the executors, Jodie Maree Earney and Penny Jean Bartram, to send particulars of such claims to them, in care of the undermentioned solicitors, within two months from the date of publication of this notice, after which date they will distribute the assets, having regard only to the claims of which they then have notice.

Dated 15 February 2023

BASILE & CO. PTY LTD, legal practitioners, consultants and conveyancers (Vic. and NSW), 46 Wellington Street, Kerang, Victoria 3579. RB:GR:22262.

Re: Estate of PAMELA MARIE ALDENHOVEN, also known as Pamela Maree Aldenhoven, late of Cheltenham Manor Aged Care, 10–12 Bendigo Street, Cheltenham, Victoria 3192, deceased.

Creditors, next-of-kin or others having claims in respect of the estate of the deceased, who died on 21 September 2022, are required by the trustees, Lynne Patricia Smith and Jeffrey Francis Smith, to send particulars of their claims to the trustees, care of the undermentioned legal practitioners, by a date not later than two months from the date of publication of this advertisement, after which date the trustees may convey or distribute the assets, having regard only to the claims of which they then have notice.

BRENDAN HOLLAND & MICHAEL CAHIR, legal practitioners,

130 Balcombe Road, Mentone 3194.

MARIO ANTHONY JOHN BUDAK, late of 1 Mercury Crescent, Newcomb, Victoria, labourer, deceased.

Creditors, next-of-kin and others having claims in respect of the estate of the deceased, who died on 20 October 2022, are required by the executor, Equity Trustees Wealth Services Limited, ACN 006 132 332, of Level 1, 575 Bourke Street, Melbourne, Victoria, to send particulars to it by 25 April 2023, after which date it may convey or distribute the assets,

having regard only to the claims of which it then has notice.

DAVID DAVIS & ASSOCIATES, Suite 2, 733 High Street, Thornbury, Victoria 3071.

ELEONORA IACOPINO, late of 54 Preston Street, Fawkner, Victoria, deceased.

Creditors, next-of-kin and others having claims in respect of the estate of the deceased, who died on 16 October 2022, are required by the executors, Rosamaria Iacopino and Rocky Iacopino, to send particulars to them, care of the undermentioned lawyers, by 25 April 2023, after which date they may convey or distribute the assets, having regard only to the claims of which they then have notice.

DAVID DAVIS & ASSOCIATES, Suite 2, 733 High Street, Thornbury, Victoria 3071.

Re: PETER BRUCE TURNER, late of 130 Dimboola Road, Westmeadows, Victoria, deceased.

Creditors, next-of-kin and others having claims in respect of the estate of the deceased, who died on 6 October 2022, are required by the trustee, Kim Charmaine Turner-Jones, to send particulars to the trustee, care of the undermentioned solicitors, within 60 days from the publication hereof, after which date the trustee may convey or distribute the assets, having regard only to the claims of which the trustee has notice.

DE MARCO LAWYERS,

794A Pascoe Vale Road, Glenroy 3046.

HEATHER LOW, late of Samarinda Lodge, 286 High Street, Ashburton, Victoria, retired, deceased.

Creditors, next-of-kin and others having claims in respect of the estate of the deceased, who died on 16 November 2022, are required by the executor, Kim Claudia Steele, to send particulars of their claims to the undermentioned solicitors within 60 days from the date of publication of this notice, after which date the executor may convey or distribute the assets,

having regard only to the claims of which the executor then has notice.

DEVENISH LAWYERS, PO Box 4276, Ringwood, Victoria 3134.

Trustee Act 1958

SECTION 33 NOTICE

Notice to Claimants

JEANNE ELIZABETH LEATHAM, late of 1235 Mansfield-Woods Point Road, Piries, Victoria 3723, deceased.

Creditors, next-of-kin and others having claims in respect of the estate of the deceased, who died on 17 October 2022, are required by Timothy William Leatham and Richard John Leatham, care of Foster Legal Lawyers, PO Box 160, Mansfield, Victoria 3724, the administrator of the estate of the deceased, to send particulars of their claims by 24 April 2023, after which date the administrator may convey or distribute the assets, having regard only to the claims of which they then have notice.

Trustee Act 1958

SECTION 33 NOTICE

Notice to Claimants

CHARLES GODWIN CLARK, late of Unit 2, 358 Glenferrie Road, Malvern, Victoria, mechanical engineer, deceased.

Creditors, next-of-kin and others having claims in respect of the estate of the deceased, who died on 5 August 2022, are required by Richard Godwin Clark, Peter Telford Clark and Merial Joan Clark, care of Hartwell Legal of 8/1 Milton Parade, Malvern, Victoria 3144, the executors of the estate of the deceased, to send particulars of their claims by 24 April 2023, after which date the executors may convey or distribute the assets, having regard only to the claims of which they then have notice.

HARTWELL LEGAL, 8/1 Milton Parade, Malvern, Victoria 3144.

Re: MICHAEL MYLES RYAN, deceased, of 37 Bay Road, Sandringham, Victoria, retired.

Creditors, next-of-kin and others having claims in respect to the estate of the deceased,

who died on 25 November 2022, are required to send particulars of their claims to the executor, Hannah Hutchinson, care of 273 Hampton Street, Hampton, Victoria 3188, by 26 April 2023, after which date the executor may convey or distribute the assets, having regard only to the claims of which she may then have notice.

KEITH R. CAMERON SOLICITORS, 273 Hampton Street, Hampton, Victoria 3188.

Re: INGEBORG DEDIC, late of Unit 2, 151 Beach Road, Sandringham, Victoria, retired, deceased.

Creditors, next-of-kin and others having claims in the respect of the estate of INGEBORG DEDIC, deceased, who died on 10 January 2023, are required by the trustee, Dragan Dedic, to send particulars of their claim to the undermentioned firm by a date not later than two months from the date of publication hereof, after which date the trustee will convey or distribute assets, having regard only to the claims of which he then has notice.

KINGSTON LAWYERS PTY LTD, barristers and solicitors, 8 Station Road, Cheltenham, Victoria 3192.

DENIS JOHN BINGHAM, late of 37 Mayston Street, Hawthorn East, in the State of Victoria, retired, deceased.

Creditors, next-of-kin and others having claims in respect of the estate of the deceased, who died on 6 November 2022, are required by Judith Margaret Bingham, the executor of the deceased, to send particulars of their claims to the care of the undermentioned lawyers by 23 April 2023, after which date the executor may convey or distribute the assets, having regard only to the claims of which she then has notice.

LEGAL ESSENTIALS PTY LTD, PO Box 138, Collins Street West, Victoria 8007.

Re: AILEEN LOLA DAWN HINCHLIFFE, in the Will called Aileeen Lola Dawn Hinchliffe, late of 17 Jolimont Road, Forest Hill, Victoria, deceased.

Creditors, next-of-kin and others having claims in respect of the estate of the deceased, who

died on 17 July 2022, are required by the trustee, Angela Aileen Van Den Helm, to send particulars to the trustee, care of the undermentioned solicitors, by Wednesday 26 April 2023, after which date the trustee may convey or distribute the assets, having regard only to the claims of which the trustee then has notice.

MAHONS with Yuncken & Yuncken, solicitors, Level 1, 177 Surrey Road, Blackburn, Victoria 3130. TMM:2221789.

Re: LINDA SUSAN KENNY, deceased.

Creditors, next-of-kin and others having claims in respect of the estate of the deceased, who died on 5 September 2022, are required by the legal representative, Matthew David Armstrong, to send particulars to the legal representative, care of Moores, Level 1, 5 Burwood Road, Hawthorn, Victoria, by 27 April 2023, after which date the legal representative may convey or distribute the assets, having regard only to the claims of which the legal representative has notice.

MOORES.

Level 1, 5 Burwood Road, Hawthorn, Victoria 3122.

MICHAEL ANTONIADES, late of Black Rock, Victoria.

Creditors, next-of-kin and others having claims in respect of the estate of the deceased, who died on 4 June 2022, are required to send particulars of their claims to the executors, care of Nathan Yii Lawyers Pty Ltd, Level 1, 34 Queen Street, Melbourne, Victoria 3000, by 7 May 2023, after which date the executors may convey or distribute the assets, having regard only to the claims of which they may then have notice.

Re: JEFFREY OWEN COX, late of St Elmos Nursing Home, 85 Commercial Road, Yarram, Victoria 3971.

Creditors, next-of-kin and others having claims in respect of the estate of the deceased, who died on 18 June 2022, are required by the executor, Clive William White, care of the undermentioned firm, to send particulars to the executor by a date not later than two months

from the date of publication hereof, after which date the executor may convey or distribute the assets, having regard only to the claims of which the executor has notice.

OAKLEYS WHITE LAWYERS, 65 Main Street, Foster 3960.

ARTHUR MAURICE SCOVELL, late of Isomer Aged Care, 1273 Wellington Road, Lysterfield, Victoria 3156, deceased.

Creditors, next-of-kin and others having claims in respect of the Will of the abovenamed deceased, who died on 5 October 2022, are required by the executor, Malcolm Fredericks, care of Level 13, 636 St Kilda Road, Melbourne, Victoria 3004, to send particulars of their claims to him by 27 April 2023, after which date the executor may convey or distribute the assets, having regard only to the claims of which he then has notice. Probate was granted in Victoria on 7 February 2023.

Patrick Robertson, partner, PARTNERS LEGAL SOLUTIONS PTY LTD, Level 13, 636 St Kilda Road, Melbourne, Victoria 3004.

BRIAN ERIC KRAHNERT, late of Costa House, 1 Investigator Avenue, Lara, Victoria, deceased.

Creditors, next-of-kin and others having claims in respect of the estate of the abovenamed deceased, who died on 15 February 2022, are required by the trustee, Alison Toni O'Reilly, to send particulars of their claims to the trustee, in the care of the undermentioned legal practitioner, within 60 days from the date of publication of this notice, after which date the trustee may convey or distribute the assets, having regard only to the claims of which she then has notice.

RALPH JAMES SMITH, solicitor, 6 The Centreway, Lara, Victoria 3212.

Re: KEN CHAN, also known as Kenny Chan, late of 132 Edgevale Road, Kew, Victoria, IT consultant, deceased.

Creditors, next-of-kin and others having claims in respect of the estate of the abovenamed deceased, who died on 10 July 2022, are

required by the executors, Mei Wan Lim and Peter Chan, to send particulars of their claims to them, care of the undermentioned solicitors, by 1 May 2023, after which date they may convey or distribute the assets, having regard only to the claims of which they then have notice.

RENNICK & GAYNOR, solicitors, 431 Riversdale Road, Hawthorn East, Victoria 3123.

Ref: EMC: 223200.

G 8

Re: KONSTANTINOS DIAMANTIS, late of 31 Bethell Avenue, Parkdale, Victoria, pensioner, deceased.

Creditors, next-of-kin and others having claims in respect of the estate of the deceased, who died on 24 August 2022, are required by Tony Diamantis, the trustee of the estate of the deceased, to send particulars of their claims to him, care of the undermentioned lawyers, by 1 May 2023, after which date the trustee may convey or distribute the assets, having regard only to the claims of which the trustee has notice. RUSSO PELLICANO CARLEI LAWYERS,

Re: WILLIAM NICHOLAS TREVILLIAN, late of 54 Temple Road, Selby, in the State of Victoria, retired, deceased.

43 Atherton Road, Oakleigh, Victoria 3166.

Creditors, next-of-kin and others having claims in respect of the estate of the deceased, who died on 21 September 2022, are required by Kathleen Teresa Watson and Nicole Ruth Trevillian, the trustees of the estate of the deceased, to send particulars of their claims to them, care of the undermentioned lawyers, by 1 May 2023, after which date the trustees may convey or distribute the assets, having regard only to the claims of which the trustees have notice.

RUSSO PELLICANO CARLEI LAWYERS, 43 Atherton Road, Oakleigh, Victoria 3166.

Re: VALERIE GILLIAN KEWISH, also known as Jill Valerie Kewish, late of Unit 5, 50 Washington Street, Toorak 3142.

Creditors, next-of-kin and others having claims in respect of the estate of the deceased, who died on 26 October 2022, are required by the personal representatives, Geoffrey David Guest

and Stacy Malcolm Kewish-Lucas, care of the undermentioned solicitors, to send particulars to them by 27 April 2023, after which date the said personal representatives may convey or distribute the assets, having regard only to the claims of which they then have notice.

TUCKER PARTNERS.

Level 34, 360 Collins Street, Melbourne 3000.

Estate of PAUL AZZOPARDI.

Creditors, next-of-kin and others having claims in respect of the estate of PAUL AZZOPARDI, deceased, late of 127 Suspension Street, Ardeer, retired, who died on 3 July 2022, are requested to send particulars of their claims to the executor, Jane Farrugia, care of the undersigned solicitors, by 18 April 2023, after which date the executor will convey or distribute the assets, only having regard to the claims of which she then has notice. Probate was granted in Victoria on 18 October 2022.

WPC LAWYERS, solicitors, 33 Bakery Square, Melton, Victoria 3337.

ADVERTISEMENT OF ONLINE AUCTION BY THE SHERIFF

On Tuesday 28 March 2023 at 11.00 am, unless process is stayed or satisfied, all the estate and interest, if any, of Sivakumar (also known as Siva Kumar) Arumugam, of 91 Bukit Drive, 08–23 The Raintree, Singapore, in the lands described below, will be auctioned as:

One (1) lot (property 1 and property 2 together) online by the Sheriff.

Property 1.

Siva Kumar Arumugam, sole proprietor of an estate in fee simple in the land described in Certificate of Title Volume 11479 Folio 681, upon which is an apartment tower complex and known as Unit 3904, 639 Lonsdale Street, Melbourne, Victoria 3000.

The following recordings in the Register affect or may affect the land as at 10 January 2023:

- Registered Mortgage AL701982G;
- Registered Caveat AW109223L;
- Registered Caveat AW335530N;
- Covenant PS633275D;
- Owners Corporation 1 Plan No. PS633275D;

- Owners Corporation 2 Plan No. PS633275D;
- Owners Corporation 5 Plan No. PS633275D;
- Agreement section 173 Planning and Environment Act 1987 AJ708511D;
- Agreement section 173 Planning and Environment Act 1987 AK060999R.

Property 2.

Siva Kumar Arumugam, sole proprietor of an estate in fee simple in the land described in Certificate of Title Volume 11479 Folio 540, upon which is an apartment tower complex and known as Unit 2810, 639 Lonsdale Street, Melbourne, Victoria 3000.

The following recordings in the Register affect or may affect the land as at 10 January 2023:

- Registered Mortgage AL701985A;
- Registered Caveat AW109160J;
- Covenant PS633275D;
- Owners Corporation 1 Plan No. PS633275D;
- Owners Corporation 2 Plan No. PS633275D;
- Owners Corporation 5 Plan No. PS633275D;
- Agreement section 173 **Planning and Environment Act 1987** AJ708511D;
- Agreement section 173 **Planning and Environment Act 1987** AK060999R.

The Sheriff is unable to provide access to these properties. Refer to the advertisement on realestate.com.au for further information.

Terms: 10% deposit on the fall of the hammer. Balance within 14 days unless as stated in particulars of sale in contract of sale. Payment is by EFT only, using OSKO.

Note: This is an online auction only. Online registration is required. A copy of the registration form can be obtained from the website listed below. All registration forms must be emailed to realestatesection@justice.vic.gov.au prior to the auction to participate.

Please visit the Sheriff's Office Victoria Real Estate Section website at www.justice. vic.gov.au/sheriffrealestate for an information sheet on Sheriff's Auctions, a contract of sale and further information. Alternately, you can contact the Sheriff's Office Victoria Real Estate Section at realestatesection@justice.vic.gov.au

SHERIFF OF VICTORIA

ADVERTISEMENT OF ONLINE AUCTION BY THE SHERIFF

On Tuesday 28 March 2023 at 11.00 am, unless process is stayed or satisfied, all the estate and interest, if any, of the person(s) named below, in the land described below, will be auctioned online by the Sheriff.

Con Kalioglou of Unit 401, 952–954 High Street, Reservoir, Victoria 3073, sole proprietor of an estate in fee simple in the land described in Certificate of Title Volume 11815 Folio 681, upon which is erected a unit and known as Unit 401, 20 Bedford Street, Reservoir, Victoria 3073.

The following recordings in the Register affect or may affect the land as at 9 February 2023:

- Covenant as part of 1800312;
- Owners Corporation 1 plan No. PS736075N.

The Sheriff is unable to provide access to these properties. Refer to the advertisement on realestate.com.au for further information.

Terms: 10% deposit on the fall of the hammer. Balance within 14 days unless as stated in particulars of sale in contract of sale. Payment is by EFT only, using OSKO.

Note: This is an online auction only. Online registration is required. A copy of the registration form can be obtained from the website listed below. All registration forms must be emailed to realestatesection@justice.vic.gov.au prior to the auction to participate.

Please visit the Sheriff's Office Victoria Real Estate Section website at www.justice. vic.gov.au/sheriffrealestate for an information sheet on Sheriff's Auctions, a contract of sale and further information. Alternately, you can contact the Sheriff's Office Victoria Real Estate Section at realestatesection@justice.vic.gov.au

SHERIFF OF VICTORIA

GOVERNMENT AND OUTER BUDGET SECTOR AGENCIES NOTICES



Notice of Making of Community Amenity Local Law 2023

Notice is given, pursuant to section 74(4) of the **Local Government Act 2020**, that at its meeting held on 15 February 2023, Gannawarra Shire Council resolved to make the Community Amenity Local Law 2023 applying throughout the Municipal District.

The Local Law will take effect from 15 February 2023.

The purposes of this Local Law are to:

- (a) protect and enhance community safety and neighbourhood amenity;
- (b) protect public assets;
- (c) regulate activities and conduct for the benefit of the Municipal District;
- (d) assist Council in maintaining a vibrant, caring and prosperous community which offers social, economic and environmental sustainability and is consistent with Council's overall vision, strategies and policies; and
- (e) provide for the administration of Council's powers and functions.

A copy of the Local Law may be inspected at the Municipal Offices at 47 Victoria Street, Kerang or viewed on Council's website www.gannawarra.vic.gov.au

GEOFF ROLLINSON Chief Executive Officer



INCLUSION OF TREES IN THE CLASSIFIED TREE REGISTER

On 8 February 2023, under subclause 16(1)(a) of the Classified Tree Local Law (the Local Law), Glen Eira City Council resolved to include the trees listed in each item to the Schedule to this notice, nominated under subclause 11(1) of the Local Law, in the Classified Tree Register.

Schedule

Item	Tree	Location
1	Pin Oak (Quercus palustris) – 196/CTR/2021	387 Neerim Road, Carnegie
2	Flax Leaf Paperbark (<i>Melaleuca linariifolia</i>) – 271/CTR/2021	5 Gladwyn Avenue, Bentleigh East
3	Red Ironbark (<i>Eucalyptus sideroxylon</i>) – 315/CTR/2021	6 Lawrance Street, Murrumbeena
4	Tallowwood (<i>Eucalyptus microcorys</i>) – 390/CTR/2022	Glen Huntly Park, Neerim Road, Caulfield East
5	Australian Kauri (<i>Agathis robusta</i>) – 448/CTR/2022	Caulfield Park, Caulfield North

CHRISTIAN RENAUD Authorised Officer

Planning and Environment Act 1987

HOBSONS BAY PLANNING SCHEME

Notice of the Preparation of an Amendment

Amendment C137hbay

The Hobsons Bay City Council has prepared Amendment C137hbay to the Hobsons Bay Planning Scheme.

The Amendment applies to land affected by the Spotswood Activity Centre Structure Plan Heritage Review March 2022.

The Amendment proposes to:

- include 120 additional properties in the existing HO30 Spotswood Residential Heritage Precinct;
- revise the existing HO46 AGM Factory Complex (former), now referred to as Melbourne Glass Bottle Works, and remove HO153 Hugh Lennon Agricultural Implement Works to accurately reflect the extent of historic built fabric at the site;
- introduce six new heritage overlays:
 - HO323 War Service Homes Commission Precinct;
 - o HO324 Alloa Park Estate Precinct;
 - o HO325 Australian Glass Manufacturers Housing Heritage Precinct;
 - o HO326 Spotswood State School;
 - o HO327 Shops at Hudsons Road;
 - o HO328 Baco Food Products Factory;
- update the Schedule to Clause 43.01 Heritage Overlay to reflect the proposed heritage overlay changes identified above and to include the existing incorporated heritage guidelines in Clause 72.04;
- amend planning overlay maps 4HO and 5HO to reflect new and revised heritage overlays identified above;
- amend Schedule to Clause 72.04 (Incorporated Documents) to include Statements of Significance for new and revised heritage overlays;
- amend Schedule to Clause 72.08 (Background Documents) to include reference to 'Spotswood Activity Centre Structure Plan Heritage Review 2022'.

You may inspect the Amendment, any documents that support the Amendment and the

explanatory report about the Amendment, free of charge, at the Hobsons Bay City Council website at https://participate.hobsonsbay.vic.gov.au/amendment-c137; and/or during office hours, at the office of the planning authority, Hobsons Bay City Council Civic Centre, 115 Civic Parade, Altona, Victoria 3018; or at the Department of Transport and Planning website, www.planning.vic.gov.au/public-inspection

Any person who may be affected by the Amendment may make a submission to the planning authority about the Amendment. Submissions must be made in writing giving the submitter's name and contact address, clearly stating the grounds on which the Amendment is supported or opposed and indicating what changes, if any, the submitter wishes to make.

Name and contact details of submitters are required for Council to consider submissions and to notify such persons of the opportunity to attend Council meetings and any public hearing held to consider submissions. The closing date for submissions is 6 April 2023 by 5.00 pm. A submission must be made online at the Hobsons Bay City Council website at https://participate.hobsonsbay.vic.gov.au/amendment-c137 or sent to the Strategic Planning Unit – Amendment C137, PO Box 21, Altona, Victoria 3018, or by email at amendments@hobsonsbay.vic.gov.au (please use Amendment C137 – Submission in the subject line).

The planning authority must make a copy of every submission available at its office and/or on its website for any person to inspect, free of charge, during the Amendment process and for two months after the Amendment comes into operation or lapses. The Privacy Statement on Council's website outlines how personal information is collected and used as part of the Amendment process at https://www.hobsonsbay.vic.gov.au/Website-Information/Privacy

The following panel hearing dates have been tentatively set for this Amendment:

- Directions hearing: week commencing Monday 26 June 2023;
- Panel hearing: week commencing Monday 24 July 2023.

PENELOPE WINSLADE Director Sustainable Communities

Creditors, next-of-kin and others having claims against the estate of any of the undermentioned deceased persons are required to send particulars of their claims to State Trustees Limited, ABN 68 064 593 148, of 1 McNab Avenue, Footscray, Victoria 3011, the personal representative, on or before 27 April 2023, after which date State Trustees Limited may convey or distribute the assets, having regard only to the claims of which State Trustees Limited then has notice.

CAMPBELL, Elizabeth Anne, also known as Elizabeth Campbell, late of Bupa Aged Care, 2 Sullivans Road, Woodend, Victoria 3442, retired, deceased, who died on 5 August 2022.

CARTER, Athene Karen Netherby, late of 2 Hillingdon Place, Prahran, Victoria 3181, deceased, who died on 27 August 2021.

JONES, Brian Arthur, late of 36 Hopetoun Avenue, Mount Martha, Victoria 3934, deceased, who died on 13 July 2022.

KENT, Helen Margaret, late of 82 McCrae Street, Dandenong, Victoria 3175, deceased, who died on 9 July 2022.

LANG, Rodney John, late of Unit 4, 5 Perth Street, Benalla, Victoria 3672, deceased, who died on 8 October 2022.

SIEGEL, Werner, late of Unit 2, 21 Nullawil Street, Springvale, Victoria 3171, retired, deceased, who died on 31 July 2022.

STATTON, Rachel Anne, also known as Rachel-Anne Statton and Rachel Statton, late of 21 Winkler Drive, Taylors Lakes, Victoria 3038, deceased, who died on 6 October 2021.

WALKER, Robert Christopher, late of Westgate Aged Care, 4 William Street, Newport, Victoria 3015, deceased, who died on 25 June 2022.

WOODSFORD, Marjorie, late of Royal Freemasons Bacchus Marsh, 58 Grey Street, Darley, Victoria 3340, retired, deceased, who died on 1 November 2022.

Dated 16 February 2023

Children, Youth and Families Act 2005

NOTICE SPECIFYING VENUE AT WHICH THE CHILDREN'S KOORI COURT (CRIMINAL DIVISION) MAY SIT AND ACT

Pursuant to section 517(2) of the Children, Youth and Families Act 2005, I specify the

following venue of the Children's Court at which the Koori Court (Criminal Division) may sit and act:

Bendigo Law Courts situated at 188 Hargreaves Street, Bendigo, Victoria 3550.

Dated 17 February 2023

JUDGE JACK VANDERSTEEN
President
Children's Court of Victoria



Heritage Act 2017 NOTICE OF REGISTRATION

As Executive Director for the purpose of the **Heritage Act 2017**, I give notice under section 53 that the Victorian Heritage Register is amended by including a place in the Heritage Register:

Number: H2415

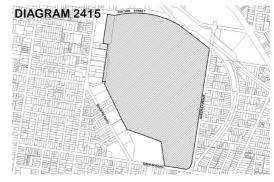
Category: Registered Place Place: Caulfield Racecourse

Location: Normanby Road and Station Street,

Caulfield East

Municipality: Glen Eira City

All of the place shown hatched on Diagram 2415, encompassing all of Allotment A at Caulfield, Parish of Prahran, and part of Plan PC380965 including 20 metres west from the brick wall in the northwest corner of the site.



Dated 23 February 2023

STEVEN AVERY Executive Director

Crown Land (Reserves) Act 1978

G8

ORDER GIVING APPROVAL TO GRANT A LICENCE UNDER SECTIONS 17B(1A) AND 17DA

Under sections 17B and 17DA of the **Crown Land (Reserves) Act 1978**, I, Matthew Jackson, Chief Executive Officer of Parks Victoria, as delegate for the Minister for Environment, being satisfied that there are special reasons which make the granting of a licence reasonable and appropriate in the particular circumstances and to do this will not be substantially detrimental to the use and enjoyment of any adjacent land reserved under the **Crown Land (Reserves) Act 1978**, approve the granting of a licence by Parks Victoria to the Victoria State Emergency Service Authority over part of Point Cook Coastal Park as described in the Schedule below and, in accordance with section 17B(3)(a) of the **Crown Land (Reserves) Act 1978**, state that –

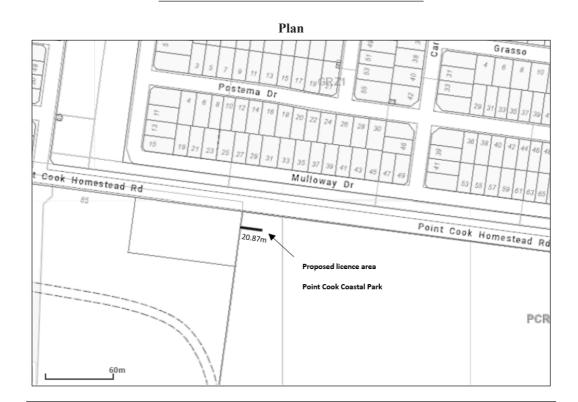
- (a) there are special reasons which make granting a licence reasonable and appropriate in the particular circumstances; and
- (b) to do this will not be substantially detrimental to the use and enjoyment of any adjacent land reserved under the **Crown Land (Reserves) Act 1978**.

SCHEDULE

The line shown on the following plan, being part of the Point Cook Coastal Park reserved as a site for conservation, recreation, leisure, and tourism by Order in Council on 4 December 2001 (vide Government Gazette S 220 4 December 2001, page 2).

Dated 23 January 2023

MATTHEW JACKSON Chief Executive Officer Parks Victoria



278

Crown Land (Reserves) Act 1978

ORDER GIVING APPROVAL TO GRANT A LICENCE UNDER SECTIONS 178 AND 17DA

Under sections 17B and 17DA of the **Crown Land (Reserves)** Act 1978, I, Matthew Jackson, Chief Executive Officer of Parks Victoria, as delegate for the Minister for Environment, being satisfied that there are special reasons which make the granting of a licence reasonable and appropriate in the particular circumstances and to do this will not be substantially detrimental to the use and enjoyment of any adjacent land reserved under the **Crown Land (Reserves)** Act 1978, approve the granting of a licence by Parks Victoria to Development Victoria over part of Birrarung Park as described in the Schedule below and, in accordance with section 17B(3A)(a) of the **Crown Land (Reserves)** Act 1978, state that –

- (a) there are special reasons which make granting a licence reasonable and appropriate in the particular circumstances; and
- (b) to do this will not be substantially detrimental to the use and enjoyment of any adjacent land reserved under the **Crown Land (Reserves) Act 1978**.

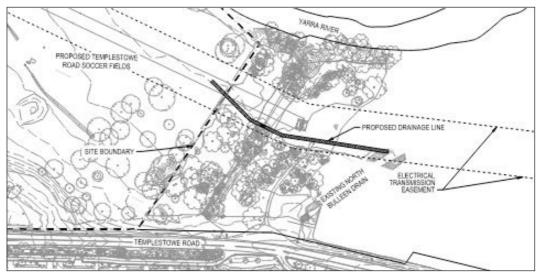
SCHEDULE

The area of land shown hatched on the following plan, being part of the land temporarily reserved as a site for Conservation Recreation Leisure and Tourism by Order in Council dated 4 December 2001 (vide Government Gazette S 220, 4 December 2001, page 15).

Dated 14 February 2023

MATTHEW JACKSON Chief Executive Officer Parks Victoria

Plan



Flora and Fauna Guarantee Act 1988

NOTICE OF FINAL RECOMMENDATION OF THE SCIENTIFIC ADVISORY COMMITTEE

In accordance with section 16F of the Flora and Fauna Guarantee Act 1988 (the Act), the Scientific Advisory Committee (SAC) has made a final recommendation to support the nomination of one item for addition to the Threatened List and one item for addition to the Processes List.

Eligibility for listing is outlined in sections 13 and 16 of the Act and criteria by which the eligibility for listing is determined are outlined in the Flora and Fauna Guarantee Regulations 2020.

Item number	Taxon / Process	Extinction Risk	Category of Threat	Criteria satisfied
901	Fat-tailed Dunnart (Sminthopsis crassicaudata)	Victoria	Vulnerable	5.1.1, 5.1.2
902	Poisoning of native wildlife by anticoagulant rodenticides (Potentially Threatening Process)	N/A	N/A	1.1

Item 901 is eligible for addition to the Threatened List and item 902 is eligible for addition to the Processes List as they satisfy at least one of the criteria for listing.

Forests Act 1958

DETERMINATION OF FIREWOOD COLLECTION AREAS

I, Carsten Nannestad, Acting Deputy Chief Fire Officer, Loddon Mallee Region, Department of Energy, Environment and Climate Action, make the following determination under section 57U of the Forests Act 1958.

Definitions

In this determination and with reference to the numbered item in the table in the determination:

- closing date, being the date of revocation of the determination of the firewood collection area, means the date specified in column 6 of the item;
- (b) opening date, being the date on which the determination of the firewood collection area comes into operation, means the date specified in column 5 of the item.

Determination

Each area of State forest shown hatched on a plan lodged in the Central Plan Office of the Department of Transport and Planning, the number of which is shown in column 1 of the item in the table in this determination, is a firewood collection area for the purposes of section 57U of the Forests Act 1958, effective from the opening date for that area until the closing date for that area (inclusive).

Being satisfied that it is necessary to do so for management of the supply of fallen or felled trees for domestic use as firewood in the region of the State comprising of the Shires of Buloke, Campaspe, Central Goldfields, Gannawarra, Hepburn, Loddon, Macedon Ranges, Mitchell, Mt Alexander, Northern Grampians, Pyrenees, Strathbogie and Greater Bendigo, Greater Shepparton City Councils, I specify that only the following classes of persons (or their nominees) may cut and take away fallen or felled trees in the firewood collection area:

- residents of the Shire of Buloke; (a)
- residents of the Shire of Campaspe; (b)
- (c) residents of the Shire of Central Goldfields:
- (d) residents of the Shire of Gannawarra;
- (e) residents of the Greater Bendigo City Council;

(f)

- residents of the Greater Shepparton City Council;
- (g) residents of the Shire of Hepburn;
- (h) residents of the Shire of Loddon;
- (i) residents of the Shire of Macedon Ranges;
- (j) residents of the Shire of Mitchell;
- (k) residents of the Shire of Mt Alexander;
- (l) residents of the Shire of Northern Grampians;
- (m) residents of the Shire of Pyrenees;
- (n) residents of the Shire of Strathbogie.

Table - Firewood collection areas

Item	Column 1	Column 2	Column 3	Column 4	Column 5	Column 6
No.	LEGL No.	DEECA region	DEECA district	Name of firewood collection area	Opening date	Closing date
1	23-068	Loddon Mallee	Murray Goldfields	ALFS Dam	1/03/2023	30/06/2023
2	23-067	Loddon Mallee	Murray Goldfields	Baggies A	1/03/2023	30/06/2023
3	23-064	Loddon Mallee	Murray Goldfields	Broad Track	1/03/2023	30/06/2023
4	23-059	Loddon Mallee	Murray Goldfields	Bulldog	1/03/2023	30/06/2023
5	23-062	Loddon Mallee	Murray Goldfields	Cains North F (South)	1/03/2023	30/06/2023
6	23-066	Loddon Mallee	Murray Goldfields	Graveyard – Stovewood	1/03/2023	30/06/2023
7	23-055	Loddon Mallee	Murray Goldfields	Harper Quin	1/03/2023	30/06/2023
8	23-052	Loddon Mallee	Murray Goldfields	Homebush DFW	1/03/2023	30/06/2023
9	23-065	Loddon Mallee	Murray Goldfields	M2 Track – Stovewood	1/03/2023	30/06/2023
10	23-051	Loddon Mallee	Murray Goldfields	Miles Loop	1/03/2023	30/06/2023
11	23-111	Loddon Mallee	Murray Goldfields	Mortimer Rd Planned Burn	1/03/2023	17/03/2023
12	22-258	Loddon Mallee	Murray Goldfields	Myers Flat State Forest DFW 1	1/03/2023	30/06/2023
13	23-063	Loddon Mallee	Murray Goldfields	Norbury's West	1/03/2023	30/06/2023
14	23-069	Loddon Mallee	Murray Goldfields	Rushworth DFW1	1/05/2023	30/06/2023
15	23-070	Loddon Mallee	Murray Goldfields	Rushworth DFW2	1/05/2023	30/06/2023

16	23-056	Loddon Mallee	Murray Goldfields	Sandon SF Domestic Firewood	1/03/2023	30/06/2023
17	23-053	Loddon Mallee	Murray Goldfields	Smiths	1/03/2023	30/06/2023
18	23-060	Loddon Mallee	Murray Goldfields	Sporting Flat	1/03/2023	30/06/2023
19	23-057	Loddon Mallee	Murray Goldfields	Tunnel Track	1/05/2023	30/06/2023
20	23-054	Loddon Mallee	Murray Goldfields	Wellsford State Forest DFW	1/03/2023	30/06/2023
21	23-061	Loddon Mallee	Murray Goldfields	West Pieper	1/03/2023	30/06/2023

Notes

- 1. The information in columns 2, 3 and 4 of the table is for information only.
- 2. **DEECA** means Department of Energy, Environment and Climate Action.
- 3. The legal plan of any firewood collection area may be obtained from the Central Plan Office of the Department of Transport and Planning see www.landata.vic.gov.au select Central Plan Office, and LEGL Plan. Maps of firewood collection areas that are open from time to time may be obtained from <www.ffm.vic.gov.au/firewood>.
- 4. There are no firewood collection areas open outside the firewood collection seasons as defined in the **Forests Act 1958**.
- 5. When a class of person is specified in relation to the firewood collection area under this determination, it is an offence under section 57W of the **Forests Act 1958** for any person who is not a member of that class or their nominee to cut and take away fallen or felled trees from that area.

Dated 15 February 2023

CARSTEN NANNESTAD

Acting Deputy Chief Fire Officer, Loddon Mallee Region, Department of Energy, Environment and Climate Action as delegate of the Secretary to the Department of Energy, Environment and Climate Action

Forests Act 1958

DETERMINATION OF FIREWOOD COLLECTION AREAS

I, Carsten Nannestad, Acting Deputy Chief Fire Officer, Loddon Mallee Region, Department of Energy, Environment and Climate Action, make the following determination under section 57U of the Forests Act 1958.

Definitions

In this determination and with reference to the numbered item in the table in the determination:

- (a) *closing date*, being the date of revocation of the determination of the firewood collection area, means the date specified in column 6 of the item;
- (b) *opening date*, being the date on which the determination of the firewood collection area comes into operation, means the date specified in column 5 of the item.

Determination

Each area of State forest shown hatched on a plan lodged in the Central Plan Office of the Department of Transport and Planning, the number of which is shown in column 1 of the item in the table in this determination, is a firewood collection area for the purposes of section 57U of the **Forests Act 1958**, effective from the opening date for that area until the closing date for that area (inclusive).

Being satisfied that it is necessary to do so for management of the supply of fallen or felled trees for domestic use as firewood in the region of the State comprising the shires of Campaspe, Gannawarra, Loddon and Swan Hill Rural City Council, I specify that only the following classes of persons (or their nominees) may cut and take away fallen or felled trees in the firewood collection area:

- (a) residents of the Shire of Campaspe;
- (b) residents of the Shire of Gannawarra;
- (c) residents of the Shire of Loddon;
- (d) residents of the Swan Hill Rural City Council.

707 1 1	T7.	11 4*	
Table –	Firewood	collection	areas

Item	Column 1	Column 2	Column 3	Column 4	Column 5	Column 6
No.	LEGL No.	DEECA region	DEECA district	Name of firewood collection area	Opening date	Closing date
1	23-058	Loddon Mallee	Murray Goldfields	Little Iron Punt Lagoon	1/04/2023	30/06/2023

Notes

- 1. The information in columns 2, 3 and 4 of the table is for information only.
- 2. **DEECA** means Department of Energy, Environment and Climate Action.
- 3. The legal plan of any firewood collection area may be obtained from the Central Plan Office of the Department of Transport and Planning see www.landata.vic.gov.au select Central Plan Office, and LEGL Plan. Maps of firewood collection areas that are open from time to time may be obtained from <www.ffm.vic.gov.au/firewood>.
- 4. There are no firewood collection areas open outside the firewood collection seasons as defined in the **Forests Act 1958**.
- 5. When a class of person is specified in relation to the firewood collection area under this determination, it is an offence under section 57W of the **Forests Act 1958** for any person who is not a member of that class or their nominee to cut and take away fallen or felled trees from that area.

Dated 15 February 2023

CARSTEN NANNESTAD

Acting Deputy Chief Fire Officer, Loddon Mallee Region, Department of Energy, Environment and Climate Action as delegate of the Secretary to the Department of Energy, Environment and Climate Action

Forests Act 1958

DETERMINATION OF FIREWOOD COLLECTION AREAS

I, Sam Quigley, Deputy Chief Fire Officer, Gippsland Region, Department of Energy, Environment and Climate Action, make the following determination under section 57U of the Forests Act 1958.

Definitions

In this determination and with reference to a numbered item in the table in the determination:

- (a) *closing date*, being the date of revocation of the determination of a firewood collection area, means the date specified in column 6 of the item;
- (b) *opening date*, being the date on which the determination of a firewood collection area comes into operation, means the date specified in column 5 of the item or, if no date is specified, the date on which this determination is published in the Government Gazette.

Determination

Each area of State forest shown hatched on a plan lodged in the Central Plan Office of the Department of Transport and Planning, the number of which is shown in column 1 of an item in the table in this determination, is a firewood collection area for the purposes of section 57U of the **Forests Act 1958**, effective from the opening date for that area until the closing date for that area (inclusive).

Table - Firewood collection areas

Item	Column 1	Column 2	Column 3	Column 4	Column 5	Column 6
No.	LEGL No.	DEECA region	DEECA district	Name of firewood collection area	Opening date	Closing date
1	LEGL./22-248	Gippsland	Latrobe	Aberfeldy North	1/03/2023	30/06/2023
2	LEGL./22-067	Gippsland	Latrobe	Boola	1/03/2023	30/06/2023
3	LEGL./22-237	Gippsland	Latrobe	C22 Track	1/03/2023	30/06/2023
4	LEGL./22-070	Gippsland	Latrobe	Loch	1/03/2023	30/06/2023
5	LEGL./22-249	Gippsland	Latrobe	Neerim East	1/03/2023	30/06/2023
6	LEGL./22-071	Gippsland	Latrobe	Rawson	1/03/2023	30/06/2023
7	LEGL./22-072	Gippsland	Latrobe	Tanjil Bren	1/03/2023	30/06/2023
8	LEGL./22-239	Gippsland	Latrobe	Tanjil South	1/03/2023	30/06/2023
9	LEGL./22-250	Gippsland	Latrobe	Tarago	1/03/2023	30/06/2023
10	LEGL./22-251	Gippsland	Latrobe	Thomson	1/03/2023	30/06/2023
11	LEGL./22-074	Gippsland	Latrobe	Toongabbie	1/03/2023	30/06/2023
12	LEGL./22-252	Gippsland	Latrobe	Walhalla	1/03/2023	30/06/2023
13	LEGL./22-064	Gippsland	Macalister	Alberton West	1/03/2023	30/06/2023
14	LEGL./21-136	Gippsland	Macalister	Ben Cruachan	1/03/2023	30/06/2023
15	LEGL./21-030	Gippsland	Macalister	Briagolong	1/03/2023	30/06/2023
16	LEGL./21-137	Gippsland	Macalister	Cobbannah	1/03/2023	30/06/2023
17	LEGL./22-079	Gippsland	Macalister	Dargo High Plains	1/03/2023	30/06/2023
18	LEGL./21-599	Gippsland	Macalister	Darriman	1/03/2023	30/06/2023
19	LEGL./21-125	Gippsland	Macalister	Gibraltar Range	1/03/2023	30/06/2023
20	LEGL./22-253	Gippsland	Macalister	Giffard West	1/03/2023	30/06/2023
21	LEGL./21-601	Gippsland	Macalister	Gormandale	1/03/2023	30/06/2023
22	LEGL./21-126	Gippsland	Macalister	Licola	1/03/2023	30/06/2023
23	LEGL./21-127	Gippsland	Macalister	Moornappa	1/03/2023	30/06/2023
24	LEGL./21-128	Gippsland	Macalister	Punchen Budwuid	1/03/2023	30/06/2023
25	LEGL./21-129	Gippsland	Macalister	Sounding Gap	1/03/2023	30/06/2023
26	LEGL./21-130	Gippsland	Macalister	Stockdale	1/03/2023	30/06/2023
27	LEGL./22-254	Gippsland	Macalister	Stoney Creek	1/03/2023	30/06/2023
28	LEGL./21-132	Gippsland	Macalister	Valencia Creek	1/03/2023	30/06/2023
29	LEGL./22-255	Gippsland	Macalister	Willung South	1/03/2023	30/06/2023

30	LEGL./21-603	Gippsland	Macalister	Won Wron	1/03/2023	30/06/2023
31	LEGL./22-256	Gippsland	Macalister	Woodside	1/03/2023	30/06/2023
32	LEGL./22-247	Gippsland	Macalister	Woolenook	1/03/2023	30/06/2023
33	LEGL./23-071	Gippsland	Snowy	Bemm Mt Raymond	1/03/2023	30/06/2023
34	LEGL./21-747	Gippsland	Snowy	Bemm Tamboon	1/03/2023	30/06/2023
35	LEGL./20-368	Gippsland	Snowy	Bendoc East	1/03/2023	30/06/2023
36	LEGL./20-369	Gippsland	Snowy	Bendoc West	1/03/2023	30/06/2023
37	LEGL./20-370	Gippsland	Snowy	Bonang	1/03/2023	30/06/2023
38	LEGL./20-371	Gippsland	Snowy	Buldah	1/03/2023	30/06/2023
39	LEGL./21-748	Gippsland	Snowy	Cann Valley Drummer	1/03/2023	30/06/2023
40	LEGL./21-749	Gippsland	Snowy	Club Terrace	1/03/2023	30/06/2023
41	LEGL./23-072	Gippsland	Snowy	Combienbar	1/03/2023	30/06/2023
42	LEGL./23-073	Gippsland	Snowy	Drummer East	1/03/2023	30/06/2023
43	LEGL./23-074	Gippsland	Snowy	Merremingger	1/03/2023	30/06/2023
44	LEGL./22-229	Gippsland	Snowy	Murrungowar	1/03/2023	30/06/2023
45	LEGL./22-230	Gippsland	Snowy	Orbost	1/03/2023	30/06/2023
46	LEGL./23-075	Gippsland	Snowy	Tamboon	1/03/2023	30/06/2023
47	LEGL./21-605	Gippsland	Snowy	Tubbut Amboyne	1/03/2023	30/06/2023
48	LEGL./22-231	Gippsland	Snowy	Waygara Hartland	1/03/2023	30/06/2023
49	LEGL./23-076	Gippsland	Snowy	Wingan	1/03/2023	30/06/2023
50	LEGL./21-014	Gippsland	Snowy	Yalmy	1/03/2023	30/06/2023
51	LEGL./23-077	Gippsland	Tambo	Beloka	1/03/2023	30/06/2023
52	LEGL./21-751	Gippsland	Tambo	Birregun	1/03/2023	30/06/2023
53	LEGL./22-241	Gippsland	Tambo	Brookville	1/03/2023	30/06/2023
54	LEGL./23-078	Gippsland	Tambo	Bruthen	1/03/2023	30/06/2023
55	LEGL./23-079	Gippsland	Tambo	Bullumwaal Mount Alfred	1/03/2023	30/06/2023
56	LEGL./23-080	Gippsland	Tambo	Bullumwaal Nicholson	1/03/2023	30/06/2023
57	LEGL./22-243	Gippsland	Tambo	Cobungra	1/03/2023	30/06/2023
58	LEGL./22-234	Gippsland	Tambo	Colquhoun	1/03/2023	30/06/2023
59	LEGL./22-061	Gippsland	Tambo	Gingee Munjie	1/03/2023	30/06/2023
60	LEGL./22-062	Gippsland	Tambo	Glen Valley	1/03/2023	30/06/2023
61	LEGL./21-024	Gippsland	Tambo	Kenny	1/03/2023	30/06/2023
62	LEGL./21-134	Gippsland	Tambo	Lower Tostaree	1/03/2023	30/06/2023
63	LEGL./22-235	Gippsland	Tambo	Marthavale	1/03/2023	30/06/2023
64	LEGL./23-082	Gippsland	Tambo	Morris Peak	1/03/2023	30/06/2023

65	LEGL./20-192	Gippsland	Tambo	Mt Kosciuszko Lookout	1/03/2023	30/06/2023
66	LEGL./21-744	Gippsland	Tambo	Nowa Nowa Kenny	1/03/2023	30/06/2023
67	LEGL./23-083	Gippsland	Tambo	Nunnett	1/03/2023	30/06/2023
68	LEGL./23-081	Gippsland	Tambo	Nunniong	1/03/2023	30/06/2023
69	LEGL./22-063	Gippsland	Tambo	Splitters	1/03/2023	30/06/2023
70	LEGL./23-084	Gippsland	Tambo	Tara Waygara	1/03/2023	30/06/2023
71	LEGL./23-085	Gippsland	Tambo	Tulloch Ard	1/03/2023	30/06/2023
72	LEGL./21-606	Gippsland	Tambo	Woolshed Creek	1/03/2023	30/06/2023

Notes

- 1. The information in columns 2, 3 and 4 of the table is for information only.
- 2. **DEECA** means Department of Energy, Environment and Climate Action.
- 3. The legal plan of any firewood collection area may be obtained from the Central Plan Office of the Department of Transport and Planning see <www.landata.vic.gov.au> select Central Plan Office, and LEGL Plan. Maps of firewood collection areas that are open from time to time may be obtained from <www.ffm.vic.gov.au/firewood>.
- 4. There are no firewood collection areas open outside the firewood collection seasons as defined in the **Forests Act 1958**.

Dated 15 February 2023

SAM QUIGLEY

Deputy Chief Fire Officer, Gippsland Region Department of Energy, Environment and Climate Action as delegate of the Secretary to the Department of Energy, Environment and Climate Action

Forests Act 1958

DETERMINATION OF FIREWOOD COLLECTION AREAS

I, Tony J. English, Director, Forest and Fire Operations, Deputy Chief Fire Officer, Grampians, Department of Energy, Environment and Climate Action, make the following determination under section 57U of the **Forests Act 1958**.

Definitions

In this determination and with reference to a numbered item in the table in the determination:

- (a) *closing date*, being the date of revocation of the determination of a firewood collection area, means the date specified in column 6 of the item;
- (b) *opening date*, being the date on which the determination of a firewood collection area comes into operation, means the date specified in column 5 of the item or, if no date is specified, the date on which this determination is published in the Government Gazette.

Determination

Each area of State Forest shown hatched on a plan lodged in the Central Plan Office of the Department of Transport and Planning, the number of which is shown in column 1 of an item in the table in this determination, is a firewood collection area for the purposes of section 57U of the **Forests Act 1958**, effective from the opening date for that area until the closing date for that area (inclusive).

Table - Firewood collection areas

Item	Column 1	Column 2	Column 3	Column 4	Column 5	Column 6
No.	LEGL No.	DEECA region	DEECA district	Name of firewood collection area	Opening date	Closing date
1	LEGL./18-344	Grampians	Midlands	Trentham – Firth Road – Road Side thinning	01/03/2023	30/06/2023
2	LEGL./18-372	Grampians	Midlands	Beaufort – Farley Lane	01/03/2023	30/06/2023
3	LEGL./18-373	Grampians	Midlands	Beaufort – Carngham Road	01/03/2023	30/06/2023
4	LEGL./20-012	Grampians	Midlands	Creswick – Niggle Road	01/03/2023	30/06/2023
5	LEGL./20-257	Grampians	Midlands	Daylesford – Mill Road – Road Side Thinning	01/03/2023	30/06/2023
6	LEGL./21-617	Grampians	Midlands	Beaufort – Buckingham Creek – Road Side Collection	01/03/2023	30/06/2023
7	LEGL./21-618	Grampians	Midlands	Mt Cole – Victoria Hill – Roadside Collection	01/03/2023	30/06/2023
8	LEGL./22-081	Grampians	Midlands	Ross Creek – Corio Dam	01/05/2023	30/06/2023
9	LEGL./22-082	Grampians	Midlands	Creswick – Tambo Road	01/03/2023	30/06/2023
10	LEGL./22-083	Grampians	Midlands	Mt Cole – Lower Wimmera Road – Roadside Collection	01/03/2023	30/06/2023
11	LEGL./22-085	Grampians	Midlands	Barkstead – Rocklyn Road – Roadside Collection	01/03/2023	30/06/2023
12	LEGL./22-209	Grampians	Midlands	Glenlyon – Denver Road – Roadside Collection	01/03/2023	30/06/2023
13	LEGL./22-213	Grampians	Midlands	Ashbourne – Burnt Mill Road – Roadside Collection	01/03/2023	30/06/2023
14	LEGL./22-217	Grampians	Midlands	Ross Creek – Carey Road – Roadside Collection	01/03/2023	30/06/2023

15	LEGL./23-146	Grampians	Midlands	Linton – Cherry Tree Road – Roadside Collection	01/03/2023	30/06/2023
16	LEGL./22-219	Grampians	Midlands	Beaufort – Larkin Road – Roadside Collection	01/03/2023	30/06/2023
17	LEGL./22-220	Grampians	Midlands	Beaufort – Waterloo Track – Roadside Collection	01/03/2023	30/06/2023
18	LEGL./23-137	Grampians	Midlands	Lal Lal – Flagstaff Road – Roadside Collection	01/03/2023	30/06/2023
19	LEGL./23-138	Grampians	Midlands	Linton – Linton State Forest – Roadside Collection	01/03/2023	30/06/2023
20	LEGL./23-139	Grampians	Midlands	Enfield – Treloar's Road – Roadside Collection	01/03/2023	30/06/2023
21	LEGL./23-140	Grampians	Midlands	Waterloo SF - North South Track - Roadside Collection	01/03/2023	30/06/2023
22	LEGL./23-141	Grampians	Midlands	Blakeville – Cricket Ground Track – Roadside Collection	01/03/2023	30/06/2023
23	LEGL./23-142	Grampians	Midlands	Hepburn – Cricket Willow – Roadside Collection	01/03/2023	30/06/2023
24	LEGL./23-143	Grampians	Midlands	Trentham – Gibbs Access Road – Roadside Collection	01/03/2023	30/06/2023
25	LEGL./23-144	Grampians	Midlands	Blakeville – Camp Road – Roadside Collection	01/03/2023	30/06/2023
26	LEGL./17-002	Grampians	Wimmera	Brynterion Plantation	01/03/2023	30/06/2023
27	LEGL./23-147	Grampians	Wimmera	Kadnook – Powers Creek	01/03/2023	30/06/2023
28	LEGL./19-204	Grampians	Wimmera	Barrett – Dogwood Road	01/03/2023	30/06/2023
29	LEGL./20-342	Grampians	Wimmera	Wail – Broken Dam	01/03/2023	30/06/2023

Notes

- 1. The information in columns 2, 3 and 4 of the table is for information only.
- 2. **DEECA** means Department of Energy, Environment and Climate Action.
- 3. The legal plan of any firewood collection area may be obtained from the Central Plan Office of the Department of Transport and Planning see https://www.landata.vic.gov.au, select Central Plan Office, and LEGL Plan. Maps of firewood collection areas that are open from time to time may be obtained from www.ffm.vic.gov.au/firewood.
- 4. There are no firewood collection areas open outside the firewood collection seasons as defined in the **Forests Act 1958**.

Dated 17 February 2023

TONY J. ENGLISH

Director, Forest and Fire Operations,
Deputy Chief Fire Officer, Grampians Region
Department of Energy, Environment and Climate Action
as delegate of the Secretary to the
Department of Energy, Environment and Climate Action

Forests Act 1958

DETERMINATION OF FIREWOOD COLLECTION AREAS

I, Jarrod Hayse, Assistant Deputy Chief Fire Officer, Hume Region, Department of Energy, Environment and Climate Action, make the following determination under section 57U of the Forests Act 1958.

Definitions

In this determination and with reference to a numbered item in the table in the determination:

- (a) *closing date*, being the date of revocation of the determination of a firewood collection area, means the date specified in column 6 of the item;
- (b) *opening date*, being the date on which the determination of a firewood collection area comes into operation, means the date specified in column 5 of the item or, if no date is specified, the date on which this determination is published in the Government Gazette.

Determination

Each area of State forest shown hatched on a plan lodged in the Central Plan Office of the Department of Transport and Planning, the number of which is shown in column 1 of an item in the table in this determination, is a firewood collection area for the purposes of section 57U of the **Forests Act 1958**, effective from the opening date for that area until the closing date for that area (inclusive).

Table - Firewood collection areas

Item	Column 1	Column 2	Column 3	Column 4	Column 5	Column 6
No.	LEGL No.	DEECA region	DEECA district	Name of firewood collection area	Opening date	Closing date
1	LEGL./20-327	Hume	Goulburn	Tiger Hill West 01/03/2023 Firewood		30/06/2023
2	LEGL./17-485	Hume	Goulburn	Tiger Hill Firewood	01/03/2023	30/06/2023
3	LEGL./17-484	Hume	Goulburn	Spring Creek Road Firewood	01/03/2023	30/06/2023
4	LEGL./20-402	Hume	Goulburn	Fair Weather Track 2	01/03/2023	30/06/2023
5	LEGL./20-325	Hume	Goulburn	DSM Roadside Firewood	01/03/2023	30/06/2023
6	LEGL./17-466	Hume	Goulburn	Bakers Creek Roadside Firewood	01/03/2023	30/06/2023
7	LEGL./18-013	Hume	Goulburn	Doughty Road Firewood	01/03/2023	30/06/2023
8	LEGL./23-106	Hume	Goulburn	Toombullups Sams Creek Track	01/03/2023	30/06/2023
9	LEGL./17-473	Hume	Goulburn	Eildon Road Firewood	01/03/2023	30/06/2023
10	LEGL./17-481	Hume	Goulburn	Poletti Track Firewood	01/03/2023	30/06/2023
11	LEGL./20-423	Hume	Goulburn	Sappers Track	01/03/2023	30/06/2023
12	LEGL./17-482	Hume	Goulburn	Police Firewood	01/03/2023	30/06/2023
13	LEGL./20-403	Hume	Goulburn	Strathbogie South Ruoaks	01/03/2023	30/06/2023
14	LEGL./17-487	Hume	Goulburn	Wilkinsons Firewood	01/03/2023	30/06/2023
15	LEGL./20-421	Hume	Goulburn	Old Tolmie Roadside Firewood	01/03/2023	30/06/2023
16	LEGL./17-472	Hume	Goulburn	Duncans Firewood	01/03/2023	30/06/2023
17	LEGL./21-657	Hume	Goulburn	Harpers 1	01/03/2023	30/06/2023
18	LEGL./21-644	Hume	Goulburn	Frenchmans Gap Firewood	01/03/2023	30/06/2023
19	LEGL./20-422	Hume	Goulburn	Carters Roadside Firewood	01/03/2023	30/06/2023
20	LEGL./23-110	Hume	Goulburn	Warrenbayne Moonee Range West Planned Burn	01/03/2023	30/06/2023
21	LEGL./23-105	Hume	Goulburn	Lima East Mt Albert	01/03/2023	30/06/2023
22	LEGL./23-108	Hume	Goulburn	Mt Joy Firewood 01/03/2023 30/06/202		30/06/2023
23	LEGL./21-646	Hume	Murrindindi	15 Mile Road	01/03/2023	30/06/2023

24	LEGL./22-043	Hume	Murrindindi	Snobs	01/03/2023	30/06/2023
25	LEGL./22-043 LEGL./23-099	Hume	Murrindindi	Boggy Creek Road	01/03/2023	30/06/2023
26	LEGL./23-099 LEGL./22-044	Hume	Murrindindi	Royston	01/03/2023	30/06/2023
27	LEGL./22-044 LEGL./20-154	Hume	Murrindindi	Gum Creek	01/03/2023	30/06/2023
28	LEGL./20-134 LEGL./18-318	Hume	Murrindindi	Pheasant Way	01/03/2023	30/06/2023
29	LEGL./18-318 LEGL./22-035	Hume	Murrindindi		01/03/2023	30/06/2023
				Toolangi Roadside Collection		
30	LEGL./17-502	Hume	Murrindindi	The Triangle	01/03/2023	30/06/2023
31	LEGL./17-499	Hume	Murrindindi	Little Wonder Road	01/03/2023	30/06/2023
32	LEGL./20-151	Hume	Murrindindi	Black Range	01/03/2023	30/06/2023
33	LEGL./17-496	Hume	Murrindindi	Devastation Track	01/03/2023	30/06/2023
34	LEGL./21-645	Hume	Murrindindi	Eildon-Warburton Road	01/03/2023	30/06/2023
35	LEGL./20-407	Hume	Murrindindi	Blue Range Road	01/03/2023	30/06/2023
36	LEGL./18-327	Hume	Murrindindi	Mt Robertson Road FCA	01/03/2023	30/06/2023
37	LEGL./20-410	Hume	Murrindindi	Marysville Town Firebreak South	01/03/2023	30/06/2023
38	LEGL./21-651	Hume	Murrindindi	Martins Track	01/03/2023	30/06/2023
39	LEGL./21-650	Hume	Murrindindi	Left Tk FRB	01/03/2023	30/06/2023
40	LEGL./21-649	Hume	Murrindindi	Gravel Pit	01/03/2023	30/06/2023
41	LEGL./21-652	Hume	Murrindindi	Disappointment	01/03/2023	30/06/2023
42	LEGL./22-034	Hume	Murrindindi	Tallarook	01/03/2023	30/06/2023
43	LEGL./21-648	Hume	Murrindindi	Dom Dom	01/03/2023	30/06/2023
44	LEGL./22-045	Hume	Murrindindi	Carters	01/03/2023	30/06/2023
45	LEGL./22-031	Hume	Murrindindi	Andersons Mill Depot	01/03/2023	30/06/2023
46	LEGL./21-647	Hume	Murrindindi	Old Coach	01/03/2023	30/06/2023
47	LEGL./23-109	Hume	Murrindindi	Old Toolangi – Mount Slide Road Collection Area	01/03/2023	30/06/2023
48	LEGL./23-097	Hume	Murrindindi	Old Coach Road Log Stack	01/03/2023	30/06/2023
49	LEGL./23-096	Hume	Murrindindi	White Hill Track	01/03/2023	30/06/2023
50	LEGL./20-307	Hume	Ovens	Bungamero Carboor	01/03/2023	30/06/2023
51	LEGL./22-223	Hume	Ovens	Selwyn Firewood Collection Area	01/03/2023	30/06/2023
52	LEGL./22-204	Hume	Ovens	Maguir Road	01/03/2023	30/06/2023
53	LEGL./22-206	Hume	Ovens	Basin Creek Firewood Depot	01/03/2023	30/06/2023
54	LEGL./22-205	Hume	Ovens	9 Acre Firewood Depot	01/03/2023	30/06/2023

55	LEGL./20-316	Hume	Ovens	Long Corner Creek 01/03/2023 30/06/20 Road 30/06/20		30/06/2023
56	LEGL./20-398	Hume	Ovens	Black Range Track 02 01/03/2023		30/06/2023
57	LEGL./22-053	Hume	Ovens	Tawonga Gap Road North Block	01/03/2023	30/06/2023
58	LEGL./22-055	Hume	Ovens	Morses Creek 02	01/03/2023	30/06/2023
59	LEGL./20-397	Hume	Ovens	Tawonga Gap Road South Block 02	01/03/2023	30/06/2023
60	LEGL./22-040	Hume	Ovens	Hill Plantation	01/03/2023	30/06/2023
61	LEGL./20-310	Hume	Ovens	Moyhu Timber Reserve	01/03/2023	30/06/2023
62	LEGL./20-309	Hume	Ovens	Carboor Range Track	01/03/2023	30/06/2023
63	LEGL./22-037	Hume	Ovens	Dingle Block	01/03/2023	30/06/2023
64	LEGL./20-311	Hume	Ovens	Waters Lane	01/03/2023	30/06/2023
65	LEGL./20-317	Hume	Ovens	Kancoona Gap Track	01/03/2023	30/06/2023
66	LEGL./20-399	Hume	Ovens	Ben Valley Track 02	01/03/2023	30/06/2023
67	LEGL./23-107	Hume	Ovens	Escarpment Road North	01/03/2023	30/06/2023
68	LEGL./20-412	Hume	Ovens	Stony Top Track	01/03/2023	30/06/2023
69	LEGL./20-419	Hume	Ovens	Mount Jack Track 2	01/03/2023	30/06/2023
70	LEGL./20-416	Hume	Ovens	Mt Emu	01/03/2023	30/06/2023
71	LEGL./20-418	Hume	Ovens	Ortlipp Road	01/03/2023	30/06/2023
72	LEGL./23-100	Hume	Ovens	Gluepot Track	01/03/2023	30/06/2023
73	LEGL./22-039	Hume	Ovens	Flagstaff Block	01/03/2023	30/06/2023
74	LEGL./22-041	Hume	Ovens	Twist Creek Area	01/03/2023	30/06/2023
75	LEGL./22-036	Hume	Ovens	Demon Ridge	01/03/2023	30/06/2023
76	LEGL./22-054	Hume	Ovens	Pheasant Creek	01/03/2023	30/06/2023
77	LEGL./23-103	Hume	Ovens	Flagstaff Road	01/03/2023	30/06/2023
78	LEGL./23-102	Hume	Ovens	No. 1 Road	01/03/2023	30/06/2023
79	LEGL./23-104	Hume	Ovens	Shepherd's Track	01/03/2023	30/06/2023
80	LEGL./23-101	Hume	Ovens	Back Creek Road	01/03/2023	01/07/2023
81	LEGL./20-329	Hume	Upper Murray	Cravensville Roadside	01/03/2023	30/06/2023
82	LEGL./20-333	Hume	Upper Murray	Little Snowy Creek	01/03/2023	30/06/2023
83	LEGL./20-334	Hume	Upper Murray	Firebrace 2	01/03/2023	30/06/2023
84	LEGL./20-331	Hume	Upper Murray	Lockharts Gap Track – Roadside FCA	01/03/2023	30/06/2023

85	LEGL./20-330	Hume	Upper Murray	Bullhead Road FCA	01/03/2023	30/06/2023
86	LEGL./20-406	Hume	Upper Murray	Bullhead Gap Road DFCA	01/03/2023	30/06/2023
87	LEGL./20-332	Hume	Upper Murray	Red Stringy Firewood Depot	01/03/2023	30/06/2023
88	LEGL./20-328	Hume	Upper Murray	Bullhead Roadside	01/03/2023	30/06/2023
89	LEGL./22-048	Hume	Upper Murray	Remote Radio Firewood – Roadside FCA	01/03/2023	30/06/2023
90	LEGL./22-050	Hume	Upper Murray	Firebrace 03	01/03/2023	30/06/2023
91	LEGL./22-047	Hume	Upper Murray	Dorchap Range Track – Roadside FCA	01/03/2023	30/06/2023
92	LEGL./22-051	Hume	Upper Murray	Walwa Snake Gully	01/03/2023	30/06/2023
93	LEGL./22-049	Hume	Upper Murray	Emperor Track	01/03/2023	30/06/2023
94	LEGL./23-127	Hume	Upper Murray	Little Snowy Creek Storm Damage CA	01/03/2023	30/06/2023

Notes

- 1. Theinformation in columns 2, 3 and 4 of the table is for information only.
- 2. **DEECA** means Department of Energy, Environment and Climate Action.
- 3. The legal plan of any firewood collection area may be obtained from the Central Plan Office of the Department of Transport and Planning seehttps://www.landata.vic.gov.au, select Central Plan Office, and LEGL Plan. Maps of firewood collection areas that are open from time to time may be obtained fromwww.ffm.vic.gov.au/firewood.
- 4. There are no firewood collection areas open outside the firewood collection seasons as defined in the **Forests Act 1958**.

Dated 17 February 2023

JARROD HAYSE

Assistant Deputy Chief Fire Officer, Hume Region Department of Energy, Environment and Climate Action as delegate of the Secretary to the Department of Energy, Environment and Climate Action

Geographic Place Names Act 1998

NOTICE OF REGISTRATION OF GEOGRAPHIC NAMES

The Registrar of Geographic Names hereby gives notice of the registration of the undermentioned place names.

Feature Naming:

Change Request Number	Feature Name	Authority and Location
_	Monash University Peninsula	Monash University
	Campus	Located at 47–49 Moorooduc Highway, Frankston.
		For further details see map at: www.land.vic.gov.au/place-naming
153211	Boronggook Drysdale Library	Greater Geelong City Council
		Located at 10 Wyndham Street, Drysdale
		For further details see map at: www.land.vic.gov.au/place-naming

Road Naming:

Change Request Number	Road Name	Locality	Authority and Location
154437	Halcyon Walk	Brighton East	Bayside City Council Private road located off Centre Road.
153845	Blessing Close	Endeavour Hills	Casey City Council The road is located south off James Cook Drive.

Geographic Names Victoria Land Use Victoria 2 Lonsdale Street Melbourne 3000

> CRAIG L. SANDY Registrar of Geographic Names

Health Complaints Act 2016 INTERIM PROHIBITION ORDER

Section 90

This Interim Prohibition Order is made pursuant to section 90 of the **Health Complaints Act 2016**.

The Health Complaints Commissioner (Commissioner) has made this Interim Prohibition Order because the Commissioner reasonably believes that the general health service provider named below has contravened a code of conduct applying to the general health service being provided and is satisfied that it is necessary to make this order to avoid a serious risk to the health, safety or welfare of the public.

Name of the general health service provider on whom the Interim Prohibition Order is imposed:	Mr Peyman Abad (ABN: 98 959 812 039), also known as Abolmohammadi Peiman, operating in Melbourne in the State of Victoria.
Date of this Interim Prohibition Order:	22 February 2023
Date on which this Interim Prohibition Order expires:	An Interim Prohibition Order can remain in force for up to 12 weeks. This Interim Prohibition Order will remain in force until 17 May 2023 while an investigation is conducted unless it is revoked before that date.
Effect of this Interim Prohibition Order:	The general health service provider named above must not, directly or indirectly: a. advertise or cause to be advertised, b. offer or cause to be offered, c. provide or cause to be provided, or d. establish, direct or otherwise operate any business that either advertises, offers or provides (or causes to be advertised, offered or provided) any general health service, paid or otherwise, in a clinical or non-clinical capacity.

In this Interim Prohibition Order 'general health service' and 'general health service provider' have the same meaning as in section 3 of the **Health Complaints Act 2016**.

This Interim Prohibition Order takes effect on the service of the order on the general health service provider to whom it applies.

This Order will be published in the Victoria Government Gazette and on the internet site of the Health Complaints Commissioner, www.hcc.vic.gov.au

ADJUNCT PROFESSOR BERNICE REDLEY Health Complaints Commissioner

Marine Safety Act 2010

Section 208(2)

NOTICE OF BOATING ACTIVITY EXCLUSION ZONE

Gannawarra Shire Council as the declared waterway manager for Lake Charm hereby gives notice under section 208(2) of the **Marine Safety Act 2010** that all persons and vessels not registered to take part in the Ski Racing Victoria Point Score Series 2022–2023 are prohibited from entering and remaining in the following waters.

Waters of Lake Charm – Entire Lake

The exclusion zone will be in effect for the dates, times and events listed in Table 1 below.

Table 1 – Ski Racing Victoria 2022–2023 events

Event	Day	Date	Times
Point Score 5	Saturday-Sunday	25–26 February 2023	6.00 am to 6.00 pm
Back-up date	Saturday-Sunday	22–23 April 2023	6.00 am to 6.00 pm

Dated 20 February 2023

By Order of Gannawarra Shire Council WADE WILLIAMS Acting Director Infrastructure and Development

Marine Safety Act 2010

Section 208(2)

NOTICE OF BOATING ACTIVITY EXCLUSION ZONE

Parks Victoria as the declared waterway manager for Yarra River upstream of port waters of the Port of Melbourne hereby gives notice under section 208(2) of the **Marine Safety Act 2010** that all persons and vessels not registered to take part in Rowing Victoria's 2023 Australian Henley Regatta are prohibited from entering and remaining in the following waters.

Waters of the Yarra River – a straight line across the river from the upstream end of Federation Wharf to Rowing Pavilion No. 5 Boathouse Drive, and extending upstream to Cremorne Railway Bridge.

The exclusion zone will be in effect from 7.30 am to 5.00 pm on Saturday 25 February 2023. Dated 10 January 2023

BY ORDER OF PARKS VICTORIA



Marine Safety Act 2010

Section 208(2)

NOTICE OF BOATING ACTIVITY EXCLUSION ZONE

Strathbogie Shire Council as the declared waterway manager for Goulburn River from Hughes Creek to Goulburn Weir including Lake Nagambie hereby gives notice under section 208(2) of the **Marine Safety Act 2010** that all persons and vessels not registered to take part in the Nagambie on Water Festival, which includes the Stars Down Under Ski Show and Stunt Team display, are prohibited from entering and remaining in the following waters.

Waters of Lake Nagambie: within 'The Bowl'; between an imaginary line from Buckley Park to the extension of Young Street.

The exclusion zone will be in effect from 8.00 am to 7.00 pm on Saturday 25 February 2023.

STRATHBOGIE SHIRE COUNCIL

Road Safety Act 1986

DECLARATION UNDER SECTION 68(4) OF THE **ROAD SAFETY ACT 1986**THAT CERTAIN PROVISIONS OF THE **ROAD SAFETY ACT 1986** AND
REGULATIONS DO NOT APPLY WITH RESPECT TO EVENTS CONDUCTED BY
CASTERTON AND DISTRICT DRAG RACING CLUB INC.

1 Purpose

This notice is to make a declaration under section 68(4) of the **Road Safety Act 1986** that sections 68(1) and 68(2) of the **Road Safety Act 1986** and the Regulations, including the Road Safety Road Rules 2017, do not apply to motoring events which are sanctioned, or organised and conducted by the motoring organisation Casterton and District Drag Racing Club Inc., other than the provisions specified in Table 1.

2 Authorising provision

Section 68(4) of the **Road Safety Act 1986** provides that the Minister for Roads may, on the application of a motoring organisation and by notice published in the Government Gazette, declare that sections 68(1) and 68(2) of the **Road Safety Act 1986** and of any regulations (except as specified in the notice) do not apply with respect to any function or event that is sanctioned, or organised and conducted, by that motoring organisation.

Section 68(1) provides that it is an offence for a person to drive or be in charge of a motor vehicle which is being used in a race or speed trial on a highway. Section 68(2) makes it an offence for a person, alone or with any other person, to organise or manage a race or speed trial or to carry out or cause to be carried out any preparations for the conduct of a race or speed trial that is held or to be held on a highway.

3 Commencement

This notice takes effect at 7.00 am on 4 March 2023.

4 Expiry

This notice expires at 11.59 pm on 31 December 2027.

5 Declaration

In accordance with section 68(4) of the **Road Safety Act 1986** I, Paul Northey, as delegate for the Minister for Roads and on the application of Casterton and District Drag Racing Club Inc., declare that sections 68(1) and 68(2) of the **Road Safety Act 1986** and the Regulations and Road Safety Road Rules 2017 (other than the provisions specified in Table 1) do not apply with respect to motoring events which are sanctioned, or organised and conducted by the motoring organisation Casterton and District Drag Racing Club Inc., provided that the event is conducted in full compliance with any permit issued by the Department of Transport and Planning. This notice ceases to have any effect from the date on which the motoring organisation ceases operating as a motoring organisation.

Dated 30 January 2023

PAUL NORTHEY Chief Regional Transport Department of Transport and Planning Delegate of the Minister for Roads

Table 1
Provisions of the Road Safety Act 1986 that apply to participants in relevant events
Road Safety Road Rules 2017

Part 1	Introductory
Part 2	Interpretative provisions
Rule 78	Keeping clear of police vehicles, emergency vehicles, enforcement vehicles and escort vehicles
Rule 79	Giving way to police vehicles, emergency vehicles, enforcement vehicles and escort vehicles
Rule 300	Driver must not use a hand-held mobile
Rule 304	Obeying a direction by a police officer or authorised officer
Part 19	Exemptions
Part 20	Meaning and application of traffic control devices and traffic-related items
Part 21	General interpretative provisions
Schedules 1–4	Abbreviations, symbols and signs
Dictionary	Meaning of terms

Road Safety (Vehicles) Regulations 2009

ALL

Road Safety (Drivers) Regulations 2019

ALL

Road Safety (Traffic Management) Regulations 2019

ALL

Road Safety (General) Regulations 2019

ALL

Subordinate Legislation Act 1994

NOTICE OF PREPARATION OF REGULATORY IMPACT STATEMENT

Proposed Drugs, Poisons and Controlled Substances Amendment Regulations 2023

Notice is given in accordance with section 11 of the **Subordinate Legislation Act 1994** that a Regulatory Impact Statement (RIS) has been prepared in relation to the proposed Drugs, Poisons and Controlled Substances Amendment Regulations 2023 (the proposed Regulations).

The proposed Regulations, to be made under the **Drugs**, **Poisons and Controlled Substances Act 1981** (the Act), prescribe certain matters needed to implement parts of the Act concerning the regulation of the monitored poisons database (SafeScript).

The objectives of the proposed Regulations are to add three new medicines to be monitored in the monitored poisons database (SafeScript) – pregabalin, gabapentin and tramadol and to be monitored supply poisons. The effect of this is that registered medical practitioners, nurse practitioners and pharmacists will be required to check the monitored poisons database (SafeScript) prior to prescribing or supplying pregabalin, gabapentin and tramadol.

The reason for the proposed Regulations is that there is substantial evidence of harms caused by pregabalin, gabapentin and tramadol to warrant their inclusion in the monitored poisons database (SafeScript).

The RIS presents the cost to prescribers and pharmacists implementing the proposed Regulations and the expected health, social and financial benefits. The results of the RIS show that the preferred option is to include pregabalin, gabapentin and tramadol in the monitored poisons database as opposed to not making any additions or only including pregabalin and gabapentin. This preferred option has the greatest benefit to cost ratio and net present value.

Copies of the RIS and the proposed Regulations may be obtained from the Department of Health website at https://www.health.vic.gov.au/public-health/medicines-and-poisons-regulation or by emailing Medicines and Poisons Regulation at dpcs@health.vic.gov.au

Public comments and submissions are invited on the RIS and the proposed Regulations. All comments and submissions must be in writing and should be marked 'DPCS Amendment Regulations 2023 response'.

Comments and submissions must be received no later than 5.00 pm on Friday 31 March 2023 and should be made via email to dpcs@health.vic.gov.au

All comments and submissions will be treated as public documents, unless the person making the comment or submission requests that it not be publicly available.

HON. MARY-ANNE THOMAS MP
Minister for Health
Minister for Health Infrastructure
Minister for Medical Research

Water Act 1989

DECLARATION OF SERVICED PROPERTIES

For the purposes of section 144 of the **Water Act 1989** Goulburn Valley Region Water Corporation (trading as Goulburn Valley Water), declares it has made provision for water and/or sewerage services to the following lots commencing 31 March 2023:

Potable Water and Sewerage

Lots 1–2, PS900120X; 1–5 Benalla Road, Shepparton

Lots 1-28, PS807310M; 65 Channel Road, Shepparton

Lots 87–97, 116–117, PS847589K; Maple Tree Boulevard, Mansfield

Lots 1-26, 54-69, PS827549L; 110-120 Kilmore-Lancefield Road, Kilmore

Lots 20-30, PS847785K; 13 Parker Court, Seymour

Lots 1–2, PS908669A; 8 Banool Avenue, Kilmore

Lots 1–27, 35; PS837246Y/S1; 92–98 White Street, Kilmore

Potable Water only

Lots 1–2, PS907630K; 555 Murton Road, Tatura

Lots 1–2, PS911586L; 48 and 62 Ryans Road, Nathalia

For more information, telephone Goulburn Valley Water on 1800 45 45 00.



Water Act 1989

NOTICE OF DECLARATION OF SERVICED PROPERTIES DECLARATION NO. 848

Central Highlands Water declares the properties as described below to be serviced properties for the purpose of the **Water Act 1989** on and from Thursday 20 April 2023.

Property	Towns	Type
PS846168R Lot 16-31 and 46-64 incl.	Alfredton	water/sewer
PS909351D Lot 1 and 2	Ballan	water/sewer
PS848316S Lot 1 and 2	Cardigan	water
PS911422T Lot 8 and 9	Creswick	water/sewer
SP24313R Lot 6	Delacombe	sewer
PS841011E Lot 1 and 2	Gordon	water/sewer
PS909355U Lot 1 and 2	Lake Wendouree	water/sewer
C/A 2 Sec 12	Lexton	water
PS848309P Lot 2020–2060 incl.	Lucas	water/sewer
TP639285E Lot 1	Mount Egerton	water
PC378970S	Mount Pleasant	sewer
PS905136E Lot 1 and 2	Warrenheip	water
PS807405A/S3 Lot 1-3 incl.	Winter Valley	water/sewer

For more information contact Central Highlands Water on 1800 061 514.

Water Act 1989

YARRA VALLEY WATER - DECLARATION OF SERVICED PROPERTIES

Pursuant to section 144 of the Water Act 1989, Yarra Valley Water declares the following land to be serviced property for the listed services from 23 February 2023.

Development Address/Estate Name	Stage/s	Plan of Subdivision number	Suburb	Drinking Water	Recycled Water	Sewerage Services
Eden Gardens	2A	PS845637M	Wollert	Y	Y	Y
The Base Estate	2L	PS831736N	Craigieburn	Y	N	Y
Cooper Place	3	PS844249C	Doreen	Y	N	Y
Arramont Estate	12	PS835188W	Wollert	Y	Y	Y
Donnybrae Estate	13	PS819184W	Donnybrook	Y	Y	Y

WILDLIFE REGULATIONS 2013

Notice of Approved Wildlife Events

I, Georgia de Salis, Acting Manager Permissions Delivery as delegate of the Secretary to the Department of Energy, Environment and Climate Action (DEECA), give notice under regulation 39A of the Wildlife Regulations 2013 of my approval for the following wildlife events, at which the holder of a category of wildlife licence specified may display, buy, sell, acquire, receive, keep, or possess wildlife in accordance with that licence, subject to the following conditions:

Date	11 March 2023
Event	2023 Reptile and Amphibian Expo
Place	Melbourne Showgrounds (Victoria Pavilion), Epson Road, Ascot Vale, Victoria 3032
Organiser	Kevin Welsh
Category of Wildlife Licence	Wildlife Basic Licence Wildlife Advanced Licence
	Wildlife Dealer Licence
	Wildlife Demonstrator Licence
	Wildlife Displayer Licence
Conditions	1. Eligible wildlife licence holders must meet and comply with the rules stipulated by the Victorian Herpetological Society (VHS) which are published at www.vhs.vic.gov.au
	2. This approval is only valid when the event organiser maintains current and appropriate public liability insurance for not less than \$10 million for the specified events. Proof of this insurance must be provided upon request by any authorised officer of the Department of Energy, Environment and Climate Action (DEECA).
	3. The direction of any authorised officer of DEECA in relation to this approval, must be followed.
	4. No elapid snakes are permitted at this event, other than those held by the holder of a Wildlife Demonstrator Licence or Wildlife Displayer Licence engaged by the VHS to conduct wildlife education activities at this event.

WILDLIFE REGULATIONS 2013

Notice of Approved Wildlife Events

I, Georgia de Salis, Manager Permissions Delivery as delegate of the Secretary to the Department of Energy, Environment and Climate Action (DEECA), give notice under regulation 39A of the Wildlife Regulations 2013 of my approval for the following wildlife events, at which the holder of a category of wildlife licence specified may display, buy, sell, acquire, receive, keep, or possess wildlife in accordance with that licence, subject to the following conditions:

Date	2 April 2023		
Event	Geelong Bird Expo		
Place	Geelong Showgrounds, 79 Breakwater Road, Breakwater, Victoria 3220		
Organiser	Mark Reynolds		
Category of Wildlife Licence	Wildlife Basic Licence Wildlife Advanced Licence Wildlife Dealer Licence Wildlife Demonstrator Licence Wildlife Displayer Licence		
Conditions	1. Eligible wildlife licence holders must meet and comply with the rules stipulated by the organiser.		
	2. This approval is only valid when the event organiser maintains current and appropriate public liability insurance for not less than \$10 million for the specified events. Proof of this insurance must be provided upon request by any authorised officer of the Department of Energy, Environment and Climate Action.		
	3. The direction of any authorised officer of the Department of Energy, Environment and Climate Action, in relation to this approval, must be followed.		

Date	6 May 2023	
Event	Wimmera Bird Club	
Place	SES Hall, 33 Sloane Street, Stawell, Victoria 3380	
Organiser	Mark Reynolds	
Category of Wildlife Licence	Wildlife Basic Licence Wildlife Advanced Licence Wildlife Dealer Licence Wildlife Demonstrator Licence Wildlife Displayer Licence	
Conditions	 Eligible wildlife licence holders must meet and comply with the rules stipulated by the organiser. This approval is only valid when the event organiser maintains current and appropriate public liability insurance for not less than \$10 million for the specified events. Proof of this insurance must be provided upon request by any authorised officer of the Department of Energy, Environment and Climate Action. The direction of any authorised officer of the Department of Energy, Environment and Climate Action, in relation to this approval, must be followed. 	

Date	21 May 2023	
Event	Goulburn Valley Bird Expo	
Place	Shepparton Showgrounds, Corner High and Archer Street, Shepparton, Victoria 3630	
Organiser	Mark Reynolds	
Category of Wildlife Licence	Wildlife Basic Licence Wildlife Advanced Licence Wildlife Dealer Licence Wildlife Demonstrator Licence Wildlife Displayer Licence	
Conditions	 Eligible wildlife licence holders must meet and comply with the rules stipulated by the organiser. This approval is only valid when the event organiser maintains current and appropriate public liability insurance for not less than \$10 million for the specified events. Proof of this insurance must be provided upon request by any authorised officer of the Department of Energy, Environment and Climate Action. The direction of any authorised officer of the Department of Energy, Environment and Climate Action, in relation to this approval, must be followed. 	

	T. C.		
Date	28 May 2023		
Event	Gippsland Bird Expo		
Place	Bellbird Park Indoor Centre, 271 Settlement Road, Drouin, Victoria 3818		
Organiser	Mark Reynolds		
Category of Wildlife Licence	Wildlife Basic Licence Wildlife Advanced Licence Wildlife Dealer Licence Wildlife Demonstrator Licence Wildlife Displayer Licence		
Conditions	1. Eligible wildlife licence holders must meet and comply with the rules stipulated by the organiser.		
	2. This approval is only valid when the event organiser maintains current and appropriate public liability insurance for not less than \$10 million for the specified events. Proof of this insurance must be provided upon request by any authorised officer of the Department of Energy, Environment and Climate Action.		
	3. The direction of any authorised officer of the Department of Energy, Environment and Climate Action, in relation to this approval, must be followed.		

Date	4 June 2023	
Event	Western District Bird Expo	
Place	Exhibition Hall, Hamilton Showgrounds, Horner Street, Hamilton, Victoria 3300	
Organiser	Mark Reynolds	
Category of Wildlife Licence	Wildlife Basic Licence Wildlife Advanced Licence Wildlife Dealer Licence Wildlife Demonstrator Licence Wildlife Displayer Licence	
Conditions	 Eligible wildlife licence holders must meet and comply with the rules stipulated by the organiser. This approval is only valid when the event organiser maintains current and appropriate public liability insurance for not less than \$10 million for the specified events. Proof of this insurance must be provided upon request by any authorised officer of the Department of Energy, Environment and Climate Action. The direction of any authorised officer of the Department of Energy, Environment and Climate Action, in relation to this approval, must be followed. 	

Date	18 June 2023		
Event	Melbourne Bird Expo		
Place	Templestowe College, 'S' Wing, 7 Cypress Avenue, Lower Templestowe, Victoria 3107		
Organiser	Mark Reynolds		
Category of Wildlife Licence	Wildlife Basic Licence Wildlife Advanced Licence Wildlife Dealer Licence Wildlife Demonstrator Licence Wildlife Displayer Licence		
Conditions	 Eligible wildlife licence holders must meet and comply with the rules stipulated by the organiser. This approval is only valid when the event organiser maintains current and appropriate public liability insurance for not less than \$10 million for the specified events. Proof of this insurance must be provided upon request by any authorised officer of the Department of Energy, Environment and Climate Action. The direction of any authorised officer of the Department of Energy, Environment and Climate Action, in relation to this approval, must be followed. 		

Date	8 July 2023		
Event	Centre West Bird Expo		
Place	Cobden Civic Hall, Victoria Street, Cobden, Victoria 3266		
Organiser	Mark Reynolds		
Category of Wildlife Licence	Wildlife Basic Licence Wildlife Advanced Licence Wildlife Dealer Licence Wildlife Demonstrator Licence Wildlife Displayer Licence		
Conditions	 Eligible wildlife licence holders must meet and comply with the rules stipulated by the organiser. This approval is only valid when the event organiser maintains current and appropriate public liability insurance for not less than \$10 million for the specified events. Proof of this insurance must be provided upon request by any authorised officer of the Department of Energy, Environment and Climate Action. The direction of any authorised officer of the Department of Energy, Environment and Climate Action, in relation to this approval, must be followed. 		

Date	5 August 2023		
	5 August 2023		
Event	Ballarat Bird Expo		
Place	Ballarat Showgrounds, Corner Creswick Road and Howitt Street, Wendouree, Victoria 3355		
Organiser	Mark Reynolds		
Category of Wildlife Licence	Wildlife Basic Licence Wildlife Advanced Licence Wildlife Dealer Licence Wildlife Demonstrator Licence Wildlife Displayer Licence		
Conditions	 Eligible wildlife licence holders must meet and comply with the rules stipulated by the organiser. This approval is only valid when the event organiser maintains current and appropriate public liability insurance for not less than \$10 million for the specified events. Proof of this insurance must be provided upon request by any authorised officer of the Department of Energy, Environment and Climate Action. The direction of any authorised officer of the Department of Energy, Environment and Climate Action, in relation to this approval, must be followed. 		

Date	20 August 2023	
Event	Bendigo Bird Expo	
Place	Exhibition Centre, Bendigo Showgrounds, Swan Street, Bendigo, Victoria 3550	
Organiser	Mark Reynolds	
Category of Wildlife Licence	Wildlife Basic Licence Wildlife Advanced Licence Wildlife Dealer Licence Wildlife Demonstrator Licence Wildlife Displayer Licence	
Conditions	 Eligible wildlife licence holders must meet and comply with the rules stipulated by the organiser. This approval is only valid when the event organiser maintains current and appropriate public liability insurance for not less than \$10 million for the specified events. Proof of this insurance must be provided upon request by any authorised officer of the Department of Energy, Environment and Climate Action. The direction of any authorised officer of the Department of Energy, Environment and Climate Action, in relation to this approval, must be followed. 	

ORDERS IN COUNCIL

Land Act 1958

APPROVAL BY THE GOVERNOR IN COUNCIL TO THE SALE OF CROWN LAND BY PRIVATE TREATY

Order in Council

The Governor in Council under sections 99A(1)(a) and 99A(2) of the **Land Act 1958** approves the sale by private treaty of Crown Allotment 2213, Parish of Sandhurst and Crown Allotment 2214, Parish of Sandhurst and located at 20 Townsend Street, Flora Hill (Bendigo), to YWCA Housing at a price not less than the Valuer-General Victoria's valuation.

This Order comes into effect on the date it is published in the Victoria Government Gazette.

Dated: 21 February 2023 Responsible Minister: THE HON. DANNY PEARSON MP Assistant Treasurer

ANGELA SMITH Clerk of the Executive Council

This page was left blank intentionally

This page was left blank intentionally

This page was left blank intentionally

SUBORDINATE LEGISLATION ACT 1994 NOTICE THAT STATUTORY RULES ARE OBTAINABLE

Notice is hereby given under section 17(3) of the Subordinate Legislation Act 1994 that the following Statutory Rules were first obtainable from TIMG Bookshop, Level 10, 575 Bourke Street, Melbourne 3000, on the date specified:

10. Statutory Rule: Residential

Tenancies

(Rooming House Standards) Regulations 2023 Victoria Government Gazette

Authorising Act: Residential

Tenancies Act 1997

Date first obtainable: 21 February 2023

Code B

11. Statutory Rule: Water Industry

(Waterways Land)

Regulations 2023

Authorising Act: Water Industry

Act 1994

Date first obtainable: 21 February 2023

Code A

PRICING FOR SPECIAL GAZETTE, PERIODICAL GAZETTE AND VICTORIAN LEGISLATION

Retail price varies according to the number of pages in each Victoria Government Special Gazette, Victoria Government Periodical Gazette and Victorian legislation. The table below sets out the prices that apply. Prices apply from 1 September 2022.

Price Code	No. of Pages (Including cover and blank pages)	Price*
A	1–16	\$4.31
В	17–32	\$6.46
С	33–48	\$8.83
D	49–96	\$14.87
Е	97–144	\$19.12
F	145–192	\$22.70
G	193–240	\$26.16
Н	241–288	\$27.78
I	289–352	\$31.06
J	353–416	\$36.18
K	417–480	\$40.93
L	481–544	\$47.72
M	545–608	\$54.56
N	609–672	\$60.33
О	673–736	\$68.20
P	737–800	\$75.15
#Q	821–886	\$80.92
#R	887–950	\$86.32
#S	951–1016	\$92.20
#T	1017–1080	\$97.81
#U	1081–1146	\$103.79
#V	1147–1210	\$108.84
#W	1211–1276	\$114.49
#X	1277–1340	\$120.70
#Y	1341–1406	\$126.13

Price	No. of Pages (Including cover	D: *
Code	and blank pages)	Price*
#Z	1407–1470	\$132.08
#ZA	1471–1536	\$138.35
#ZB	1537–1610	\$142.92
#ZC	1611–1666	\$148.81
#ZD	1667–1730	\$154.57
#ZE	1731–1796	\$160.75
#ZF	1797–1860	\$166.63
#ZG	1861–1926	\$171.25
#ZH	1927–1990	\$177.87
#ZI	1991–2056	\$183.03

^{*} All prices include GST # Printed as two volumes

IVe

The Victoria Government Gazette is published by IVE Group Limited with the authority of the Government Printer for the State of Victoria

© State of Victoria 2023

This publication is copyright. No part may be reproduced by any process except in accordance with the provisions of the Copyright Act.

Address all enquiries to the Government Printer for the State of Victoria Level 2, 1 Macarthur Street Melbourne 3002 Victoria Australia

How To Order			
	Retail & Mail Sales	Victoria Government Gazette Ground Floor, Building 8, 658 Church Street, Richmond 3121	
	Telephone	(03) 8523 4601	
	email	gazette@ivegroup.com.au	